City of Columbia FY 2015 CIP Planning Document October 1, 2014





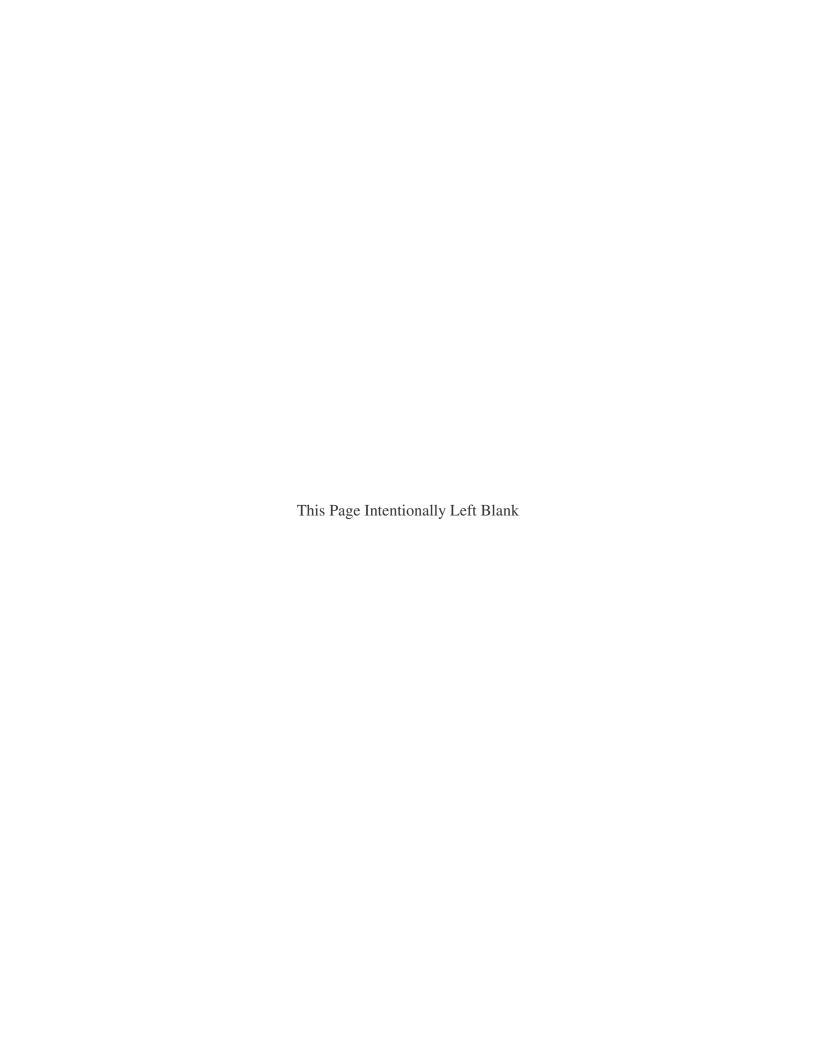


Table of Contents

																					rage #
Overall Summaries																					
1-2 Year Capital Projects																					A-1
3 - 5 Year Capital Projects	3																				A-8
6 - 10 Year Capital Project																					A-15
Streets and Sidewalks																					
Current Project Map .																					B-2
Overall Project Map .	•	•	•	•	•	•	•	•	•	•	•	•	•	•	•	•	•	•	•	•	B-3
Summary By Timeframe	•	•	•	•	•	•	•	•	•	•	•	•	•	•	•	•	•	•	•	•	B-4
Detail Project Pages .	•	•	•	•	•	•	•	•	•	•	•	•	•	•	•	•	•	•	•	•	B-7
10+ Year Project List	•	•	•	•	•	•	•	•	•	•	•	•	•	•	•	•	•	•	•	•	B-67
-	•	•	•	•	•	•	•	•	•	•	•	•	•	•	•	•	•	•	•	•	D-07
Parks and Recreation																					
Current Project Map .																					C-2
Overall Project Map				٠										٠	٠					٠	C-3
Summary By Timeframe																					C-4
Detail Project Pages .																					C-8
10+ Year Project List																					C-119
Public Safety																					
Current Project Map .																					D-2
Overall Project Map		-	•	•	•	•	•	•	•	•	•	-	•	•	•	-	•	·	•	-	D-3
Summary By Timeframe				•	•	•	•	•	•	•	•	•	•	•	•	•	•	•	•	•	D-4
Detail Project Pages .	•	•	•	•	•	•	•	•	•	•	•	•	•	•	•	•	•	•	•	•	D-6
10+ Year Project List	•	•	•	•	•	•	•	•	•	•	•	•	•	•	•	•	•	•	•	•	D-28
Other General Governmen	+	•	•	•		•	•		•		•	•		•	•		•		•	•	D 20
Current Project Map .	11																				E-2
Overall Project Map	•	•	•	•	•	•	•	•	•	•	•	•	•	•	•	•	•	•	•	•	E-3
				•	•	•	•	•	•	•	•	•	•	•	•	•	•	•	•	•	E-3 E-4
Summary By Timeframe	•	٠	٠	٠	٠	٠	٠	٠	٠	٠	٠	٠	٠	٠	٠	٠	٠	٠	٠	•	E-4 E-5
Detail Project Pages .	•	٠	٠	٠	•	•	•	•	٠	•	٠	٠	•	٠	•	•	٠	•	٠	٠	
10+ Year Project List		•	•	•	٠	٠	•	٠	•	•	•	•	•	•	•	•	•	٠	•	•	N/A
Electric																					
Current Project Map .																					F-2
Overall Project Map																					F-3
Summary By Timeframe																					F-4
Detail Project Pages .																					F-6
10+ Year Project List																					N/A
Water																					
Current Project Map .																					G-2
Overall Project Map		•	•	•	•	·		•	•	•	•	•	•	•		•	•	·	•	•	G-3
Summary By Timeframe				•	•	•	•	•	•	•	•	•	•	•	•	•	•	•	•	•	G-4
Detail Project Pages .	•	•	•	•	•	•	•	•	•	•	•	•	•	•	•	•	•	•	•	•	G-6
10+ Year Project List	•	•	•	•	•	•	•	•	•	•	•	•	•	•	•	•	•	•	•	•	N/A
		•	•	•	•	•	•	•	•	•	•	•	•	•	•	•	•	•	•	•	IN/A
Railroad																					
Current Project Map .	•																				H-2
Overall Project Map																					H-3
Summary By Timeframe																					H-4
Detail Project Pages .																					H-5
10+ Year Project List																					N/A

Table of Contents

																					rage #
Sewer																					
Current Project Map .																					I-2
Overall Project Map																					I-3
Summary By Timeframe																					I-4
Detail Project Pages .																					I-6
10+ Year Project List																					I-55
Storm Water																					
Current Project Map .																					J-2
Overall Project Map																					J-3
Summary By Timeframe																					J-4
Detail Project Pages .																					J-6
10+ Year Project List																					J-58
Solid Waste																					
Current Project Map .																					K-2
Overall Project Map																					K-3
Summary By Timeframe																					K-4
Detail Project Pages .																					K-5
10+ Year Project List																					N/A
Parking																					
Current Project Map .																					L-2
Overall Project Map																					L-3
Summary By Timeframe																					L-4
Detail Project Pages .																					L-5
10+ Year Project List																					N/A
Transit																					
Current Project Map .																					N/A
Overall Project Map																					N/A
Summary By Timeframe																					M-2
Detail Project Pages .																					M-3
10+ Year Project List																					N/A
Airport	-		-	-	-	-	-	-	-	-	-		-	-	-	-		-		-	
Current Project Map .																					N-2
Overall Project Map	•	•	•	•	•	•	•	•	•	•	•	•	•	•	•	•	•	•	•	•	N-3
Summary By Timeframe				•	•	•	·	•	•			•	•			-	•	•	•		N-4
Detail Project Pages .	•	•	•	•	•	•	•	•	•	•	•					•		•	•	•	N-5
10+ Year Project List																					N-21

Capital Improvement Program - Overview - City of Columbia, Missouri FY 2015

What is a Capital Improvement Program?

The City of Columbia's Capital Improvement Program (CIP) is a multi-year plan for capital investments in the City's infrastructure, facilities, and equipment. It is designed to address the challenges of supporting future infrastructure needs, while also addressing the City's current facility requirements. It includes items such as roads, bridges, sidewalks, public utilities, drainage projects, recreational facilities, building, and equipment. A CIP is important because it connects city development, comprehensive plans and financial plans. Projects within the CIP are intended to reflect the community's values and goals, and also the overall policy goals of the City Council, including existing city-wide long range plans.

Columbia's City Charter provides policy for the Manager to follow in developing a CIP:

"The City Manager shall also secure an estimate of all capital projects pending and those which it is recommended should be undertaken (a) within the budget year, and (b) within the next five (5) succeeding years. In preparing the budget, the city manager shall review and may revise the estimates, as the manager may deem necessary."

Article 5. Section 35.

The City of Columbia's master plans are the basis for the CIP. Columbia has several master plans designed to reflect the long-term needs and goals of each department. These plans are formulated to establish long term development plans that reflect Council policies. These long term plans are periodically revised and updated to reflect the City's changing needs. The CIP is meant to contain projects that fulfill these long-term needs and goals.

City of Columbia Master Plans

- Community Development Department Master Plans
 - o Sidewalks
 - Bicycles
 - Columbia Imagined: The Plan for How We Live and Grown
 - o 2040 Long Range Transportation Plan
 - Metro Greenbelt/Trails
 - o CATSO Major Roadway Plan and Transportation Improvement Plan
- Fire Master Plan
- Airport Master Plan
- Parks and Recreation Master Plan
- Transit: Long Range Plan, Para-Transit, CBD
- Sewer Master Plan
- Water and Light
 - o Electrical distribution
 - Water distribution
 - Water system
- OLT (Railroad)
- Downtown Columbia Charrette Report (2010)

The CIP manual is intended as a communication device, giving the public an opportunity to view the City's proposed plans for capital investment as well as providing the necessary link for offering feedback to the City Council and the City staff.

How is the CIP manual organized?

The CIP offers detailed information on the cost and timing of planned projects to be undertaken by the City and is organized into two major sections described below:

<u>General Government Capital Projects</u>: These are projects such as sidewalks, streets, parks, public safety and general government facilities.

<u>Enterprise</u> <u>Capital</u> <u>Projects:</u> These are projects funded primarily through revenues generated by enterprise funds such as electric, water, railroad, sewer, storm water, transit, and airport.

Each section contains a summary page displaying information for every project by timeframe - current, 1-2 years, 3-5 years, 6-10 years and 10+ years. This summary page also shows estimated project cost, funding in place, additional funding needed, and anticipated design and construction dates. Following the summary page is a detail page for each project. This provides additional, more specific information, including a location map when appropriate.

How is the CIP developed?

The CIP begins as a planning document, which gives the City an opportunity to prioritize and coordinate existing and future capital project needs. It is prepared under the direction of the City Manager with the assistance of the Planning and Finance Departments. The City staff review of capital projects has proven to be almost a year-round process, with all city departments continually reexamining and prioritizing their capital needs. However, the capital financing process is most involved from January through May each year. During this period City staff is responsible for compiling project needs, reviewing cost estimates, identifying financing options and planning a program schedule. Meetings are scheduled with each department to review, add, modify and prioritize all project requests. The CIP is first reviewed by the Planning and Zoning Commission to focus on identifying projects and capital needs that were not represented, followed by City Council review to propose any changes in project priorities. Following approval from the Council, it then becomes a financial document so the City can determine capital projects that are within its current and future fiscal capacity. A summary of the CIP process is provided below.

Schedule	Task
January	Projects are discussed within departments
February	Project priorities are discussed between departments and City administration
March	Final project requests are submitted by departments
March/April	Requests are compiled into a CIP document. Preliminary CIP is compiled and is reviewed by City Manager. CIP is also reviewed by the Planning & Zoning Commission.
May/June	Council reviews and approves the CIP and the CIP document is made in final draft form. CIP then becomes a basis for what to include in budget.

July	Public hearing is held on the CIP. A five year CIP, with funding needs, is presented to Council with budget document and the public is given the opportunity to comment.
August	Budget hearings are held. The public has additional opportunities to comment.
September	Budget hearing incorporating final revisions and adoption of yearly CIP with approved adjustments. Revised CIP document is prepared to reflect any changes made during the budget process.

Deciding which CIP projects to move forward and determining project timing are both very important to serving the needs of the City of Columbia. During the initial stages of the annual CIP process, departments prioritize CIP project requests based on six different categories ranging from Urgent to Deferrable. Using common criteria for determining and prioritizing CIP projects is critical to formulating long-term and short-term plans that reflect the City's values and goals.

Various citizen committees may be formed and appointed by the Council to evaluate projects to be funded through proposed ballot issues. A recent example was the committee formed to assist with passage of the Transportation Sales Tax issue approved by voters in November 2005, which included a list of priority projects to be funded by this tax as part of the CIP.

How are projects in the CIP funded?

The City of Columbia Finance Department evaluates the City's ability to pay for proposed capital projects. This is accomplished by reviewing past revenue and expenditure trends, as well as forecasting future revenues and expenditures for the course of the CIP period. The purpose of this process is to determine the amount of revenue, reserves, and fund balances available from existing sources to pay for capital investments to meet community needs. Following is a list of funding sources for City of Columbia CIP.

Capital Improvement Sales Tax

The City of Columbia uses the Capital Improvement Sales Tax to meet capital needs for Public Safety and Transportation. This is a temporary one-quarter cent (0.250%) sales tax which was first approved in 1991 and must be approved by voters to be extended. The current tax expires on December 31, 2015. The next ballot issue is scheduled for August, 2015.

Parks Sales Tax

Columbia voters approved a one-quarter cent (0.250%) Parks Sales Tax in April, 2000. Half of this tax, or one-eighth cent (0.125%), is a permanent tax to support operational costs as well as limited capital projects. The remaining one-eighth cent is temporary and must be presented to the voters every five years. This temporary portion has been used for capital projects, including construction of new parks and trails. The current one-eighth temporary tax expires in April, 2016. The next ballot issue is scheduled for November, 2015.

Development Charges

When a building permit is issued for new construction, the City of Columbia assesses a fee, currently \$0.50 per square foot. Revenue from this fee is used for construction of collector and arterial streets. A ballot issue to increase this fee is scheduled for November, 2014.

County Revenue

This revenue originates with Boone County's one-half cent (0.500%) sales tax for road and bridge maintenance. Boone County has agreed to share a portion of the revenue with local municipalities. The City of Columbia utilizes this funding source to improve, maintain, construct and repair city streets and roads. This County tax was renewed by voters in 2008 for a 10-year period, and expires in 2018.

Transportation Sales Tax Fund

This fund accounts for the City's one-half cent (0.500%) sales tax used to fund transportation-related projects. Examples include the public mass transportation system, construction and maintenance of streets, roads, bridges and airports, to the extent of tax revenues.

Designated Loan Fund

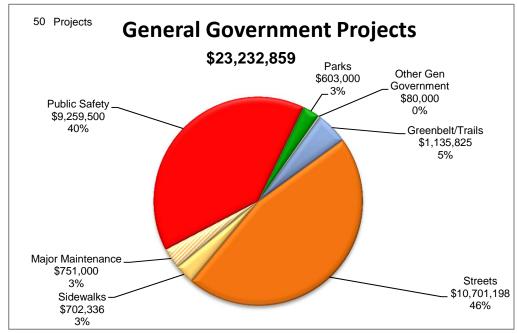
This fund includes monies set aside to provide loans to various Enterprise and Internal Service Funds.

Public Improvement Fund

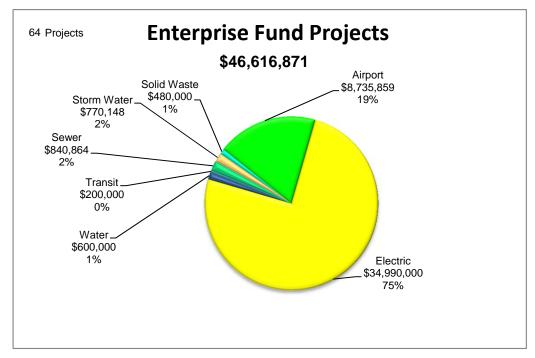
This fund accounts for a portion (4.1%) of the City's one cent (1.000%) sales tax for General Revenue and is allocated for a wide range of public improvements to the City, including streets, sidewalks and parks.

Bond Funds

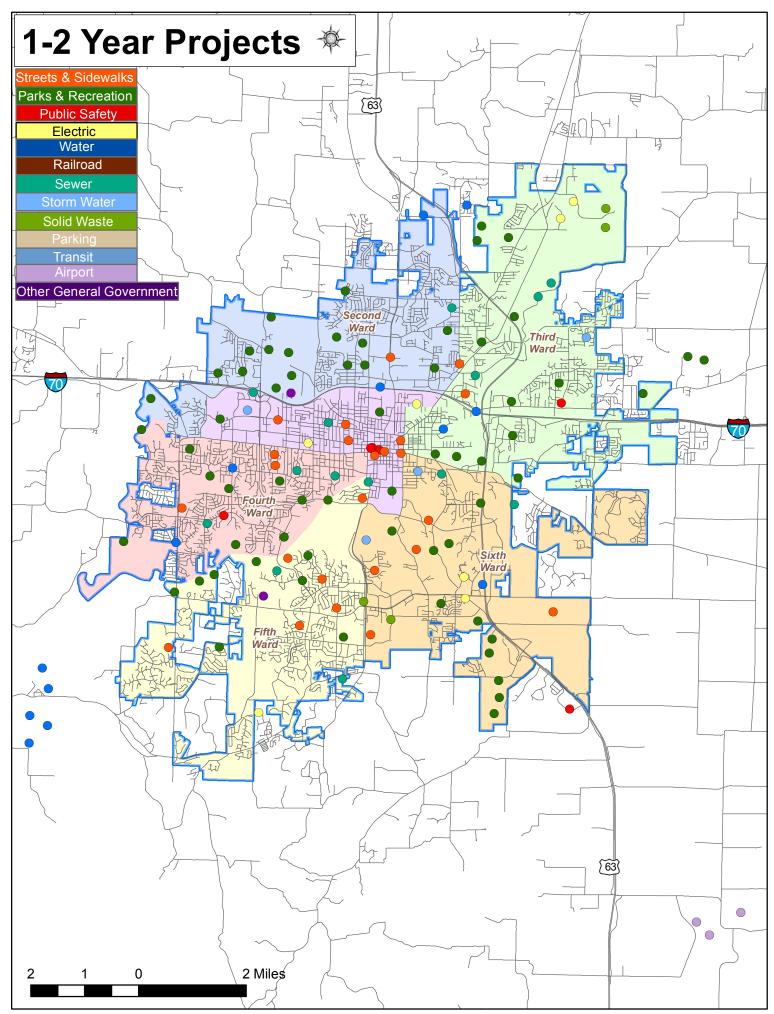
Utility funds (Water, Electric and Sewer) may obtain voter approval for bond issues to help finance their capital project needs.




# of Projects	Current Funding Request
11	\$10,701,198
10	\$702,336
3	\$751,000
8	\$9,259,500
13	\$603,000
2	\$80,000
3	\$1,135,825
50	\$23,232,859
	11 10 3 8 13 2 3




	# of Projects	Current Funding Request
Electric	13	\$34,990,000
Water	12	\$600,000
Transit	2	\$200,000
Sewer	22	\$840,864
Storm Water	5	\$770,148
Solid Waste	7	\$480,000
Airport	3	\$8,735,859
	64	\$46,616,871



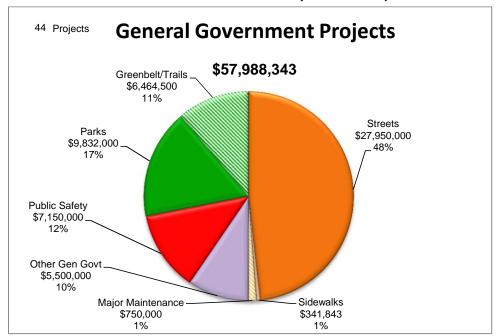
	Project Name	Ward	Current Funding Request	
Stre	ets, Sidewalks and Major Maintenance - Streets Total Current Fund	ing Request = \$10,70	1,198	
1	Additional Salt Storage Bldg (Mun Serv Center S) [ID: 1831]		\$740,000	
2	Discovery Parkway: Gans to New Haven [ID: 1155]	6	\$7,500,000	
3	GNM: Bike Blvd: MKT north to Bus. Loop 70 C00521 [ID: 1571]	1, 4		
4	GNM:Broadway & Dorsey St. pedestrian signal-C00553 [ID: 1331]	3 & 6	\$198,000	
5	Providence Corridor- Burnham Inter PH1 C00290 [ID: 39]	1& 5		
6	Rock Quarry Rd-Grindstone Prkwy to Stadium 9400 ft [ID: 115]	6	\$1,000,000	
7	Scott Blvd Phase 3: Vawter-KK - C00274 [ID: 125]	5	\$1,094,553	
8	Short Street Garage Traffic Mitigation C00493 [ID: 1473]	1		
9	Stadium at Old 63 Intersection C00213 [ID: 146]	6		
10	Vandiver Drive & Paris Road C00522 [ID: 1523]	3		
11	Worley St and Clinkscales Rd Int Improvements [ID: 1854]	1	\$168,645	
Stre	ets, Sidewalks and Major Maintenance - Sidewalks Total Current Fu	unding Request = \$70	2,336	
1	Avenue of the Columns (AOC) Phase 2 [ID: 1791]	1		
2	Carter Lane Sidewalk C00548 [ID: 1734]	6	\$380,000	
3	Chapel Hill Road Sidewalk at Scott Blvd [ID: 1848]	4	\$65,000	
4	Elleta Blvd Sidewalk [ID: 1855]	2	\$24,855	
5	Garth Ave sidewalk gap (Sexton to Worley) [ID: 1857]	1	\$151,327	
6	GNM: Forum Ped Bridge at Hinkson Creek C00527 [ID: 1574]	5	¥ - /-	
7	GNM: Manor Drive Sidewalk C00526 [ID: 1572]	4		
8	GNM: Sidewalk Segments [ID: 1482]	4		
9	Locust Sidewalk (north side, 8th to 9th) [ID: 1856]	1	\$81,154	
10	Nifong-Bethel Sidewalk C00501 [ID: 1538]	5	Ψοι, ιοι	
	ets, Sidewalks and Major Maintenance - Major Maintenance Total C		ct - \$751 000	
1	MM-Green Meadows Rd: Skylark Lane to Oaklawn Drive [ID: 1314]	5	\$254,000	
2	MM-Royal Lytham Drive:Glen Eagle Dr to Chadwick Dr [ID: 1313]	5	\$122,000	
3	MM-Southampton Dr - Providence, east 1500 ft. [ID: 1787]	6	\$375,000	
Parl	ks and Recreation - Parks Projects Total Current Funding Request =	= \$603,000		
1	Albert-Oakland Park: AOFAC SCS Structure - C00590 [ID: 1757]	2	\$150,000	
2	Barberry Neighborhood Park Development - C00591 [ID: 1345]	2		
3	Concessions Trailer [ID: 1853]	6		
4	Cosmo Rec Area: Irrigation Improvements [ID: 1794]	2	\$100,000	
5	Cosmo-Bethel: Tennis Lights & Park Imprvmnt-C00592 [ID: 1251]	5		
6	Downtown Optimist Park Improvements - C00593 [ID: 1254]	1		
7	Fairview Park: Tennis Court Resurfacing [ID: 1755]	4	\$30,000	
8	LOW Golf Course Clubhouse Renovation [ID: 459]	3	\$100,000	
9	Nifong Park: Replmnt of Maplewood home roof-C00594 [ID: 1666]	6		
10	Parkade Park Improvements - C00595 [ID: 1753]	2	\$5,000	
11	Shepard Park Playground Replacement - C00596 [ID: 1752]	6	\$5,000	
12	Smithton Playground Surface Replacement - C00597 [ID: 1751]	1st		
13	Woodridge Park: Playground and Trail Improvements [ID: 1645]	3	\$213,000	
Parl	ks and Recreation - Greenbelt/Trails Total Current Funding Request	t = \$1,135,825		
1	GNM: Clark Lane West, Hinkson Trail/Pedway C00570 [ID: 1767]	3	\$735,325	
2	GNM: County House Trail/Pedway Phase 2 West [ID: 1742]	4	\$400,500	
3	MKT Trail: Building/Restroom Improvements - C00598 [ID: 1268]	4	•	
Pub	lic Safety - Police Total Current Funding Request = \$4,125,000			
1	24 hour Info-Center/2nd FIr Renovation [ID: 1807]	1	\$125,000	
2	Police Precinct/Substation - (Mun Serv Center N) [ID: 1336]	TBD	\$4,000,000	
Puh	lic Safety - Fire Total Current Funding Request = \$5,134,500			
1	ADA Compliance - Fire Facilities C00482 [ID: 1425]		\$35,500	
'	ADA COMPILATIOE - FITE FACILITIES COUTOZ [ID. 1420]		ψου,ουυ	



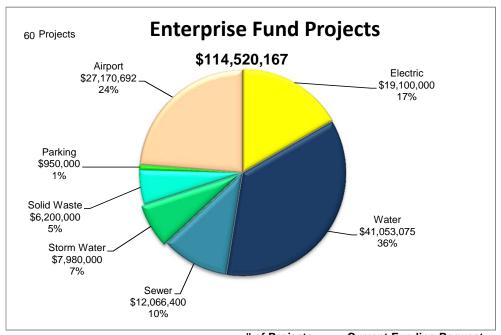
	Project Name	Ward	Current Funding Request	
Pub	lic Safety - Fire Total Current Funding Request = \$5,134,500			
2	Replace 2001 Quint (15 years old) [ID: 1398]		\$900,000	
3	Replace Front Line Pumper - C00582 [ID: 1860]		\$299,000	
4	Replace/Remodel Fire Station 5 [ID: 1399]	3	\$2,500,000	
5	Rpl. 2001 Quint (15 Years Old) [ID: 501]		\$900,000	
6	Training Academy Repairs [ID: 1607]	2	\$500,000	
Oth	er General Government Total Current Funding Request = \$80,000			
1	Proximity Locks - C00599 [ID: 1858]	1		
2	Walton Building Capital Improvements C00587 [ID: 1846]		\$80,000	
Elec	ctric Total Current Funding Request = \$34,990,000			
1	Boiler 8 Upgrades - EL0183 [ID: 1600]	1	\$1,500,000	
2	Broadway Undergrounding - EL0120 [ID: 549]	1		
3	Build New Lab - Power Plant - EL0174 [ID: 1582]	1		
4	CEC - Distributed Control Systems - EL0186 [ID: 1692]	3	\$1,500,000	
5	College Undergrounding-Univ to Bouchelle - EL0179 [ID: 1596]	1 & 6	\$400,000	
6	EMS Upgrade - EL0187 [ID: 1693]	1	\$850,000	
7	Mill Creek Sub Transmisn Connect to 2 Subs-EL0148 [ID: 1050]	5 & outside	\$20,000,000	
8	New South Side 161/13.8 Kv Substation - EL0121 [ID: 551]	5 or 6	\$5,000,000	
9	Potential Property Purchase - EL0170 [ID: 1476]	3		
10	Power Plant Control Center - EL0190 [ID: 1774]	1	\$340,000	
11	Replace Measurement & Data Acquistion Sys - EL0159 [ID: 1203]	3		
12	Substation Upgrades-Grnstn & Perche - EL0194 [ID: 1838]	4 & 6	\$1,000,000	
13	Warehouse & Enclosed Equipment Parking - EL0176 [ID: 1593]	3	\$4,400,000	
	er Total Current Funding Request = \$600,000			
	ASR #3 - Conversion of Existing Deep Well - WT0140 [ID: 581]	Citywide	\$600,000	
1 2	Backup Generators for ASR's & Pump Stations WT0150 [ID: 649]	System-Wide	\$000,000	
3	Broadway Main Replacement Garth to W Blvd - WT0141 [ID: 575]	1 & 4		
		1 & 4		
4 5	Build New Lab at Power Plant - WT0262 [ID: 1694] Construct Warehouse & Enclosed Parking - WT0263 [ID: 1695]	3		
6	Country Club Dr S:Old 63 E - Main Rpl WT0158 [ID: 661]	3		
7	Drill Alluvial Well #16 - WT0134 [ID: 577]	Citywide		
8	Drill Alluvial Wells #17 and #18 - WT0138 [ID: 582]	Citywide		
9	GL: Burnam/Rollins/Providence Intrsctn MR WT0184 [ID: 705]	1 & 5		
10	I-70 - Close Loops - WT0153 [ID: 656]	1 & 2		
11 12	Well & Pump Station Control WT0264 [ID: 1887] WTP Condition Assessment & Upgrades - WT0147 [ID: 646]	System-Wide		
	ver Total Current Funding Request = \$840,864			
1	Calvert Drive Sewer Relocation - C43252 [ID: 1698]	3	\$200,000	
2	FBRS - Elm & 6th Street - C43257 [ID: 1863]	1	+,	
3	FBRS - Stadium to Elm - C43256 [ID: 1862]	1,4 & 5		
4	FBRS to Turner Relief Sewer - C43250 [ID: 1793]	1 & 5		
5	Hubbell Drive Sewer Improvement [ID: 1886]	1		
6	North Grindstone Creek Bank Stabilization C43244 [ID: 1530]	6		
7	PCCE # 3 - Stewart & Medavista - C43198 [ID: 780]	4		
8	PCCE # 8 : Thilly Lathrop C43221 [ID: 1241]	4		
9	PCCE #11 - Wilson Street / High Street C43224 [ID: 1339]	6		
10	PCCE #14 - Cliff Drive C43239 [ID: 1367]	6		
11	PCCE #14 - Cliff Drive C43239 [iD. 1367] PCCE #17 - Wilson Street / Ross Street C43226 [iD: 1341]	6		
12	PCCE #17 - Wilson Street / Ross Street C43226 [ID. 1341] PCCE #18 - Spring Valley Road C43241 [ID: 1365]	4		
13	PCCE #16 - Spring Valley Road C43241 [ID. 1365] PCCE #24 - St. James & St. Joseph - C43253 [ID: 1604]	1	\$119,100	
13	1 OOL #24 - Ot. James α Ot. Jusepi1 - 043233 [ID. 1004]	1	क्रान्त्र,१००	



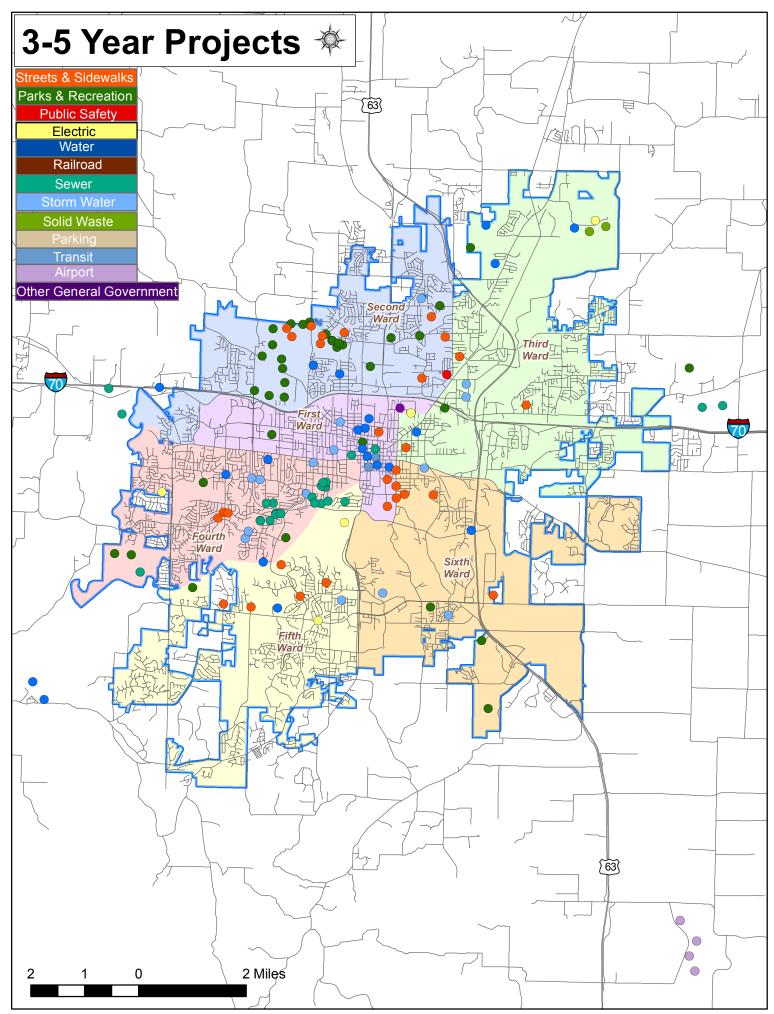
	Project Name	Ward	Current Funding Request	
Sew	er Total Current Funding Request = \$840,864			
14	PCCE #27 - Grace Ellen - C43254 [ID: 1606]	2	\$93,000	
15	Ridgeway Cottages [ID: 1319]	1	\$16,000	
16	Sewer District #170 - S. Bethel Church Road C43232 [ID: 1158]	5		
17	Stadium & I-70 Sewer Relocation C43236 [ID: 1387]	2	\$152,764	
18	Upper Hinkson Creek Outfall Ext. C43213 [ID: 806]	3		
19	Upper Merideth Branch Stream Bank Stabiliz. C43245 [ID: 1531]	4		
20	W Broadway Sewer Improvement - C43259 [ID: 1884]	1		
21	Westwood Avenue Sewer Relocation C43246 [ID: 1518]	4		
22	Woodrail Sewer Replacement Project [ID: 1528]	5	\$260,000	
Stor	m Water Total Current Funding Request = \$770,148			
1	CAM - Hubbart Flow & Sediment Study [ID: 1871]	1, 3, 4, 5, 6	\$70,148	
2	Garth @ Oak Tower C49110 [ID: 819]	1	\$400,000	
3	Lakshire Estates Lake Modification [ID: 1622]	3	\$150,000	
4	West Worley Storm System Replacement - C49119 [ID: 1882]	1		
5	Wilson Ross C49112 [ID: 1608]	6	\$150,000	
Soli	d Waste Total Current Funding Request = \$480,000			
1	Agriturf for Bioreactor Cell C48050 [ID: 1586]	3	\$255,000	
2	Collection and Admin Relocation-Landfill C48048 [ID: 1250]	3		
3	Landfill Wetlands [ID: 1788]	3	\$225,000	
4	Leachate Storage & Handling - C48051 [ID: 1778]	3		
5	LF Gas to Energy (LFGE) Heat Recovery Syst -C48054 [ID: 1789]	3		
6	Recycling Drop-off Site - S. Providence Rd [ID: 1881]	5		
7	State Farm Parkway off Nifong Connector drop off [ID: 1879]	6		
Tran	sit Total Current Funding Request = \$200,000			
1	Benches and Shelters Grant MO-0124 - C47048 [ID: 1810]	Citywide		
2	Paratransit Vehicle Replmnt, Bus Shelters-C47055 [ID: 1797]	1	\$200,000	
Airp	ort Total Current Funding Request = \$8,735,859			
1	Realign Route H/Rangeline for RW Expansion C44090 [ID: 1184]	Airport	\$4,665,007	
2	Terminal Master Plan C44112 [ID: 1749]	Airport	\$535,000	
3	Upgrd Crosswind Runway 13-31 Eastside intersection [ID: 940]	Airport	· ·	



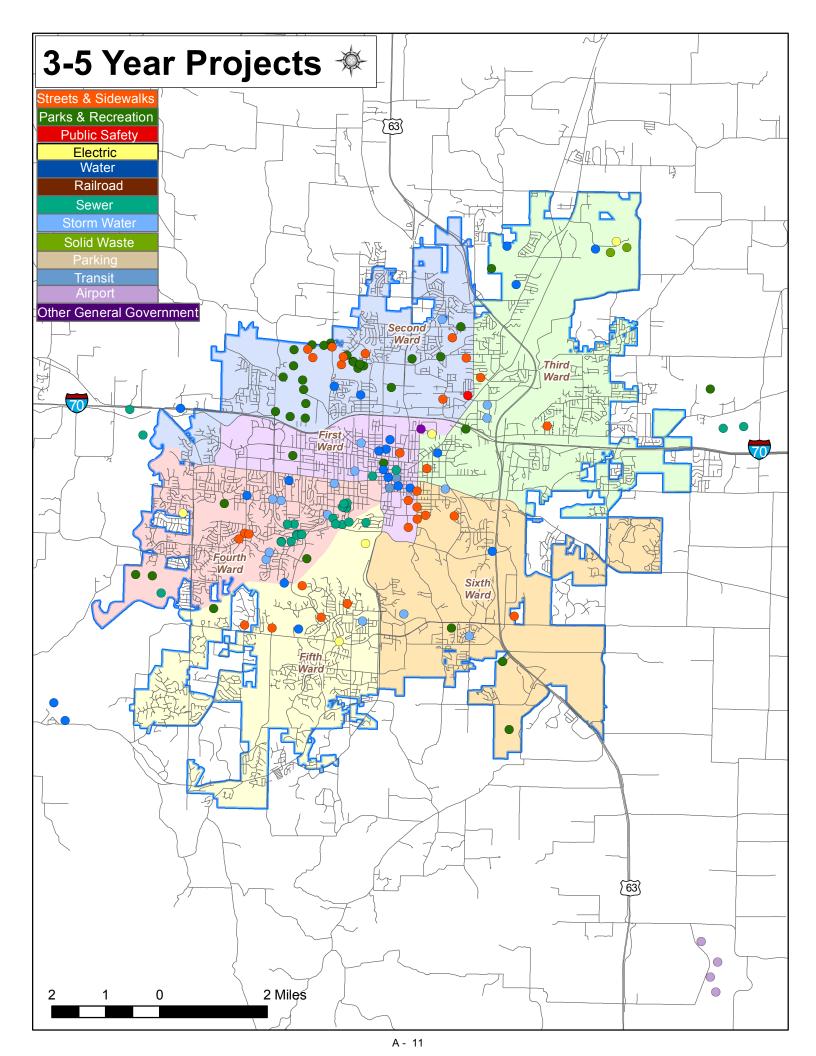
	# of Projects	Current Funding Request
Streets	11	\$27,950,000
Sidewalks	2	\$341,843
Major Maintenance	2	\$750,000
Other Gen Govt	1	\$5,500,000
Public Safety	6	\$7,150,000
Parks	15	\$9,832,000
Greenbelt/Trails	7	\$6,464,500
	44	\$57,988,343



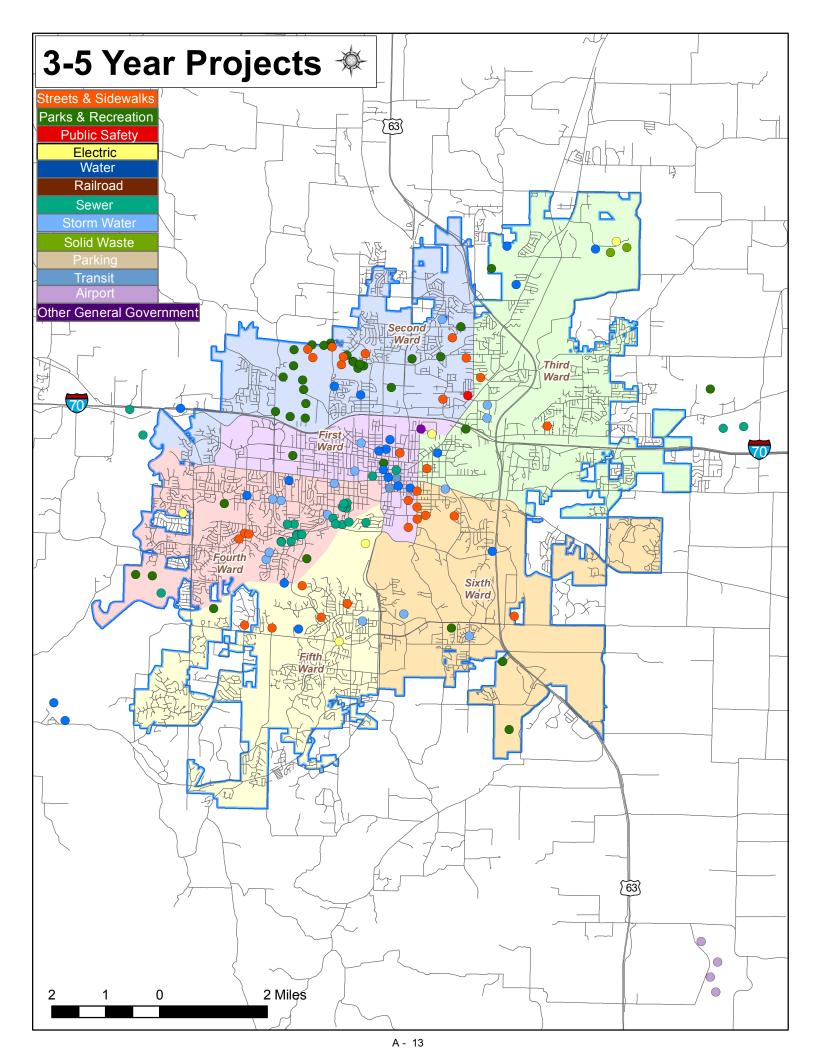
	# of Projects	Current Funding Request
Electric	5	\$19,100,000
Water	21	\$41,053,075
Sewer	8	\$12,066,400
Storm Water	14	\$7,980,000
Solid Waste	3	\$6,200,000
Parking	4	\$950,000
Airport	5	\$27,170,692
	60	\$114,520,167



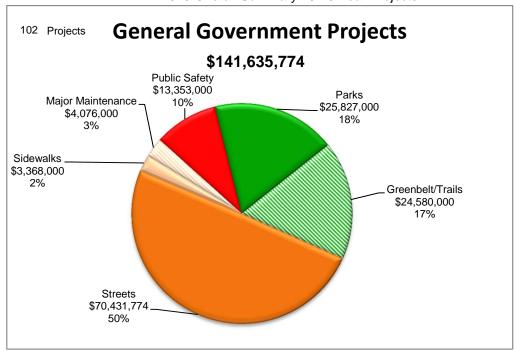
	Project Name	Ward	Current Funding Request	
Stre	ets, Sidewalks and Major Maintenance - Streets Total Current Fun	ding Request = \$27,950,	000	
1	Clark Ln - Woodland Springs Ct to Ballenger [ID: 1022]	3	\$6,300,000	
2	College Ave & Ashland Rd Intersection Improvement [ID: 1851]	1	\$210,000	
3	College Ave & Rollins Rd Intersection Improvements [ID: 1852]	1	\$310,000	
4	College Ave & University Ave Intersection Improve [ID: 1850]	1	\$230,000	
5	Fairview & Chapel Hill Intersection Imprvmts [ID: 184]	5	\$500,000	
6	Forum & Green Meadows Int Imprvmt [ID: 187]	5	\$500,000	
7	Forum Blvd: Chapel Hill to Woodrail (4 lane) [ID: 1335]	4 & 5	\$13,700,000	
8	New Haven: Lemone to Warren [ID: 1205]	6	\$3,100,000	
9	Old Mill Creek/Vawter-Nifong Intrsctn Impr [ID: 191]	5	\$750,000	
10	Sinclair - Nifong Intrsctn Imprvmnts [ID: 190]	5	\$1,900,000	
11	Vandiver & Parker Roundabout [ID: 1360]	2	\$450,000	
Stre	ets, Sidewalks and Major Maintenance - Sidewalks Total Current I	Funding Request = \$341,	843	
1	Green Meadows Cr Sidewalk [ID: 1878]	5	\$55,000	
2	Oakland Gravel Sidewalk - Blue Rdg to Edris C00157 [ID: 101]	2 & 3	\$286,843	
	ets, Sidewalks and Major Maintenance - Major Maintenance Total			
1	MM - Walnut from College to Old 63 [ID: 1841]	3	\$500,000	
2	MM-Rangeline - Rogers to Wilkes [ID: 1779]	1	\$250,000	
Parl	ks and Recreation - Parks Projects Total Current Funding Request	t = \$9,832,000		
1	ADA Compliance Phase II [ID: 1820]	Citywide	\$207,000	
2	Antimi Sports Complex: Add T-ball Field Lights [ID: 1088]	2	\$125,000	
3	Antimi Sports Complex: Field Improvements [ID: 1249]	2	\$475,000	
4	Atkins: Complete 5 Field Baseball Complex [ID: 450]	3	\$1,050,000	
5	Battle Ave Park Development [ID: 1172]	Outside City	\$350,000	
6	Bonnie View Park: Phase II Improvements [ID: 309]	4	\$135,000	
7	Clary-Shy Community Park: Shelter [ID: 1825]	1	\$125,000	
8	Cosmo Rec Area: Athletic Field Lighting [ID: 1826]	2	\$250,000	
9	Cosmo Rec Area: Shelters Replacement [ID: 320]	2	\$325,000	
10	Douglass Park: Shelter, Playground and Skate Spot [ID: 1683]	1	\$350,000	
11	LAN Golf Course Driving Range/Course Improvements [ID: 306]	2	\$90,000	
12	Neighborhood Park Dev - Priority 1 (TBD) [ID: 1817]	TBD	\$150,000	
13	Philips/Gans: Park Development Phase II [ID: 1175]	6	\$3,000,000	
14	Philips/Gans: Indoor Sports Center [ID: 1217]	6	\$3,000,000	
15	Rock Quarry Park: Park & Trail Improvements [ID: 1656]	6	\$200,000	
Parl	ks and Recreation - Greenbelt/Trails Total Current Funding Reque	st = \$6,464,500		
1	Bear Cr Tr-Hrd Surface Wash/Prblm [ID: 447]	2	\$710,000	
2	Bear Creek Trail-Blue Ridge Rd-Lange [ID: 380]	2	\$950,000	
3	Cosmo Park Trail-Stadium Diverging Diamond to BCT [ID: 1581]	2	\$700,000	
4	GNM: Shepard to Rollins Trail/Pedway C00572 [ID: 1766]	6	\$1,684,000	
5	MKT Bridge Replacements: #2, 7, & 8 [ID: 1269]	4,5	\$380,000	
6	MKT Trail: Scott Blvd Improvments [ID: 1676]	5	\$40,500	
7	Perche Cr Trail Phase I: MKT to Chapel Hill [ID: 427]	4,5	\$2,000,000	
Pub	lic Safety - Fire Total Current Funding Request = \$7,150,000			
1	Replace 1996 Bomb Squad [ID: 1405]		\$800,000	
2	Replace 1999 Foam Truck [ID: 1401]		\$600,000	
3	Replace 2003 Quint (13 years old) [ID: 1400]		\$950,000	
4	Replace 2004 Quint (14 years old) [ID: 1402]		\$1,000,000	
5	Replace/Remodel Fire Station 4 [ID: 1403]		\$2,500,000	
6	Rpl. 2001 Ladder Truck (16 Years Old) [ID: 500]		\$1,300,000	
-	, , , , , , , , , , , , , , , , , , , ,		. ,,	



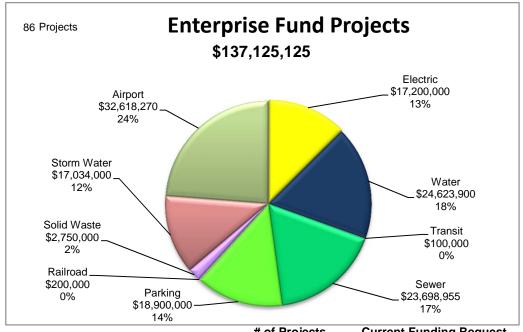
		Project Name	Ward	Current Funding Request	
Extract Hinkson Creek Substation Feeders - EL.0193 [ID: 1837] 5 \$10,000,000	Oth	er General Government Total Current Funding Request = \$5,500,0	00		
Extend Hinkson Creek Substation Feeders - EL0193 [ID: 1837] 5 \$10,000,000 Landfill Gas Generator #4 - EL0175 [ID: 1584] 3 \$1,600,000 Power Plant Substation Upgrades - EL0151 [ID: 1056] 1 \$1,500,000 UG Distribution Lines in Trans Corridor - EL0198 [ID: 1685] 5,500,000 Water Total Current Funding Request = \$41,053,075 Booster Chlorination at ASR's - WT0238 [ID: 1489] 4 \$660,000 South Station Rd - Stark Av to Miojave Ct - WT0241 [ID: 1492] 3 \$337,875 Booster Chlorination at ASR's - WT0238 [ID: 1489] 1 8 4 \$660,000 South Station Rd - Stark Av to Miojave Ct - WT0241 [ID: 1492] 3 \$337,875 Clinkscales/Manor Replacement - 4,000 FT-WT0248 [ID: 1499] 1 8 4 \$861,300 DT: 7th St. Broadway to Elm Main Upgrade WT0177 [ID: 687] 1 \$255,000 DT: 7th St. Broadway to Elm Main Upgrade WT0177 [ID: 687] 1 \$255,000 DT: 7th St. Broadway to Elm Main Upgrade WT0176 [ID: 696] 1 \$190,000 DT: Paquin Av: Hitt to College Main Upgrade WT0176 [ID: 696] 1 \$190,000 DT: Walnut: Providence to 6th Main Upgrade WT0176 [ID: 696] 1 \$190,000 DT: Walnut: Providence to 6th Main Upgrade WT0176 [ID: 696] 2 \$227,500 Garth Main Replacement - 2,000 FT - WT0247 [ID: 1498] 2 \$3 \$400,000 Ulme Softening Residual Disharge Pipe - WT0234 [ID: 1485] 0 Ustside Cityl Limits \$1,000,000 Ulme Softening Residual Disharge Pipe - WT0234 [ID: 1485] 0 Ustside Cityl Limits \$1,000,000 Ulme Softening Residual Disharge Pipe - WT0234 [ID: 1497] 5 \$250,000 Main Adjustment-Forum Bivd Improvements-WT0258 [ID: 1507] 5 \$250,000 Main Adjustment-Forum Bivd Improvements-WT0258 [ID: 1507] 5 \$250,000 No: Wilke Subt: Providence-Washingth MR WT0169 [ID: 672] 1 \$147,000 No: Wilke Subt: Providence-Washingth MR WT0169 [ID: 672] 1 \$147,000 No: Wilke Subt: Providence-Washingth MR WT0169 [ID: 1497] 2 \$656,800 No: Wilke Subt: Providence-Washingth MR WT0169 [ID: 1497] 2 \$656,800 Water Total Current Funding Request = \$12,066,400 FBRS 3-440,000 Water Total Current Funding Request = \$12,066,400 Hendscon Brach Sewer Midway Sewer Ext - C42256 [ID: 1607] 3 \$1,100,000 Water Total	1	Grissum Building Renovations [ID: 1821]		\$5,500,000	
2	Elec	etric Total Current Funding Request = \$19,100,000			
2	1	Extend Hinkson Creek Substation Feeders - EL0193 [ID: 1837]	5	\$10.000.000	
Perche T3 Transformer - EL0184 [ID: 1601]	2				
Power Plant Substation Upgrades = EL0151 [ID: 1056] 1 \$1,500,000	3		4		
Mater Total Current Funding Request = \$41,053,075	4		1		
Booster Chlorination at ASR's - WT0238 [ID: 1489]	5				
Brown Station Rd - Stark Av to Mojave Ct - WT0241 [ID: 1492] 3 \$337,875	Wat	er Total Current Funding Request = \$41,053,075			
Clinkscales/Manor Replacement-4,000 FT-WT0248 [ID: 1499] 1 8 4 \$861,300	1	Booster Chlorination at ASR's - WT0238 [ID: 1489]	4	\$660,000	
DT: 6th St: Broadway to Elm Main Upgrade WT0177 [ID: 697] 1 \$255,000	2	Brown Station Rd - Stark Av to Mojave Ct - WT0241 [ID: 1492]	3	\$337,875	
55 DT: 7th St: Broadway to Ash Main Rpl WT0166 [ID: 669] 1 \$147,000 65 DT: Paquin Av: Hitt to College Main Upgrade WT0181 [ID: 702] 1 \$190,000 67 DT: Walnut: Providence to 6th Main Upgrade WT0181 [ID: 702] 1 \$227,500 83 Garth Main Replacement - 2,800 FT - WT0247 [ID: 1498] 2 \$840,000 91 Lime Softening Residual Discharge Pipe - WT0234 [ID: 1498] 2 \$3400,000 91 Lime Softening Residual Discharge Pipe - WT0234 [ID: 1498] 2 \$3400,000 91 Lime Softening Residual Discharge Pipe - WT0234 [ID: 1498] 2 \$3400,000 91 Lime Softening Residual Discharge Pipe - WT0234 [ID: 1498] 2 \$3400,000 91 Lime Softening Residual Discharge Pipe - WT0234 [ID: 1495] 4 \$5 \$450,000 91 Lime Softening Residual Discharge Pipe - WT0234 [ID: 1498] 4 \$5 \$450,000 10 Main Adjustment-Millong Bivd Improvements-WT0256 [ID: 1507] 5 \$250,000 11 Main Adjustment-Millong Bivd Improvements-WT0266 [ID: 1507] 5 \$250,000 14 NC: Hickman Av: Providence-Washingtn MR WT01	3	Clinkscales/Manor Replacement-4,000 FT-WT0248 [ID: 1499]	1 & 4	\$861,300	
DT: Paquin Av: Hitt to College Main Upgrade WT0176 [ID: 696] 1 \$190,000	4	DT: 6th St: Broadway to Elm Main Upgrade WT0177 [ID: 697]	1	\$255,000	
To The Company To To To To To To To T	5	DT: 7th St: Broadway to Ash Main Rpl WT0166 [ID: 669]	1	\$147,000	
Sample	6	DT: Paquin Av: Hitt to College Main Upgrade WT0176 [ID: 696]	1	\$190,000	
Highway Crossings - WT0119 [ID: 604] 2 & 3	7	DT: Walnut: Providence to 6th Main Upgrade WT0181 [ID: 702]	1	\$227,500	
Lime Softening Residual Discharge Pipe - WT0234 [ID: 1485]	8	Garth Main Replacement - 2,800 FT - WT0247 [ID: 1498]	2	\$840,000	
Main Adjustment-Forum Blvd Improvements-WT0253 [ID: 1504] 4 & 5 \$45,000 Main Adjustment-Nifong Blvd Improvements-WT0256 [ID: 1507] 5 \$250,000 Main Adjustment-Nifong Blvd Improvements-WT0256 [ID: 1507] 1 \$147,000 NC: Hickman Av: Providence-Washingth MR WT0169 [ID: 672] 1 \$147,000 NC: Wilkes Blvd: Providence-Washingth MR WT0168 [ID: 671] 1 \$140,000 NC: Wilkes Blvd: Providence-Washingth MR WT0168 [ID: 671] 1 \$140,000 Old Hwy 63 N & McAlester Loop Closure - WT0240 [ID: 1491] 3 \$255,000 Old Hwy 63 N & McAlester Loop Closure - WT0240 [ID: 1491] 3 \$255,000 Parkade Blvd Main Replacement - 3,600 FT: WT0246 [ID: 1497] 2 \$856,800 Radia Stadium Crossing @ Audubon - WT0250 [ID: 1501] 6 \$115,600 Waco Rd - Brown Station to Oakland - WT0251 [ID: 1502] 3 \$1,170,000 Waco Rd - Route B to Rogers - WT0252 [ID: 1503] 3 \$1,008,000 Waco Rd - Route B to Rogers - WT0252 [ID: 1503] 0 0 0 0 Water Treatment Plant Upgrade - Phase 1 - WT0236 [ID: 1487] 0 0 0 0 0 Water Treatment Funding Request = \$12,066,400 1 \$3,544,000 FBRS - 4th Street - Elm to Rogers/Broadway - C43258 [ID: 1664] 1 \$3,544,000 0 0 0 0 0 0 0 0 0	9	Highway Crossings - WT0119 [ID: 604]	2 & 3	\$400,000	
Main Adjustment-Nifong Blvd Improvements-WT0256 [ID: 1507] 5 \$250,000	10	Lime Softening Residual Discharge Pipe - WT0234 [ID: 1485]	Outside City Limits	\$1,000,000	
13	11	Main Adjustment-Forum Blvd Improvements-WT0253 [ID: 1504]	4 & 5	\$45,000	
14 NC: Hickman Av: Providence-Washingtn MR WT0169 [ID: 672] 1 \$147,000 15 NC: Wilkes Blvd: Providence-Washingtn MR WT0168 [ID: 671] 1 \$140,000 16 Old Hwy 63 N & McAlester Loop Closure - WT0240 [ID: 1491] 3 \$255,000 17 Parkade Blvd Main Replacement - 3,600 FT: WT0246 [ID: 1497] 2 \$886,800 18 Stadium Crossing @ Audubon - WT0250 [ID: 1501] 6 \$115,600 19 Waco Rd - Brown Station to Oakland - WT0251 [ID: 1502] 3 \$1,170,000 20 Waco Rd - Route B to Rogers - WT0252 [ID: 1503] 3 \$1,008,000 21 Water Treatment Plant Upgrade - Phase 1 - WT0236 [ID: 1487] Outside City Limits \$32,000,000 22 Waco Rd - Route B to Rogers - WT0252 [ID: 1503] 3 \$1,008,000 24 Water Treatment Plant Upgrade - Phase 1 - WT0236 [ID: 1487] Outside City Limits \$32,000,000 25 Sewer Total Current Funding Request = \$12,066,400 1 \$3,544,000 26 Henderson Brnch Sewer : Midway Sewer Ext - C43255 [ID: 1060] Outside City \$2,300,000 3 North Grindstone Outfall Ext. Phase III C43214 [ID: 732] Outside city \$1,140,000 4 PCCE #16 - Bingham Rd & West Ridgeley Rd C43240 [ID: 1366] 5 \$130,000 5 PCCE #22 - Shannon Place [ID: 1603] 4 \$216,000 6 PCCE #22 - Shannon Place [ID: 1603] 4 \$560,000 8 WWTP - Digester Complex Improvements [ID: 1303] 4 \$4,100,000 8 Storm Water Total Current Funding Request = \$7,980,000 1 \$400,000 Aldeah & Ash Storm Pipe Rehab [ID: 1868] 1 \$150,000 Aldeah & Ash Storm Pipe Rehab [ID: 1868] 6 \$150,000 Aldeah & Ash Storm Pipe Rehab [ID: 1869] 6 \$150,000 A PCCE #18 Financh System Inventory Model [ID: 1609] 1 \$400,000 A PCCE Hander Funding Request = \$7,980,000 1 \$400,000 A PCCE Hander Funding Request = \$7,980,000 1 \$400,000 A PCCE Hander Funding Request = \$7,980,000 1 \$400,000 A PCCE Hander Funding Request = \$7,980,000 1 \$400,000 A PCCE Hander Funding Request = \$1,980,000 1 \$400,000 A PCCE Hander Funding Request = \$1,980,000 1 \$400,000	12	Main Adjustment-Nifong Blvd Improvements-WT0256 [ID: 1507]	5	\$250,000	
15 NC: Wilkes Blvd: Providence-Washingtn MR WT0168 [ID: 671] 1	13	NC: 4th St: Hickman-Wilkes Main Rpl WT0170 [ID: 673]	1	\$147,000	
16	14	NC: Hickman Av: Providence-Washingtn MR WT0169 [ID: 672]	1	\$147,000	
Parkade Blvd Main Replacement -3,600 FT- WT0246 [ID: 1497] 2	15	NC: Wilkes Blvd: Providence-Washingtn MR WT0168 [ID: 671]	1	\$140,000	
Stadium Crossing @ Audubon - WT0250 [ID: 1501] 6 \$115,600 Waco Rd - Brown Station to Oakland - WT0251 [ID: 1502] 3 \$1,170,000 Waco Rd - Route B to Rogers - WT0252 [ID: 1503] 3 \$1,008,000 Water Treatment Plant Upgrade - Phase 1 - WT0236 [ID: 1487] Outside City Limits \$32,000,000 Water Treatment Plant Upgrade - Phase 1 - WT0236 [ID: 1487] Outside City Limits \$32,000,000 FBRS - 4th Street - Elm to Rogers/Broadway - C43258 [ID: 1864] 1 \$3,544,000 Henderson Brnch Sewer : Midway Sewer Ext - C43255 [ID: 1606] Outside City \$2,300,000 North Grindstone Outfall Ext. Phase III C43214 [ID: 732] Outside city \$1,140,000 PCCE #16 - Bingham Rd & West Ridgeley Rd C43240 [ID: 1366] 5 \$130,000 PCCE #20 - Ridgemont - C43248 [ID: 1369] 4 \$216,000 PCCE #22 - Shannon Place [ID: 1603] 4 \$76,400 PCCE #25 - Glenwood & Redbud [ID: 1605] 4 \$560,000 WWTP - Digester Complex Improvements [ID: 1303] 4 \$4,100,000 Storm Water Total Current Funding Request = \$7,980,000 Aldeah & Ash Storm Pipe Rehab [ID: 1868] 1 \$150,000 Aldeah & Ash Storm Pipe Rehab [ID: 1869] 6 \$150,000 E Nifong Culvert Rehab [ID: 1869] 6 \$150,000 E Nifong Culvert Rehab [ID: 1869] 6 \$150,000 Flat Branch System Inventory Model [ID: 1609] 1 \$400,000 Flat Branch System Inventory Model [ID: 1609] 1 \$400,000 Flat Branch System Inventory Republic (ID: 1609) 1 \$400,000 Flat Branch System Inventory Republic (ID: 1609) 1 \$400,000 Flat Branch System Inventory Republic (ID: 1609) 1 \$400,000 Mill Creek Phase 3 C49111 [ID: 1620] 5 \$200,000	16	Old Hwy 63 N & McAlester Loop Closure - WT0240 [ID: 1491]	3	\$255,000	
19 Waco Rd - Brown Station to Oakland - WT0251 [ID: 1502] 3 \$1,170,000 20 Waco Rd - Route B to Rogers - WT0252 [ID: 1503] 3 \$1,008,000 21 Water Treatment Plant Upgrade - Phase 1 - WT0236 [ID: 1487] Outside City Limits \$32,000,000 32 Sewer Total Current Funding Request = \$12,066,400 4 FBRS - 4th Street - Elm to Rogers/Broadway - C43258 [ID: 1864] 1 \$3,544,000 5 Henderson Brnch Sewer : Midway Sewer Ext - C43255 [ID: 1060] Outside City \$2,300,000 6 North Grindstone Outfall Ext. Phase III C43214 [ID: 732] Outside city \$1,140,000 7 PCCE #16 - Bingham Rd & West Ridgeley Rd C43240 [ID: 1366] 5 \$130,000 8 PCCE #20 - Ridgemont - C43248 [ID: 1369] 4 \$216,000 9 PCCE #22 - Shannon Place [ID: 1603] 4 \$76,400 9 PCCE #22 - Shannon Place [ID: 1605] 4 \$560,000 9 WWTP - Digester Complex Improvements [ID: 1303] 4 \$4,100,000 Storm Water Total Current Funding Request = \$7,980,000 1 Aldeah & Ash Storm Pipe Rehab [ID: 1868] 1 \$150,000 2 Calvert Drive - C49117 [ID: 1612] 3 \$700,000 3 Capri Estates Drainage [ID: 828] 2 \$350,000 4 E Nifong Culvert Rehab [ID: 1869] 1 \$400,000 5 Flat Branch System Inventory Model [ID: 1609] 1 \$400,000 6 Greenwood Stewart Phase 2 [ID: 1615] 4 \$1600,000 7 Kelly Detention Retrofit C49108 [ID: 1420] 6 \$180,000 9 Mill Creek Phase 3 C49111 [ID: 1620] 5 \$200,000	17	Parkade Blvd Main Replacement -3,600 FT- WT0246 [ID: 1497]	2	\$856,800	
Waco Rd - Route B to Rogers - WT0252 [ID: 1503] 3 \$1,008,000 Water Treatment Plant Upgrade - Phase 1 - WT0236 [ID: 1487] Outside City Limits S32,000,000 Water Total Current Funding Request = \$12,066,400 FBRS - 4th Street - Elm to Rogers/Broadway - C43258 [ID: 1864] 1 \$3,544,000 Henderson Brnch Sewer : Midway Sewer Ext - C43255 [ID: 1060] Outside City \$2,300,000 North Grindstone Outfall Ext. Phase III C43214 [ID: 732] Outside city \$1,140,000 PCCE #16 - Bingham Rd & West Ridgeley Rd C43240 [ID: 1366] 5 \$130,000 PCCE #20 - Ridgemont - C43248 [ID: 1369] 4 \$216,000 PCCE #22 - Shannon Place [ID: 1603] 4 \$76,400 PCCE #25 - Glenwood & Redbud [ID: 1605] 4 \$560,000 WWTP - Digester Complex Improvements [ID: 1303] 4 \$4,100,000 Storm Water Total Current Funding Request = \$7,980,000 Aldeah & Ash Storm Pipe Rehab [ID: 1868] 1 \$150,000 Aldeah & Ash Storm Pipe Rehab [ID: 1868] 1 \$150,000 Capri Estates Drainage [ID: 828] 2 \$350,000 A E Nifong Culvert Rehab [ID: 1869] 6 \$150,000 FI Branch System Inventory Model [ID: 1609] 1 \$440,000 FI Branch System Inventory Model [ID: 1615] 4 \$1,600,000 Kelly Detention Retrofit C49108 [ID: 1420] 6 \$180,000 Mill Creek Phase 3 C49111 [ID: 1612] 5 \$200,000	18	Stadium Crossing @ Audubon - WT0250 [ID: 1501]	6	\$115,600	
Water Treatment Plant Upgrade - Phase 1 - WT0236 [ID: 1487]	19	Waco Rd - Brown Station to Oakland - WT0251 [ID: 1502]	3	\$1,170,000	
Sewer Total Current Funding Request = \$12,066,400	20	Waco Rd - Route B to Rogers - WT0252 [ID: 1503]	3	\$1,008,000	
FBRS - 4th Street - Elm to Rogers/Broadway -C43258 [ID: 1864] 1 \$3,544,000 Henderson Brnch Sewer :Midway Sewer Ext -C43255 [ID: 1060] Outside City \$2,300,000 North Grindstone Outfall Ext. Phase III C43214 [ID: 732] Outside city \$1,140,000 PCCE #16 - Bingham Rd & West Ridgeley Rd C43240 [ID: 1366] 5 \$130,000 PCCE #20 - Ridgemont - C43248 [ID: 1369] 4 \$216,000 PCCE #22 - Shannon Place [ID: 1603] 4 \$76,400 PCCE #25 - Glenwood & Redbud [ID: 1605] 4 \$560,000 WWTP - Digester Complex Improvements [ID: 1303] 4 \$4,100,000 Aldeah & Ash Storm Pipe Rehab [ID: 1868] 1 \$150,000 Aldeah & Ash Storm Pipe Rehab [ID: 1868] 1 \$150,000 Calvert Drive - C49117 [ID: 1612] 3 \$700,000 Extra Ex	21	Water Treatment Plant Upgrade - Phase 1 - WT0236 [ID: 1487]	Outside City Limits	\$32,000,000	
Henderson Brnch Sewer :Midway Sewer Ext -C43255 [ID: 1060] North Grindstone Outfall Ext. Phase III C43214 [ID: 732] North Grindstone Outfall Ext. Phase III C43214 [ID: 732] PCCE #16 - Bingham Rd & West Ridgeley Rd C43240 [ID: 1366] PCCE #20 - Ridgemont - C43248 [ID: 1369] PCCE #22 - Shannon Place [ID: 1603] PCCE #25 - Glenwood & Redbud [ID: 1605] WWTP - Digester Complex Improvements [ID: 1303] WWTP - Digester Complex Improvements [ID: 1303] Aldeah & Ash Storm Pipe Rehab [ID: 1868] Aldeah & Ash Storm Pipe Rehab [ID: 1868] Calvert Drive - C49117 [ID: 1612] Calvert Drive - C49117 [ID: 1612] Capri Estates Drainage [ID: 828] E Nifong Culvert Rehab [ID: 1869] Flat Branch System Inventory Model [ID: 1609] Flat Branch System Inventory Model [ID: 1615] Kelly Detention Retrofit C49108 [ID: 1420] Martinshire Drive [ID: 820] Mill Creek Phase 3 C49111 [ID: 1620]	Sev	ver Total Current Funding Request = \$12,066,400			
North Grindstone Outfall Ext. Phase III C43214 [ID: 732] North Grindstone Outfall Ext. Phase III C43214 [ID: 732] North Grindstone Outfall Ext. Phase III C43214 [ID: 732] PCCE #16 - Bingham Rd & West Ridgeley Rd C43240 [ID: 1366] PCCE #20 - Ridgemont - C43248 [ID: 1369] PCCE #22 - Shannon Place [ID: 1603] PCCE #22 - Shannon Place [ID: 1603] WWTP - Digester Complex Improvements [ID: 1303] NWTP - Digester Complex Improvements [ID: 1303] North Grindstone Outfall Ext. Phase III C43240 [ID: 1405] North Grindstone Outfall Ext. Phase III C43240 [ID: 1400] North Grindstone Outfall Ext. Phase III C43240 [ID: 1306] North Grindstone Outfall Ext. Phase III C43240 [ID: 1306] North Grindstone Outfall Ext. Phase III C43240 [ID: 1306] North Grindstone Outfall Ext. Phase III C43240 [ID: 1306] North Grindstone Outfall Ext. Phase III C43240 [ID: 1306] North Grindstone Outfall Ext. Phase III C43240 [ID: 1306] North Grindstone Outfall Ext. Phase III C43240 [ID: 1420] North Grindstone Outfall Ext. Phase III C43240 [ID: 1420] North Grindstone Outfall Ext. Phase III C43240 [ID: 1420] North Grindstone Outfall Ext. Phase III C43240 [ID: 1420] North Grindstone Outfall Ext. Phase III C43240 [ID: 1420] North Grindstone Outfall Ext. Phase III C43240 [ID: 1420] North Grindstone Outfall Ext. Phase III C43240 [ID: 1420] North Grindstone Outfall Ext. Phase III C43240 [ID: 1420] North Grindstone Outfall Ext. Phase III C43240 [ID: 1420] North Grindstone Outfall Ext. Phase III C43240 [ID: 1420] North Grindstone Outfal Ext. Phase III C43240 [ID: 1420] North Grindstone Outfal Ext. Phase III C43240 [ID: 1420] North Grindstone Outfal Ext. Phase III C43240 [ID: 1420] North Grindstone Outfal Ext. Phase III C43240 [ID: 1420] North Grindstone Outfal Ext. Phase III C43240 [ID: 1420] North Grindstone Outfal Ext. Phase III C43240 [ID: 1420] North Grindstone Outfal Ext. Phase III C43240 [ID: 1420] North Grindstone Outfal Ext. Phase III C43240 [ID: 1420] North Grindstone Outfal Ext. Phase III C43240 [ID: 1420] North Grindsto	1	FBRS - 4th Street - Elm to Rogers/Broadway -C43258 [ID: 1864]	1	\$3,544,000	
## PCCE #16 - Bingham Rd & West Ridgeley Rd C43240 [ID: 1366] 5 \$130,000 ## PCCE #20 - Ridgemont - C43248 [ID: 1369] 4 \$216,000 ## PCCE #22 - Shannon Place [ID: 1603] 4 \$76,400 ## PCCE #25 - Glenwood & Redbud [ID: 1605] 4 \$560,000 ## WWTP - Digester Complex Improvements [ID: 1303] 4 \$4,100,000 ## Storm Water Total Current Funding Request = \$7,980,000 ## Aldeah & Ash Storm Pipe Rehab [ID: 1868] 1 \$150,000 ## Calvert Drive - C49117 [ID: 1612] 3 \$700,000 ## Capri Estates Drainage [ID: 828] 2 \$350,000 ## E Nifong Culvert Rehab [ID: 1869] 6 \$150,000 ## Flat Branch System Inventory Model [ID: 1609] 1 \$400,000 ## Greenwood Stewart Phase 2 [ID: 1615] 4 \$1,600,000 ## Kelly Detention Retrofit C49108 [ID: 1420] 6 \$180,000 ## Martinshire Drive [ID: 820] 4 \$250,000 ## Mill Creek Phase 3 C49111 [ID: 1620] 5 \$200,000	2	Henderson Brnch Sewer :Midway Sewer Ext -C43255 [ID: 1060]	Outside City	\$2,300,000	
## SPACE #20 - Ridgemont - C43248 [ID: 1369] ## \$216,000 ## \$76,40	3	North Grindstone Outfall Ext. Phase III C43214 [ID: 732]	Outside city	\$1,140,000	
## PCCE #22 - Shannon Place [ID: 1603] ## \$76,400 ## PCCE #25 - Glenwood & Redbud [ID: 1605] ## \$560,000 ## WWTP - Digester Complex Improvements [ID: 1303] ## \$4,100,000 ## Water Total Current Funding Request = \$7,980,000 ## Aldeah & Ash Storm Pipe Rehab [ID: 1868] ## \$150,000 ## Calvert Drive - C49117 [ID: 1612] ## \$3 \$700,000 ## E Nifong Culvert Rehab [ID: 1869] ## \$350,000 ## E Nifong Culvert Rehab [ID: 1869] ## \$400,000 ## E Nifong Culvert Rehab [ID: 1609] ## \$400,000 ## Greenwood Stewart Phase 2 [ID: 1615] ## \$1,600,000 ## Kelly Detention Retrofit C49108 [ID: 1420] ## \$250,000 ## Martinshire Drive [ID: 820] ## \$250,000 ## Mill Creek Phase 3 C49111 [ID: 1620] ## \$200,000	4	PCCE #16 - Bingham Rd & West Ridgeley Rd C43240 [ID: 1366]	5	\$130,000	
7 PCCE #25 - Glenwood & Redbud [ID: 1605] 4 \$560,000 8 WWTP - Digester Complex Improvements [ID: 1303] 4 \$4,100,000 Storm Water Total Current Funding Request = \$7,980,000 1 Aldeah & Ash Storm Pipe Rehab [ID: 1868] 1 \$150,000 2 Calvert Drive - C49117 [ID: 1612] 3 \$700,000 3 Capri Estates Drainage [ID: 828] 2 \$350,000 4 E Nifong Culvert Rehab [ID: 1869] 6 \$150,000 5 Flat Branch System Inventory Model [ID: 1609] 1 \$400,000 6 Greenwood Stewart Phase 2 [ID: 1615] 4 \$1,600,000 7 Kelly Detention Retrofit C49108 [ID: 1420] 6 \$180,000 8 Martinshire Drive [ID: 820] 4 \$250,000 9 Mill Creek Phase 3 C49111 [ID: 1620] 5 \$200,000	5	PCCE #20 - Ridgemont - C43248 [ID: 1369]	4	\$216,000	
Storm Water Total Current Funding Request = \$7,980,000 Aldeah & Ash Storm Pipe Rehab [ID: 1868] 1	6	PCCE #22 - Shannon Place [ID: 1603]	4	\$76,400	
Aldeah & Ash Storm Pipe Rehab [ID: 1868] 1	7	PCCE #25 - Glenwood & Redbud [ID: 1605]	4	\$560,000	
Aldeah & Ash Storm Pipe Rehab [ID: 1868] Calvert Drive - C49117 [ID: 1612] Capri Estates Drainage [ID: 828] E Nifong Culvert Rehab [ID: 1869] Flat Branch System Inventory Model [ID: 1609] Greenwood Stewart Phase 2 [ID: 1615] Kelly Detention Retrofit C49108 [ID: 1420] Martinshire Drive [ID: 820] Mill Creek Phase 3 C49111 [ID: 1620]	8	WWTP - Digester Complex Improvements [ID: 1303]	4	\$4,100,000	
2 Calvert Drive - C49117 [ID: 1612] 3 \$700,000 3 Capri Estates Drainage [ID: 828] 2 \$350,000 4 E Nifong Culvert Rehab [ID: 1869] 6 \$150,000 5 Flat Branch System Inventory Model [ID: 1609] 1 \$400,000 6 Greenwood Stewart Phase 2 [ID: 1615] 4 \$1,600,000 7 Kelly Detention Retrofit C49108 [ID: 1420] 6 \$180,000 8 Martinshire Drive [ID: 820] 4 \$250,000 9 Mill Creek Phase 3 C49111 [ID: 1620] 5 \$200,000	Sto	m Water Total Current Funding Request = \$7,980,000			
3 Capri Estates Drainage [ID: 828] 2 \$350,000 4 E Nifong Culvert Rehab [ID: 1869] 6 \$150,000 5 Flat Branch System Inventory Model [ID: 1609] 1 \$400,000 6 Greenwood Stewart Phase 2 [ID: 1615] 4 \$1,600,000 7 Kelly Detention Retrofit C49108 [ID: 1420] 6 \$180,000 8 Martinshire Drive [ID: 820] 4 \$250,000 9 Mill Creek Phase 3 C49111 [ID: 1620] 5 \$200,000	1	Aldeah & Ash Storm Pipe Rehab [ID: 1868]	1	\$150,000	
E Nifong Culvert Rehab [ID: 1869] 6 \$150,000 Flat Branch System Inventory Model [ID: 1609] 1 \$400,000 Greenwood Stewart Phase 2 [ID: 1615] 4 \$1,600,000 Kelly Detention Retrofit C49108 [ID: 1420] 6 \$180,000 Martinshire Drive [ID: 820] 4 \$250,000 Mill Creek Phase 3 C49111 [ID: 1620] 5 \$200,000	2	Calvert Drive - C49117 [ID: 1612]	3	\$700,000	
Flat Branch System Inventory Model [ID: 1609] Greenwood Stewart Phase 2 [ID: 1615] Kelly Detention Retrofit C49108 [ID: 1420] Martinshire Drive [ID: 820] Mill Creek Phase 3 C49111 [ID: 1620] 1 \$400,000 \$11,600,000 \$180,000 \$250,000 \$200,000	3	Capri Estates Drainage [ID: 828]	2	\$350,000	
G Greenwood Stewart Phase 2 [ID: 1615] 4 \$1,600,000 Kelly Detention Retrofit C49108 [ID: 1420] 6 \$180,000 Martinshire Drive [ID: 820] 4 \$250,000 Mill Creek Phase 3 C49111 [ID: 1620] 5 \$200,000	4	E Nifong Culvert Rehab [ID: 1869]	6	\$150,000	
7 Kelly Detention Retrofit C49108 [ID: 1420] 6 \$180,000 3 Martinshire Drive [ID: 820] 4 \$250,000 9 Mill Creek Phase 3 C49111 [ID: 1620] 5 \$200,000	5	Flat Branch System Inventory Model [ID: 1609]	1	\$400,000	
3 Martinshire Drive [ID: 820] 4 \$250,000 9 Mill Creek Phase 3 C49111 [ID: 1620] 5 \$200,000	6	Greenwood Stewart Phase 2 [ID: 1615]	4	\$1,600,000	
9 Mill Creek Phase 3 C49111 [ID: 1620] 5 \$200,000	7	Kelly Detention Retrofit C49108 [ID: 1420]	6	\$180,000	
	8	Martinshire Drive [ID: 820]	4	\$250,000	
10 Rockhill Rd [ID: 873] 6 \$550,000	9	Mill Creek Phase 3 C49111 [ID: 1620]	5		
	10	Rockhill Rd [ID: 873]	6	\$550,000	



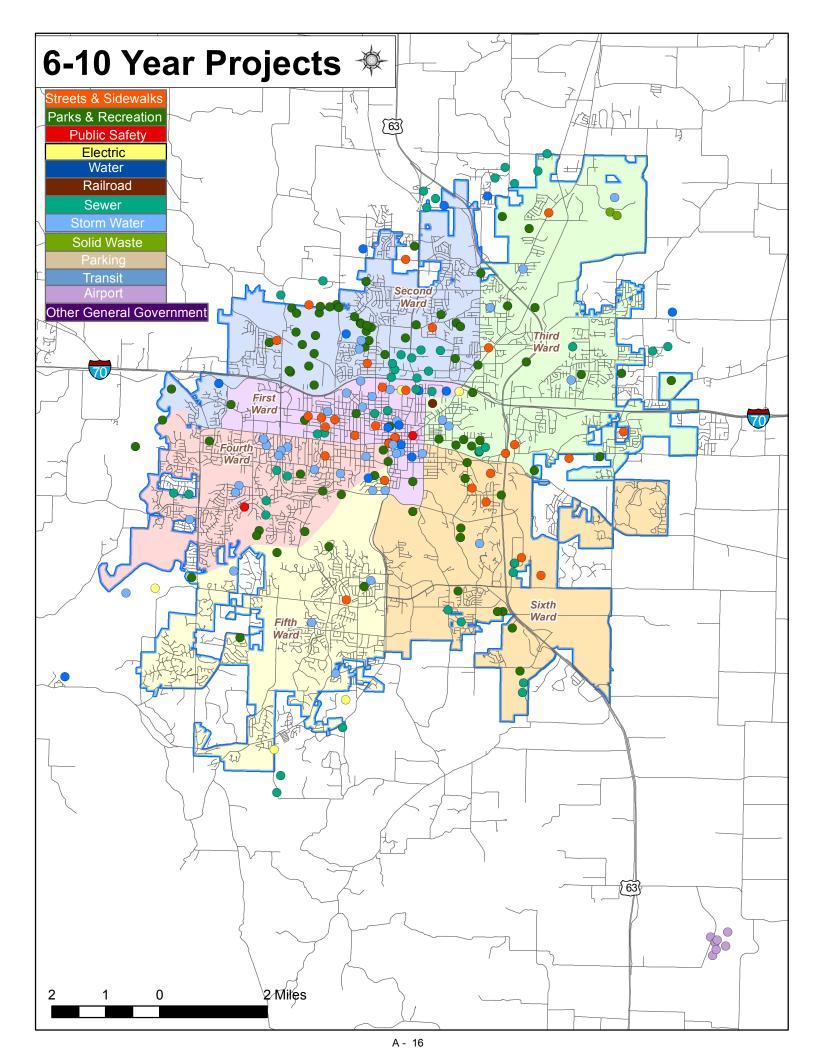
Project Name	Ward	Current Funding Request		
Storm Water Total Current Funding Request = \$7,980,000		·		
11 Rollins Rd at Rock Creek [ID: 1364]	4	\$500,000		
12 Stormwater Master Plan [ID: 1039]	NA	\$400,000		
13 Vandiver/Sylvan Storm Drainage [ID: 826]	3	\$2,450,000		
14 West Blvd & Stadium Storm Pipe Rehab [ID: 1870]	4	\$100,000		
Solid Waste Total Current Funding Request = \$6,200,000				
1 Disposal Cell #6 [ID: 1522]	3	\$4,300,000		
2 Landfill Expansion Permitting [ID: 1585]	3	\$600,000		
Material Recovery Facility Phase 1 - C48055 [ID: 884]	3	\$1,300,000		
Parking Total Current Funding Request = \$950,000				
1 6th and Cherry Major Maintenance [ID: 1785]	1	\$300,000		
2 Automated payment for 10th & Cherry Garage [ID: 1874]	1	\$200,000		
Automated Payment for 6th & Cherry Garage [ID: 1873]	1	\$200,000		
4 Automated Payment for Plaza Garage [ID: 1784]	1	\$250,000		
Airport Total Current Funding Request = \$27,170,692				
1 1,500 ARFF Truck [ID: 1719]	Airport	\$682,500		
2 ARFF Relocation/Expansion - 90% eligible (FAA) [ID: 933]	Airport	\$960,903		
Runway 2-20 Intrsctns Reconst 90%FAA C44107 [ID: 960]	Airport	\$6,402,807		
4 T/W B2 & C Design and Construction [ID: 1725]	Airport	\$966,638		
5 Upgrade Crosswind Runway 13-31, phases 2-4 [ID: 1792]	Airport	\$18,157,844		



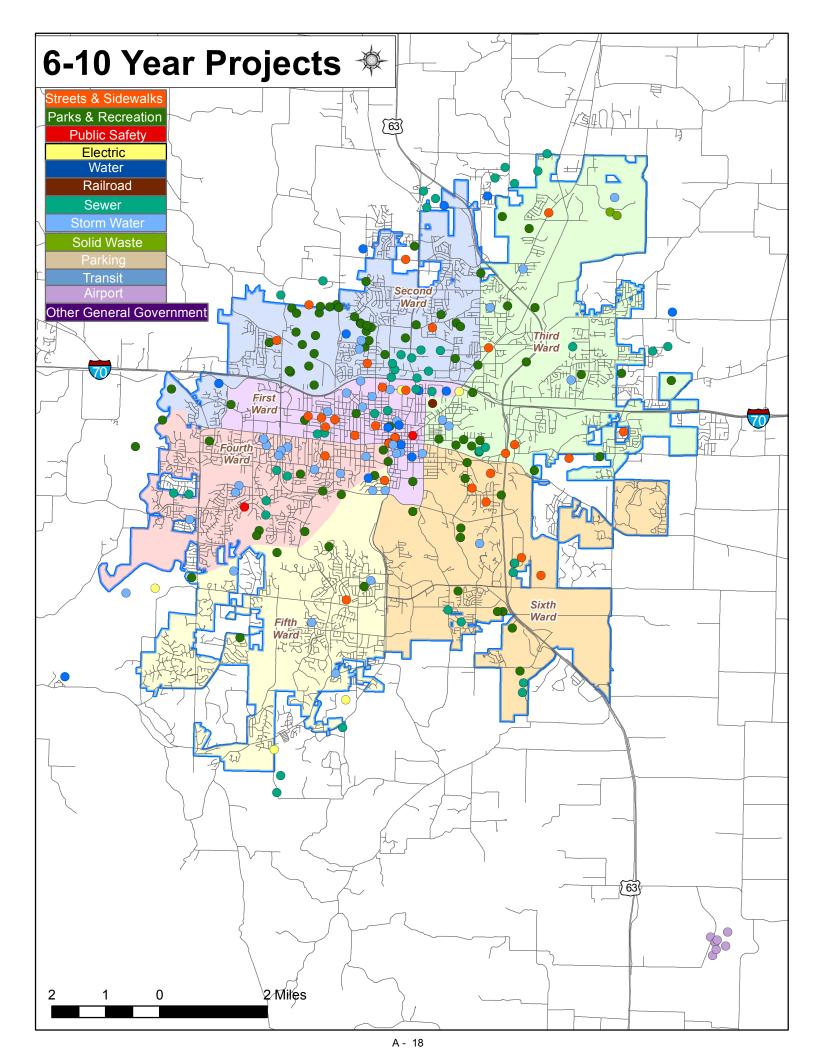
	# of Projects	Current Funding Request
Streets	10	\$70,431,774
Sidewalks	9	\$3,368,000
Major Maintenance	2	\$4,076,000
Public Safety	8	\$13,353,000
Parks	56	\$25,827,000
Greenbelt/Trails	17	\$24,580,000
	102	\$141,635,774



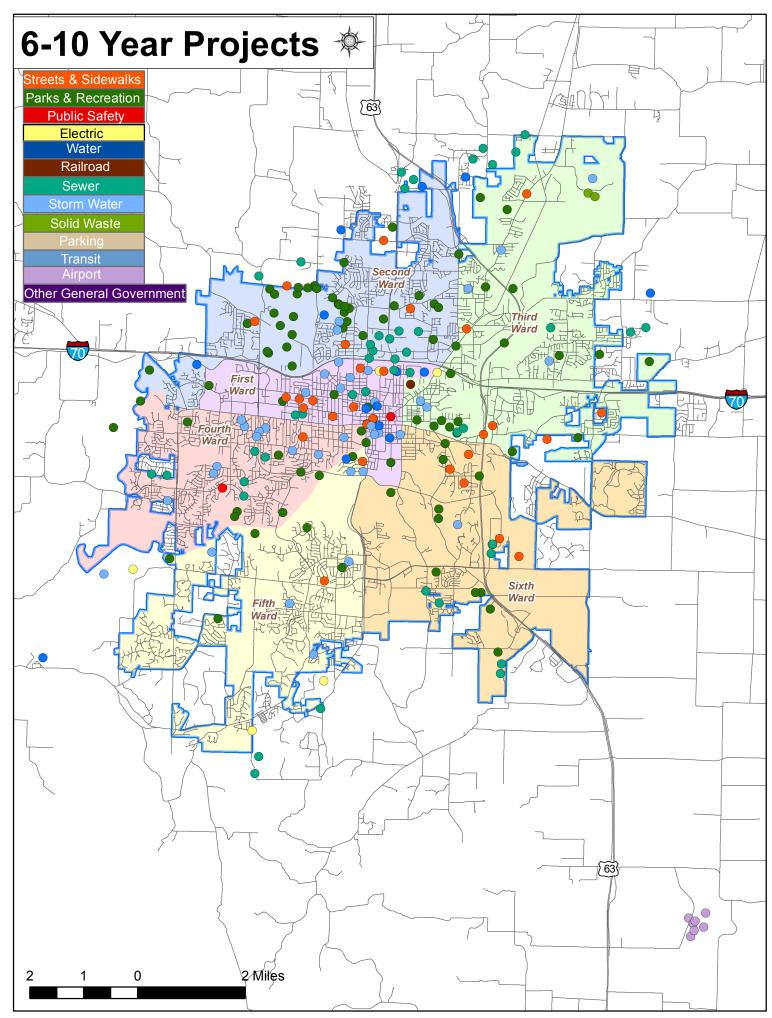
	# of Projects	Current Funding Request
Electric	5	\$17,200,000
Water	14	\$24,623,900
Transit	1	\$100,000
Sewer	19	\$23,698,955
Parking	3	\$18,900,000
Railroad	1	\$200,000
Solid Waste	2	\$2,750,000
Storm Water	33	\$17,034,000
Airport	8	\$32,618,270
	86	\$137,125,125




	Project Name	Ward	Current Funding Request	
Stre	ets, Sidewalks and Major Maintenance - Streets Total Current Fu	nding Request = \$70,431,7	74	
1	Ash Street 4-Way Stop Removal [ID: 1525]	1	\$2,200,000	
2	Broadway - Garth Ave to West Blvd - C00396 [ID: 1015]	1 & 4	\$5,708,454	
3	Grace Ln Richland to Stadium Extension [ID: 1535]	3	\$3,200,000	
4	Keene St & St. Charles Rd Intersection Improvement [ID: 1747]	3	\$600,000	
5	Maguire/Warren to New Haven - C00436 [ID: 1127]	6	\$3,898,320	
6	Nifong -Providence to Forum 4 Lane [ID: 97]	5	\$10,600,000	
7	Northland Drive - Blue Ridge to Parker [ID: 1588]	2	\$3,775,000	
8	Stadium Extension East to I-70. C00408 [ID: 207]	3, 6	\$39,800,000	
9	Waco Rd at Brn Station Intersect (incl. roadC00435 [ID: 1189]	3	\$200,000	
10	West Boulevard & Stewart Roundabout [ID: 1524]	4	\$450,000	
Stre	ets, Sidewalks and Major Maintenance - Sidewalks Total Current	Funding Request = \$3,368	,000	
1	Audubon Dr Sdwlk-Shepard Blvd-N Azalea [ID: 228]	6	\$152,000	
2	Broadway & 5th Sdwlk-Intrsctn Imprvmts [ID: 33]	1	\$375,000	
3	Bus Loop 70 Sdwlk- Garth Av-Providence [ID: 212]	1	\$325,000	
4	Bus Loop 70 Sdwlk-Providence to Rangeline [ID: 213]	1	\$410,000	
5	Hominy Trail Connection [ID: 1745]	6	\$180,000	
6	Oakland Sidewalk: Vandiver north to exist. sdwlk [ID: 1394]	3	\$300,000	
7	Primrose Drive Sidewalk [ID: 1697]	2	\$615,000	
8	Shepard Blvd Sdwlk - Old 63 to Danforth [ID: 227]	6	\$111,000	
9	West Boulevard Sidewalk: Ash St. to Worley St. [ID: 1393]	1	\$900,000	
Stre	ets, Sidewalks and Major Maintenance - Major Maintenance Total	Current Funding Request	= \$4 076 000	
1	MM-Curtis - Burnam to Kentucky [ID: 1781]	1	\$126,000	
2	MM-Garth Avenue: BL 70 to Thurman [ID: 1316]	1 & 2	\$3,950,000	
			40,000,000	
	ks and Recreation - Parks Projects Total Current Funding Reques		.	
1	Albert-Oakland Park: Enclose Pool w/Air Structure [ID: 1221]	2	\$125,000	
2	Albert-Oakland Park: Tennis/Pickleball courts [ID: 1381]	2	\$400,000	
3	American Legion Park: Shelter, RR, Playground [ID: 1216]	3	\$375,000	
4	Aquatic Facility [ID: 428]	6	\$4,000,000	
5	ARC Gym/Fitness Expansion [ID: 297]	1	\$2,800,000	
6	Atkins: Park Development-Future phases [ID: 317]	3	\$3,553,000	
7	Boxer Park Development [ID: 1667]	2	\$60,000	
8	Cosmo Rec Area: Northeast Quarry Area [ID: 1673]	2	\$770,000	
9	Cosmo Rec Area: Park Management Center Imprvmnt [ID: 457]	2	\$350,000	
10	Cosmo Rec Area: Park Mgmnt Center: Rpl Fab Shop [ID: 1677]	2	\$850,000	
11	Cosmo Rec Area: RC Track Improvements [ID: 1219]	2	\$75,000 \$750,000	
12	Cosmo Rec Area: Skate Park Expansion [ID: 1687]	2	\$750,000	
13	Cosmo Rec Area: Skate Park/Roller Hockey Lights [ID: 310]	2	\$150,000	
14	Cosmo Rec Area: Soccer Field/Concession Imprv [ID: 283]	2	\$295,000	
15	Cosmo Rec Area: Tennis Court Lights & Shelter [ID: 1688]	2	\$263,000	
16	Cosmo Rec Area: Tennis Court Resurfacing [ID: 1824]	2	\$100,000 \$4,308,000	
17	Douglass Park: Multipurpose Building [ID: 1682]	1	\$1,298,000	
18	Forum Nature Area: Park & Dog Park Improvements [ID: 1670]	5	\$30,500 \$53,000	
19	Garth Nature Area: Park & Dog Park Improvements [ID: 1670]	2	\$53,000 \$30,000	
20	Grasslands Park Improvements [ID: 1681]	5	\$30,000 \$150,000	
21	Jay Dix Station - Phase II [ID: 1828]	5	\$150,000 \$150,000	
22	Kiwanis Park Improvments [ID: 322]	4	\$150,000 \$135,000	
23	Kyd Park Development [ID: 1829]	2	\$125,000 \$256,000	
24 25	Lions-Stephens Park Improvements [ID: 1264] LOW Aquatic Facility Improvements [ID: 1680]	Outside City limits	\$256,000 \$454,000	
20	LOVY Aquatic Facility Improvements [ID. 1000]	Outside City IIIIIIIS	φ 404 ,000	




	Project Name	Ward	Current Funding Request	
_			Request	
Par	ks and Recreation - Parks Projects Total Current Funding Request	= \$25,827,000		
26	Magnolia Falls Neighborhood Park Development [ID: 1819]	5	\$150,000	
27	McKee St Park Improvements [ID: 1672]	3	\$75,500	
28	MLK Memorial & Battle Garden Improvements [ID: 1679]	4	\$121,000	
29	Neighborhood Park Dev - Priority 2 (TBD) [ID: 1818]	TBD	\$150,000	
30	Nifong Park Improvements [ID: 326]	6	\$779,500	
31	Nifong Park: Covered Tractor & Implement Structure [ID: 1671]	6	\$250,000	
32	Norma Sutherland Smith Park: Phase II [ID: 1815]	3	\$250,000	
33	Oakwood Hills Park Improvements [ID: 1675]	5	\$144,000	
34	Playground Equip Replacement [ID: 426]	Citywide	\$500,000	
35	Proctor Park Improvements [ID: 327]	2	\$105,000	
36	Racquetball Courts: Outdoor [ID: 1685]	TBD	\$45,000	
37	Rock Bridge Park Improvements [ID: 1657]	5	\$115,000	
38	Rock Quarry Park: Building Improvements [ID: 308]	6	\$375,000	
39	Rothwell Park Improvements [ID: 1655]	4	\$95,000	
40	Shepard Park Improvements [ID: 1654]	6	\$80,000	
41	Smiley Lane Park Improvements [ID: 1652]	2	\$45,000	
42	Smithton Park Improvements [ID: 1651]	1	\$98,000	
43	Stephens Lake Park: Botanical Garden Imprv [ID: 1642]	3	\$140,000	
44	Stephens Lake Park: E. Walnut Development [ID: 313]	3	\$450,000	
45	Stephens Lake Park: Lake & Sprayground Improvemnt [ID: 1644]	3	\$190,000	
46	Stephens Lake Park: Playground Improvements [ID: 1643]	3	\$150,000	
47	Stephens Lake Park: Southeast Trailhead Improvemnt [ID: 1647]	3	\$175,000	
48	Strawn Rd Property Phase II [ID: 1637]	4	\$250,000	
49	Synthetic Turf - Athletic Field [ID: 1827]	TBD	\$800,000	
50	Tennis Courts: Enclose 4 cts with Air Structure [ID: 1664]	TBD	\$400,000	
51	Twin Lakes Rec Area: Aquatic Facility-Pool [ID: 1635]	4	\$1,500,000	
52	Twin Lakes Rec Area: Lake & Misc Park Improvements [ID: 1636]	4	\$411,500	
53	Valleyview Park Improvements [ID: 1640]	2	\$130,000	
54	Waters-Moss Develop Phase II: Waters & Jones Bldgs [ID: 1632]	6	\$250,000	
55	Westwinds Park Improvements [ID: 1639]	4	\$75,000	
56	Worley St Park Improvement [ID: 1633]	1	\$65,000	
Par	ks and Recreation - Greenbelt/Trails Total Current Funding Reques	t = \$24,580,000		
1	Bear Cr Trail renovation-Creasy to Skatepk [ID: 1098]	2	\$1,075,000	
2	Bear Creek Trail: CCRA to Blackfoot Rd. [ID: 1659]	2	\$500,000	
3	Bear Creek Trail: Lange to Fairgrounds [ID: 437]	2,3	\$2,600,000	
4	COLT RR Trail ph 1: Columbia College to Vandiver [ID: 1273]	3	\$3,000,000	
5	Cosmo Park Bear Creek Boardwalk Renovation [ID: 378]	2	\$125,000	
6	Cow Branch: Providence to Auburn Hlls [ID: 448]	2	\$1,820,000	
7	Hinkson Cr Trail: Old 63 to East Campus Connector [ID: 1298]	6	\$1,740,000	
8	Hinkson Creek Trail: Stephens to Vandiver Pedway [ID: 1188]	3	\$2,700,000	
9	Hinkson Creek Trail: Vandiver pedway to Colt RR [ID: 1661]	3	\$1,300,000	
10	Hominy Creek Trail: Old 63 to Green Valley [ID: 1660]	6	\$800,000	
11	MKT Bridge Replacement: #10 [ID: 1816]	4 & 5	\$320,000	
12	MKT Providence Rd boardwalk replacement [ID: 1668]	1	\$200,000	
13	MKT Trail: New Restroom at Flat Branch Park [ID: 1669]	1	\$200,000	
14	N Fork Grindstone Trail: Confluence to Eastport Pk [ID: 433]	6,3	\$2,700,000	
15	Perche Creek Trail ph 3: Broadway to I-70 [ID: 1663]	2,4	\$2,600,000	
16	Perche Crk Trail Ph 2: Gillespie to Broadway [ID: 1285]	4	\$2,800,000	
17	Trail restroom: location TBD [ID: 1648]	TBD	\$100,000	
Public Safety - Police Total Current Funding Request = \$3,000,000				
		4	\$3,000,000	
1	Police Headquarters Building [ID: 1192]	1	\$3,000,000	



	Project Name	Ward	Current Funding Request	
Puk	olic Safety - Fire Total Current Funding Request = \$10,353,000			
1 2 3 4 5	Remodel Admin. & Meeting/Conf. Room [ID: 1795] Replace 2006 Quint (14 years old) [ID: 1407] Replace 2006 Quint (15 years old) [ID: 1408] Replace 2009 Quint (10 years old) [ID: 1404] Replace 2009 Quint (11 years old) [ID: 1406]	1	\$1,500,000 \$1,100,000 \$1,150,000 \$1,250,000 \$1,200,000	
6 7	Replace 2010 Quint [ID: 1801] Replace/Remodel Fire Station 6 [ID: 1409]	4	\$1,153,000 \$3,000,000	
	ctric Total Current Funding Request = \$17,200,000	·	ψο,ουο,ουο	
		F. R. Oudaida Citu	Ф 7 ГО 000	
1 2 3 4 5	Brushwood Lake Road Loop Closure - EL0185 [ID: 1602] Business Loop 70 - Phase 5 Undergrounding - EL0140 [ID: 689] Business Loop 70 - Phase 6 Undergrounding - EL0141 [ID: 690] McBaine Substation Upgrades - EL0196 [ID: 1840] Mill Creek & McBaine Interconnection - EL0195 [ID: 1839]	5 & Outside City 1 & 3 1 & 3	\$750,000 \$2,450,000 \$1,500,000 \$2,500,000 \$10,000,000	
Wat	ter Total Current Funding Request = \$24,623,900			
1 2 3 4	16" Main - Barberry to Worley - 4,300 FT - WT0244 [ID: 1495] 16" Transmission Main to Prathersville Tank-WT0242 [ID: 1493] 2MG Elevated Storage - Prathersville - WT0243 [ID: 1494] Bingham Road - Phase II - WT0254 [ID: 1505]	1 & 2 1 & 2 2 5	\$1,400,000 \$9,500,000 \$7,700,000 \$270,000	
5 6 7	Bus Loop - Phase 5 - 3,800' Main Replace - WT0199 [ID: 721] Bus Loop - Phase 6A - 3,200' Main Replace - WT0200 [ID: 722] Convert Constant Speed Pumps to Variable WT0145 [ID: 644]	1 3 System-Wide	\$1,322,000 \$1,158,000 \$880,000	
8 9 10 11	DT: Locust: 6th to 8th Main Upgrade - WT0175 [ID: 695] DT: Waugh St: Locust to Paquin Main Upgrade WT0180 [ID: 700] Gregory Heights District Replacement - WT0255 [ID: 1506] Mexco Grvl Rd: Manchester-Billy Jean Mn Rpl WT0179 [ID: 699]	1 1 Outside City Limits Outside City	\$118,000 \$133,400 \$325,000 \$95,000	
12 13 14	NC: 5th St: Ash-Hickman Main Upgade WT0183 [ID: 704] NC: Park Av: Providence-8th St Main Upg WT0182 [ID: 703] Proctor Dr - Bear Creak to Creasy Springs-WT0257 [ID: 1508]	1 1 2	\$323,000 \$407,000 \$992,500	
Rai	Iroad Total Current Funding Request = \$200,000			
1	Heuchan Siding - ER0026 [ID: 625]	3	\$200,000	
Sev	ver Total Current Funding Request = \$23,698,955			
1 2 3 4	B-8 Relief Sewer - Rangeline & Vandiver [ID: 794] B-9 Relief Sewer - Garth & Vandiver [ID: 795] C-5 Trunk Relief Swr-Rock Quarry:Nifong-Zoe [ID: 802] Cow Branch Outfall [ID: 725]	1, 2 & 3 2 6 Outside City	\$1,600,000 \$600,000 \$250,000 \$2,850,000	
5 6 7 8	Gans Creek Pump Station Upgrade [ID: 1196] Haystack Acres Pump Station Interceptor C43230 [ID: 1304] Hominy Branch Outfall Ext:LOW Rd-Mxco Grvl [ID: 727] Little Bonne Femme Regional Pump Station [ID: 729]	6 Outside City Outside City Not in City	\$2,200,000 \$545,955 \$2,100,000 \$7,750,000	
9 10 11 12	Lower Southwest Outfall Relief Sewer [ID: 798] M-2 Interceptor Relief -Merideth Branch Crk [ID: 796] Prathersville Area Sewer District [ID: 1527] Sewer District #171 - Crites Lane [ID: 1361]	4 4 Outside City 3	\$700,000 \$390,000 \$325,000 \$73,000	
13 14 15	Sewer District - Hillcreek Road [ID: 1370] Sexton Road Relief Sewer [ID: 1326] Southwest Trunk #2 Relief Sewer [ID: 799]	5 1 4	\$430,000 \$2,200,000 \$700,000	
16 17 18	Stephens Park Sewer Relocation [ID: 747] Upper Bear Creek Sewer Replacement [ID: 1529] Upper Southwest Outfall Relief [ID: 800]	3 3 1	\$90,000 \$520,000 \$275,000	



Sewer Total Current Funding Request = \$23,698,955 19 Woodstock MHP WWTP Interceptor [ID: 1526] 6 \$100,000 Storm Water Total Current Funding Request = \$17,034,000 1 Alan Lane [ID: 870] 3 \$240,000 2 Bourn Avenue [ID: 1623] 4 \$650,000 3 Braemore Drainage [ID: 817] 4 \$275,000 4 Bray/Longwell Drainage [ID: 818] 4 \$250,000 5 East Downtown [ID: 1613] 1 \$1,500,000 6 East Point Storm Water Study [ID: 1872] 6 \$50,000 7 English/Subella/Jake Drainage [ID: 829] 4 \$180,000 8 Garth-Jewell [ID: 1617] 1 \$250,000 9 Gillespie Bridge Road [ID: 1628] 5 \$600,000 10 Grasslands-Brandon Drainage [ID: 830] 4 \$1,100,000 11 Greenwood South [ID: 1631] 4 \$200,000 12 Hickman & 6th & 7th [ID: 1618] 1 \$950,000 13 Hinkson Avenue [ID: 1206] 3 \$300,000 14 Leawood Subdivision [ID: 1627] 4 \$1,775,000 15 Mary Jane Jamesdale [ID: 1619] 3 \$150,000
Storm Water Total Current Funding Request = \$17,034,000 1 Alan Lane [ID: 870] 3 \$240,000 2 Bourn Avenue [ID: 1623] 4 \$650,000 3 Braemore Drainage [ID: 817] 4 \$275,000 4 Bray/Longwell Drainage [ID: 818] 4 \$250,000 5 East Downtown [ID: 1613] 1 \$1,500,000 6 East Point Storm Water Study [ID: 1872] 6 \$50,000 7 English/Subella/Jake Drainage [ID: 829] 4 \$180,000 8 Garth-Jewell [ID: 1617] 1 \$250,000 9 Gillespie Bridge Road [ID: 1628] 5 \$600,000 10 Grasslands-Brandon Drainage [ID: 830] 4 \$1,100,000 11 Greenwood South [ID: 1631] 4 \$200,000 12 Hickman & 6th & 7th [ID: 1618] 1 \$950,000 13 Hinkson Avenue [ID: 1627] 4 \$1,775,000
1 Alan Lane [ID: 870] 3 \$240,000 2 Bourn Avenue [ID: 1623] 4 \$650,000 3 Braemore Drainage [ID: 817] 4 \$275,000 4 Bray/Longwell Drainage [ID: 818] 4 \$250,000 5 East Downtown [ID: 1613] 1 \$1,500,000 6 East Point Storm Water Study [ID: 1872] 6 \$50,000 7 English/Subella/Jake Drainage [ID: 829] 4 \$180,000 8 Garth-Jewell [ID: 1617] 1 \$250,000 9 Gillespie Bridge Road [ID: 1628] 5 \$600,000 10 Grasslands-Brandon Drainage [ID: 830] 4 \$1,100,000 11 Greenwood South [ID: 1631] 4 \$200,000 12 Hickman & 6th & 7th [ID: 1618] 1 \$950,000 13 Hinkson Avenue [ID: 1206] 3 \$300,000 14 Leawood Subdivision [ID: 1627] 4 \$1,775,000
2 Bourn Avenue [ID: 1623] 4 \$650,000 3 Braemore Drainage [ID: 817] 4 \$275,000 4 Bray/Longwell Drainage [ID: 818] 4 \$250,000 5 East Downtown [ID: 1613] 1 \$1,500,000 6 East Point Storm Water Study [ID: 1872] 6 \$50,000 7 English/Subella/Jake Drainage [ID: 829] 4 \$180,000 8 Garth-Jewell [ID: 1617] 1 \$250,000 9 Gillespie Bridge Road [ID: 1628] 5 \$600,000 10 Grasslands-Brandon Drainage [ID: 830] 4 \$1,100,000 11 Greenwood South [ID: 1631] 4 \$200,000 12 Hickman & 6th & 7th [ID: 1618] 1 \$950,000 13 Hinkson Avenue [ID: 1206] 3 \$300,000 14 Leawood Subdivision [ID: 1627] 4 \$1,775,000
2 Bourn Avenue [ID: 1623] 4 \$650,000 3 Braemore Drainage [ID: 817] 4 \$275,000 4 Bray/Longwell Drainage [ID: 818] 4 \$250,000 5 East Downtown [ID: 1613] 1 \$1,500,000 6 East Point Storm Water Study [ID: 1872] 6 \$50,000 7 English/Subella/Jake Drainage [ID: 829] 4 \$180,000 8 Garth-Jewell [ID: 1617] 1 \$250,000 9 Gillespie Bridge Road [ID: 1628] 5 \$600,000 10 Grasslands-Brandon Drainage [ID: 830] 4 \$1,100,000 11 Greenwood South [ID: 1631] 4 \$200,000 12 Hickman & 6th & 7th [ID: 1618] 1 \$950,000 13 Hinkson Avenue [ID: 1206] 3 \$300,000 14 Leawood Subdivision [ID: 1627] 4 \$1,775,000
3 Braemore Drainage [ID: 817] 4 \$275,000 4 Bray/Longwell Drainage [ID: 818] 4 \$250,000 5 East Downtown [ID: 1613] 1 \$1,500,000 6 East Point Storm Water Study [ID: 1872] 6 \$50,000 7 English/Subella/Jake Drainage [ID: 829] 4 \$180,000 8 Garth-Jewell [ID: 1617] 1 \$250,000 9 Gillespie Bridge Road [ID: 1628] 5 \$600,000 10 Grasslands-Brandon Drainage [ID: 830] 4 \$1,100,000 11 Greenwood South [ID: 1631] 4 \$200,000 12 Hickman & 6th & 7th [ID: 1618] 1 \$950,000 13 Hinkson Avenue [ID: 1206] 3 \$300,000 14 Leawood Subdivision [ID: 1627] 4 \$1,775,000
5 East Downtown [ID: 1613] 1 \$1,500,000 6 East Point Storm Water Study [ID: 1872] 6 \$50,000 7 English/Subella/Jake Drainage [ID: 829] 4 \$180,000 8 Garth-Jewell [ID: 1617] 1 \$250,000 9 Gillespie Bridge Road [ID: 1628] 5 \$600,000 10 Grasslands-Brandon Drainage [ID: 830] 4 \$1,100,000 11 Greenwood South [ID: 1631] 4 \$200,000 12 Hickman & 6th & 7th [ID: 1618] 1 \$950,000 13 Hinkson Avenue [ID: 1206] 3 \$300,000 14 Leawood Subdivision [ID: 1627] 4 \$1,775,000
6 East Point Storm Water Study [ID: 1872] 6 \$50,000 7 English/Subella/Jake Drainage [ID: 829] 4 \$180,000 8 Garth-Jewell [ID: 1617] 1 \$250,000 9 Gillespie Bridge Road [ID: 1628] 5 \$600,000 10 Grasslands-Brandon Drainage [ID: 830] 4 \$1,100,000 11 Greenwood South [ID: 1631] 4 \$200,000 12 Hickman & 6th & 7th [ID: 1618] 1 \$950,000 13 Hinkson Avenue [ID: 1206] 3 \$300,000 14 Leawood Subdivision [ID: 1627] 4 \$1,775,000
7 English/Subella/Jake Drainage [ID: 829] 4 \$180,000 8 Garth-Jewell [ID: 1617] 1 \$250,000 9 Gillespie Bridge Road [ID: 1628] 5 \$600,000 10 Grasslands-Brandon Drainage [ID: 830] 4 \$1,100,000 11 Greenwood South [ID: 1631] 4 \$200,000 12 Hickman & 6th & 7th [ID: 1618] 1 \$950,000 13 Hinkson Avenue [ID: 1206] 3 \$300,000 14 Leawood Subdivision [ID: 1627] 4 \$1,775,000
7 English/Subella/Jake Drainage [ID: 829] 4 \$180,000 8 Garth-Jewell [ID: 1617] 1 \$250,000 9 Gillespie Bridge Road [ID: 1628] 5 \$600,000 10 Grasslands-Brandon Drainage [ID: 830] 4 \$1,100,000 11 Greenwood South [ID: 1631] 4 \$200,000 12 Hickman & 6th & 7th [ID: 1618] 1 \$950,000 13 Hinkson Avenue [ID: 1206] 3 \$300,000 14 Leawood Subdivision [ID: 1627] 4 \$1,775,000
9 Gillespie Bridge Road [ID: 1628] 5 \$600,000 10 Grasslands-Brandon Drainage [ID: 830] 4 \$1,100,000 11 Greenwood South [ID: 1631] 4 \$200,000 12 Hickman & 6th & 7th [ID: 1618] 1 \$950,000 13 Hinkson Avenue [ID: 1206] 3 \$300,000 14 Leawood Subdivision [ID: 1627] 4 \$1,775,000
9 Gillespie Bridge Road [ID: 1628] 5 \$600,000 10 Grasslands-Brandon Drainage [ID: 830] 4 \$1,100,000 11 Greenwood South [ID: 1631] 4 \$200,000 12 Hickman & 6th & 7th [ID: 1618] 1 \$950,000 13 Hinkson Avenue [ID: 1206] 3 \$300,000 14 Leawood Subdivision [ID: 1627] 4 \$1,775,000
10 Grasslands-Brandon Drainage [ID: 830] 4 \$1,100,000 11 Greenwood South [ID: 1631] 4 \$200,000 12 Hickman & 6th & 7th [ID: 1618] 1 \$950,000 13 Hinkson Avenue [ID: 1206] 3 \$300,000 14 Leawood Subdivision [ID: 1627] 4 \$1,775,000
11 Greenwood South [ID: 1631] 4 \$200,000 12 Hickman & 6th & 7th [ID: 1618] 1 \$950,000 13 Hinkson Avenue [ID: 1206] 3 \$300,000 14 Leawood Subdivision [ID: 1627] 4 \$1,775,000
12 Hickman & 6th & 7th [ID: 1618] 1 \$950,000 13 Hinkson Avenue [ID: 1206] 3 \$300,000 14 Leawood Subdivision [ID: 1627] 4 \$1,775,000
13 Hinkson Avenue [ID: 1206] 3 \$300,000 14 Leawood Subdivision [ID: 1627] 4 \$1,775,000
14 Leawood Subdivision [ID: 1627] 4 \$1,775,000
······································
16 Mill Creek Detention Retrofits [ID: 1625] 5 \$300,000
17 Mitigation Bank Program [ID: 1866] 1, 2, 3, 4, 5, 6 \$1,000,000
18 Nebraska Avenue [ID: 1616] 1 \$350,000
19 Old Plank Storm Drainage - South Side [ID: 833] 5 \$162,000
20 Parkade Blvd and Plaza [ID: 1630] 1 \$350,000
21 Proctor Drive [ID: 871] 2 \$600,000
22 Rockingham - E. Briarwood [ID: 1626] 4 \$550,000
23 Rollins/Cowan/Ridge Drainage [ID: 872] 4 \$170,000
24 Royal Lytham - Fallwood C49090 [ID: 815] 5 \$376,500
25 Seventh and Locust [ID: 1374] 1 \$1,200,000
26 Sexton Road at Jackson [ID: 824] 1 \$315,000
27 Sexton/McBaine Drainage [ID: 825] 1 \$265,500
28 Sixth & Elm Storm Drain Replacement C49109 [ID: 1532] 1 \$700,000
29 Stewart Park Drainage [ID: 835] 1 \$100,000
30 Wayne Road [ID: 837] 1 \$75,000
31 West Briarwood [ID: 1624] 4 \$250,000
32 Woodland-Northridge Drainage [ID: 838] 3 \$400,000
33 Worley Again East [ID: 1629] 1 \$1,400,000
Solid Waste Total Current Funding Request = \$2,750,000
1 Household Hazardous Waste Building [ID: 882] 3 \$350,000
2 Material Recovery Facility Expansion Phase 2 [ID: 1551] 3 \$2,400,000
Parking Total Current Funding Request = \$18,900,000
1 Automated Payment for 5th & Walnut Garage [ID: 1875] 1 \$200,000
2 Automated Payment for 8th & Cherry garage [ID: 1876] 1 \$200,000
3 Downtown Parking Garage [ID: 1830] 1 \$18,500,000
Transit Total Current Funding Request = \$100,000
1 Bus Priority-Traffic Signal System C47046 [ID: 1354] Citywide \$100,000
Airport Total Current Funding Request = \$32,618,270
1 Apron Rehab: Area 2, South Apron & North area 1 [ID: 1723] Airport \$1,189,699
2 Apron Rehab: Area 3, Between TW A2 & A3 [ID: 1724] Airport \$3,061,206
3 Apron Rehabilitation: Area 1, South Apron [ID: 1722] Airport \$2,781,023



	Current Funding		
Project Name	Ward	Request	
Airport Total Current Funding Request = \$32,618,270			
4 New Airport Terminal C44111 [ID: 1557]	Airport	\$20,055,801	
5 Parking Expansion [ID: 941]	Airport	\$207,933	
Runway 2-20 Isolated Pavement Remediations [ID: 1720]	Airport	\$3,312,809	
SRE Equiq:Runway Tow Broom & Tow De-icer C44099 [ID: 1256]	Airport	\$941,453	
T/W A5: New Connector [ID: 1721]	Airport	\$1,068,346	
406 Projects		\$521,119,139	

This Page Intentionally Left Blank

Transportation Capital Projects

Planning

Long term capital planning for Transportation needs takes place for three categories of capital projects: streets, sidewalks and major maintenance. City staff, primarily in the Public Works and Community Development Departments, work with a number of committees to develop comprehensive plans for the City's long term capital transportation plan. In addition, staff has identified "annual needs" to provide funding for projects that are desirable or necessary to complete because they meet needs identified in a master plan, but the specific project may not be identified at this point in time.

The long term capital plan for streets is determined through the CATSO Major Roadway Plan and the 2040 Long Range Transportation Plan. This plan is used to identify the major roadway classifications in the Columbia metro area. Recommended changes to the plan go though a Policy committee, Technical committee and a public hearing process before being approved. Individual projects are identified from anticipated development patterns, current development and annexations. Smaller street projects are identified from problems with street flooding, utility upgrades, and bringing older streets up to today's standards.

These projects start with an Interested Parties meeting that include adjacent property owners, businesses, home owners associations and the like; followed by a Public Hearing before the City Council about the details of the project; an ordinance to acquire easements; and a bid call ordinance.

The long term capital plan for sidewalks are determined by the 2040 Long Range Transportation Plan, Sidewalk Master Plan, Bicycle Master Plan and the report on Walkable Columbia. Individual projects are identified from discussions with the Bicycle/Pedestrian Commission, neighborhoods, homeowners associations, citizens, and by the City Council. The public involvement process follows the same process as mentioned in the street portion above.

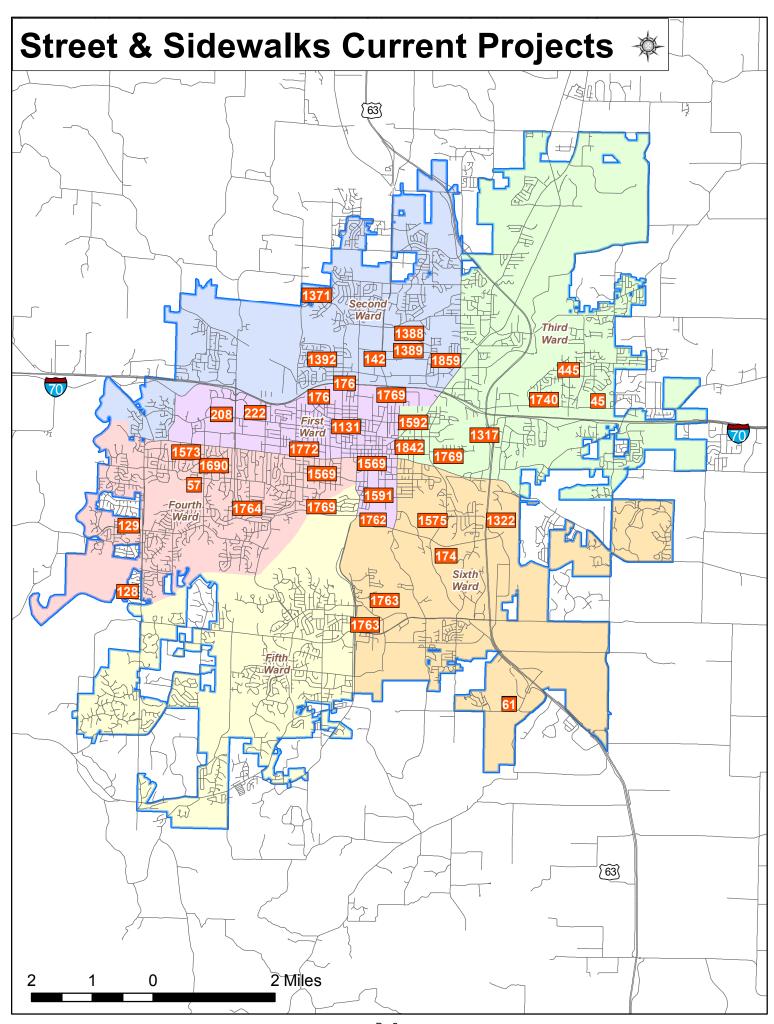
Funding

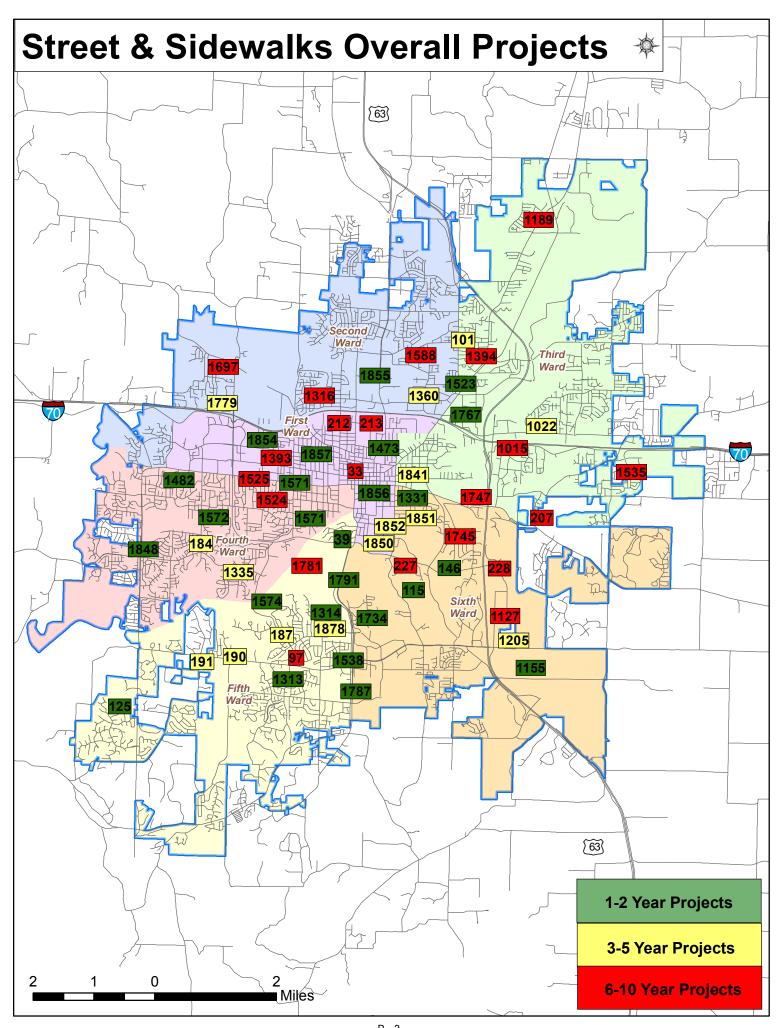
The city utilizes a variety of funding sources to meet its capital improvement needs for transportation. They include Transportation Sales Tax, County Road Rebate Tax, ¼ Cent Capital Improvement Sales Tax, Development Charges, Developer Contributions, Tax Bills and various federal and state grants.

Sales taxes, in the form of the Transportation Sales Tax and ¼ Cent Capital Improvement Sales Tax, make up a substantial amount of funding for the transportation capital plan. The Transportation Sales Tax is a ½ cent permanent sales tax used for street construction and maintenance needs as well as subsidies and capital needs for the airport and bus system. The one quarter cent capital improvement sales tax is a temporary tax which is used to fund both streets, sidewalks and public safety needs. A list of projects is presented to voters for their approval of the extension of the tax. The current tax expires in December 2015.

GetAbout Columbia: In 2006, Columbia, Missouri was selected as one of four communities in the nation to participate in the Federal Highway Administration's Non-Motorized Transportation Pilot program. Columbia's designation as a pilot city came with \$22.4 million in federal funds to help build infrastructure and establish national standards for public awareness and willingness to use active modes of transportation. Facilities constructed include sidewalks, bicycle lanes & routes, intersection improvements, and multi-use paths and trails, that provide connectivity with transit stations, schools, residences, businesses, recreation areas, and other community activity centers.

In 2012, the Federal Highway Administration extended the highway bill to include an additional \$5.9 million to each of the four pilot communities. These funds will be used for additional projects as well as for new initiatives to increase bicycle parking and improve signage on trails.





Public Works Streets and Sidewalks CIP Projects

	Project Name	Status	Ward	Begin Construction	Total c- Appro- priated	Funding Still Needed	Unfunded/ Future Ballot Amount
	Annual						
	Streets						
1 2 3 4 5 6	Annual City/County/State Projects C40161 [ID: 9] Annual Historic Brick Street Renovation C00234 [ID: 12] Annual Landscaping C40163 [ID: 13] Annual Neighbrhd Curb & Gutter Restoration C00235 [ID: 14] Annual Pedestrian Bike and Traffic Safety C40159 [ID: 15] Annual Streets/Corridor Preservation C40158 [ID: 18]	On-going On-going On-going On-going On-going	Citywide Citywide Citywide Citywide Citywide	2015	\$2,149,865 \$271,390 \$395,276 \$100,000 \$409,951 \$966,102	\$750,000 \$75,000 \$75,000	\$7,500,000 \$500,000 \$750,000 \$300,000 \$5,500,000
	Sidewalks						
8 9	Annual ADA Curb Ramp Installations [ID: 1877] Annual Downtown Sidewalk Improvements C00171 [ID: 10] Annual Sidewalk Major Maintenance C00148 [ID: 16] Annual Sidwlks/Pedways (New const/re-const C40162 [ID: 17] 10 Projects	On-going On-going On-going On-going	City Wide Citywide Citywide Citywide		\$200,000 \$571,324 \$342,500 \$530,820 \$5,937,228	\$900,000	\$450,000 \$1,500,000 \$3,162,500 \$19,662,500
	Project Name	Status	Ward	Begin Construc	Total	Funding Still Needed	Unfunded/ Future Ballot Amount
	Current						
	Streets						
11 12 13 14 15	Bourn Ave Traffic Calming [ID: 1690] Broadway Pavement Improvement Project [ID: 1772] Clark Ln - Ballenger to St. Charles Rd C00236 [ID: 45] College Avenue Crosswalks & Barrier-C00536 [ID: 1591] Elleta Blvd. Speed Humps [ID: 1859] Gans Rd:Interchange at 63 C00237 [ID: 61] GNM:Bike Blvd upgrd-Wabash to Hominy Trail-C00546 [ID: 1592] Prairie Lane Connection C00492 [ID: 1371] Ridgemont Bridge Repair C00568 [ID: 1764] ORUSTIC Road C00531 [ID: 1322] Salt Brine Improvement Project C00499 [ID: 1389] Salt Storage Facility Augur System C00500 [ID: 1388] Scott Blvd (TT)- Brookview Ter-Rollins C00149 [ID: 129] Scott Blvd Ph 2: Vawter - Brookview - C00319 [ID: 128] Signal Improv@Green Meadows Grindstone Shop C00552 [ID: 1763] Stadium TDD:740 Corridor Mall-Brdwy to I70 C00317 [ID: 208] Trinity & Allen Speed Humps C00549 [ID: 1762]	Ready to Close Proposed In Service Final Design Proposed In Service Construction In Service Bid Bid Ready to Close In Service In Service In Service Preliminary Design Construction Ready to Close	4 1 3 1 & 6 2 6 1 2 4 6 Citywide Citywide 4 & 5 5 6	2013 2014 2010 2014 2014 2018 2014 2013 2014 2012 2012 2009 2013 2014 2013 2014	\$15,000 \$347,000 \$9,998,169 \$823,875 \$10,000 \$4,259,047 \$295,000 \$114,000 \$100,000 \$60,000 \$150,000 \$16,147,622 \$6,404,879 \$80,000 \$4,741,411 \$10,000		
4.0		Construction	\/orioo	2014	¢40,000		
19 20 21 22 23 24 25 26 27 28	Addible Pedestrian Signals C00551 [ID: 1769] Clark Lane Non Motorized Improvement C00571 [ID: 1740] College Ave and Broadway Ped Signals [ID: 1842] Downtown Ramps and Sidewalks 2014-C00539 [ID: 1569] Fairview Rd Sdwlk - School to N of Rollins C00411 [ID: 57] Garth Avenue Sidewalk: Leslie to Parkade C00495 [ID: 1392] GNM: Ashland Road Sidewalk and Intersection C00524 [ID: 1575] GNM: Fairview Road Sidewalk C00525 [ID: 1573] GNM:Downtown Hub:Prov/Douglass-Flat Brnch C00431 [ID: 1137] GNM:Old 63: Grindstone C00331 [ID: 174] GNM:Providence - Wilkes to Texas C00332 [ID: 176]	Final Design	Various 3 1, 3, 6 1 4 2 6 4 1 6 1 & 2 Citywide	2014 2014 2014 2014 2013 2014 2014 2014 2010 2010 2013 2007	\$40,000 \$1,405,498 \$70,000 \$109,000 \$500,000 \$294,880 \$171,200 \$152,900 \$255,372 \$1,213,633 \$546,375 \$364,034		

Public Works Streets and Sidewalks CIP Projects						
Project Name	Status	Ward	Begin Construc tion	Total - Project Cost	Funding Still Needed	Unfunded/ Future Ballot Amount
Current						
Sidewalks						
30 Texas Av Sdwlk - N Side Garth-Providence C00440 [ID: 142] 31 Worley Street Sidewalks - Phase II C00509 [ID: 222]	In Service Construction	2 1 & 2	2013 2014	\$152,000 \$354,500		
Major Maintenance						
32 MM-Keene Street: Broadway to I-70 Drive C00573 [ID: 1317]	Bid	3	2014	\$287,000		
32 Projects			!	\$49,804,395	\$0	\$0
1-2 Years						
Streets						
 Additional Salt Storage Bldg (Mun Serv Center S) [ID: 1831] Discovery Parkway: Gans to New Haven [ID: 1155] GNM: Bike Blvd: MKT north to Bus. Loop 70 C00521 [ID: 1571] GNM:Broadway & Dorsey St. pedestrian signal-C00553 [ID: 1331] Providence Corridor- Burnham Inter PH1 C00290 [ID: 39] 	Proposed Final Design Final Design] Proposed Preliminary Design	6 1, 4 3 & 6 1& 5	2016 2016 2015 2016 2015	\$740,000 \$7,500,000 \$460,000 \$228,000 \$2,302,211	\$740,000 \$7,500,000 \$198,000	\$740,000 \$7,500,000
6 Rock Quarry Rd-Grindstone Prkwy to Stadium 9400 ft [ID: 115] 7 Scott Blvd Phase 3: Vawter-KK - C00274 [ID: 125] 8 Short Street Garage Traffic Mitigation C00493 [ID: 1473] 9 Stadium at Old 63 Intersection C00213 [ID: 146] 10 Vandiver Drive & Paris Road C00522 [ID: 1523] 11 Worley St and Clinkscales Rd Int Improvements [ID: 1854]	Proposed Preliminary Design In Service Preliminary Design Preliminary Design Proposed	6 5 1 6 3	2016	\$1,000,000 \$11,179,991 \$460,000 \$1,479,095 \$100,000 \$168,645	\$1,000,000 \$1,094,553 \$168,645	\$1,000,000
Sidewalks						
12 Avenue of the Columns (AOC) Phase 2 [ID: 1791] 13 Carter Lane Sidewalk C00548 [ID: 1734] 14 Chapel Hill Road Sidewalk at Scott Blvd [ID: 1848] 15 Elleta Blvd Sidewalk [ID: 1855] 16 Garth Ave sidewalk gap (Sexton to Worley) [ID: 1857] 17 GNM: Forum Ped Bridge at Hinkson Creek C00527 [ID: 1574] 18 GNM: Manor Drive Sidewalk C00526 [ID: 1572] 19 GNM: Sidewalk Segments [ID: 1482] 20 Locust Sidewalk (north side, 8th to 9th) [ID: 1856] 21 Nifong-Bethel Sidewalk C00501 [ID: 1538]	Preliminary Design Preliminary Design Proposed Proposed Proposed Final Design Final Design Final Design Proposed Proposed Proposed	1 6 4 2 1 5 4 4 1 5	2015 2016 2015 2016 2016 2015 2015 2015 2016 2015	\$650,000 \$430,000 \$65,000 \$55,600 \$151,327 \$881,000 \$438,600 \$261,741 \$81,154 \$135,707	\$380,000 \$65,000 \$24,855 \$151,327 \$81,154	\$380,000 \$124,827 \$81,154
Major Maintenance						
22 MM-Green Meadows Rd: Skylark Lane to Oaklawn Drive [ID: 131-23 MM-Royal Lytham Drive:Glen Eagle Dr to Chadwick Dr [ID: 1313] MM-Southampton Dr - Providence, east 1500 ft. [ID: 1787]		5 5 6	2016 2016 2016	\$254,000 \$122,000 \$375,000	\$254,000 \$122,000 \$375,000	\$254,000 \$122,000 \$375,000
24 Projects				\$29,519,071	\$12,154,534	\$10,576,981
3-5 Years						
Streets						
 Clark Ln - Woodland Springs Ct to Ballenger [ID: 1022] College Ave & Ashland Rd Intersection Improvement [ID: 1851] College Ave & Rollins Rd Intersection Improvements [ID: 1852] College Ave & University Ave Intersection Improve [ID: 1850] Fairview & Chapel Hill Intersection Improvmts [ID: 184] Forum & Green Meadows Int Improvmt [ID: 187] 	Proposed Proposed Proposed Proposed Proposed Proposed	3 1 1 1 5 5	2019 2019 2017 2018 2017 2019	\$6,300,000 \$210,000 \$310,000 \$230,000 \$500,000	\$6,300,000 \$210,000 \$310,000 \$230,000 \$500,000	\$6,300,000 \$210,000 \$310,000 \$230,000 \$500,000

Public Works Streets and Sidewalks CIP Projects Funding Unfunded/ **Begin** Total Construc-**Project** Still **Future Ballot Project Name Status** Ward tion Cost Needed Amount 3-5 Years **Streets** 7 Forum Blvd: Chapel Hill to Woodrail (4 lane) [ID: 1335] 4 & 5 Proposed 2018 \$13,700,000 \$13,700,000 \$13,700,000 New Haven: Lemone to Warren [ID: 1205] Proposed 2018 \$3,100,000 \$3,100,000 \$3,100,000 6 \$750,000 Old Mill Creek/Vawter-Nifong Intrsctn Impr [ID: 191] Proposed 5 \$750,000 2017 \$750,000 10 Sinclair - Nifong Intrsctn Imprvmnts [ID: 190] Proposed 5 2017 \$1,900,000 \$1,900,000 \$1,900,000 2 \$450,000 11 Vandiver & Parker Roundabout [ID: 1360] Proposed 2018 \$450,000 \$450,000 **Sidewalks** 12 Green Meadows Cr Sidewalk [ID: 1878] Proposed 5 2017 \$55,000 \$55,000 \$55,000 13 Oakland Gravel Sidewalk - Blue Rdg to Edris C00157 [ID: 101] Proposed 2 & 3 2017 \$311,500 \$286,843 **Major Maintenance** 3 14 MM - Walnut from College to Old 63 [ID: 1841] Proposed 2018 \$500,000 \$500,000 \$500,000 15 MM-Rangeline - Rogers to Wilkes [ID: 1779] Proposed 1 2018 \$250,000 \$250,000 \$250,000 15 Projects \$29,066,500 \$29,041,843 \$28,755,000 6-10 Years

Streets						
1 Ash Street 4-Way Stop Removal [ID: 1525]	Proposed	1	2020	\$2,200,000	\$2,200,000	\$2,200,000
2 Broadway - Garth Ave to West Blvd - C00396 [ID: 1015]	Proposed	1 & 4	2021	\$5,882,876	\$5,708,454	\$5,708,454
3 Grace Ln Richland to Stadium Extension [ID: 1535]	Proposed	3	2022	\$3,200,000	\$3,200,000	\$3,200,000
4 Keene St & St. Charles Rd Intersection Improvement [ID: 1747]	Proposed	3	2021	\$600,000	\$600,000	\$600,000
5 Maguire/Warren to New Haven - C00436 [ID: 1127]	Preliminary Design	6	2020	\$3,900,000	\$3,898,320	\$3,898,320
6 Nifong -Providence to Forum 4 Lane [ID: 97]	Proposed	5	2020	\$10,600,000	\$10,600,000	\$10,600,000
7 Northland Drive - Blue Ridge to Parker [ID: 1588]	Proposed	2	2020	\$3,775,000	\$3,775,000	\$3,775,000
8 Stadium Extension East to I-70. C00408 [ID: 207]	Proposed	3, 6	2020	\$39,800,000	\$39,800,000	\$39,800,000
9 Waco Rd at Brn Station Intersect (incl. roadC00435 [ID: 1189]	Proposed	3	2020	\$775,000	\$200,000	\$200,000
10 West Boulevard & Stewart Roundabout [ID: 1524]	Proposed	4	2020	\$450,000	\$450,000	\$450,000
Sidewalks						
11 Audubon Dr Sdwlk-Shepard Blvd-N Azalea [ID: 228]	Proposed	6	2022	\$152,000	\$152,000	\$152,000
12 Broadway & 5th Sdwlk-Intrsctn Imprvmts [ID: 33]	Proposed	1	2020	\$375,000	\$375,000	\$375,000
13 Bus Loop 70 Sdwlk- Garth Av-Providence [ID: 212]	Proposed	1	2020	\$325,000	\$325,000	\$325,000
14 Bus Loop 70 Sdwlk-Providence to Rangeline [ID: 213]	Proposed	1	2020	\$410,000	\$410,000	\$410,000
15 Hominy Trail Connection [ID: 1745]	Proposed	6	2020	\$180,000	\$180,000	\$180,000
16 Oakland Sidewalk: Vandiver north to exist. sdwlk [ID: 1394]	Proposed	3	2020	\$300,000	\$300,000	\$300,000
17 Primrose Drive Sidewalk [ID: 1697]	Proposed	2	2020	\$615,000	\$615,000	\$615,000
18 Shepard Blvd Sdwlk - Old 63 to Danforth [ID: 227]	Proposed	6	2022	\$111,000	\$111,000	\$111,000
19 West Boulevard Sidewalk: Ash St. to Worley St. [ID: 1393]	Proposed	1	2020	\$900,000	\$900,000	\$900,000
Major Maintenance						
20 MM-Curtis - Burnam to Kentucky [ID: 1781]	Proposed	1	2024	\$126,000	\$126,000	\$126,000
21 MM-Garth Avenue: BL 70 to Thurman [ID: 1316]	Proposed	1 & 2	2020	\$3,950,000	\$3,950,000	\$3,950,000
21 Projects				\$78,626,876	\$77,875,774	\$77,875,774

102 Total Projects

\$192,954,070 \$119,972,151 \$136,870,255

Additional Salt Storage Bldg (Mun S	Serv
Center S)	

Land purchase and additional salt dome in the south west portion of Columbia. Will be located on a site where a future police, fire, fueling, and garage facilities will be added to create the Municipal Service Center #2.

Ward	Begin Design	Begin Construction
	2016	2016
Eligible for Percent for A	Arts?	No
Current Funding Reque	st:	\$740,000
Total Appropriated:		\$0
Total City Project Cost:		\$740,000
Est. Project Balance: 10	/01/2014	\$0

Current Status:

9/15/14: Future project. Needs funding.

Factors Effecting Timing/Completion of Project:

Funding and Weather

Eligible Funding Sources:

Future Ballot

FY	Eligible Funding Sources	Amount
2016	Future FY 2015 Ballot	\$740,000
		\$740,000

Master Plan:



Discovery Parkway: Gans to New Haven	Ward	Begin Design	Begin Construction
	6	2016	2016
Description: Construction of Arterial roadway on new alignment from US 63 interchange at Gans Rd. northward to Rolling Hills/New Haven. Project length is 8500 LF.	Eligible for Percent Current Funding Re Total Appropriated:	quest:	No \$7,500,000 \$0
	Total City Project Cost:		\$7,500,000
	Est. Project Balance	e: 10/01/2014	\$0

Current Status:

9/15/14: Future project. Needs funding.

Factors Effecting Timing/Completion of Project:

Right of Way from MU, Funding

Eligible Funding Sources:

Future ballot

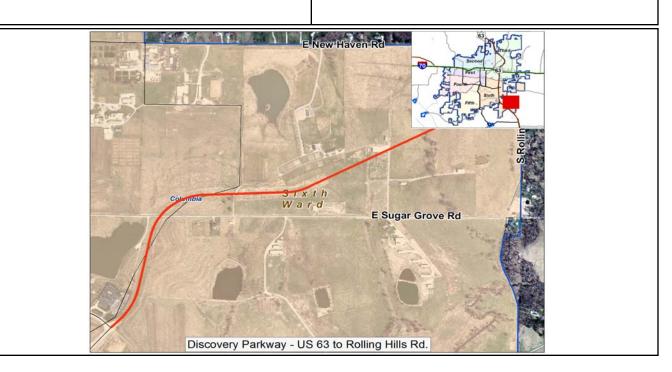
 FY
 Eligible Funding Sources
 Amount

 2016
 Future Ballot
 \$7,500,000

 \$7,500,000
 \$7,500,000

Master Plan:

2025 Transportation Plan



GNM: Bike Blvd: MKT north to Bus. Loop 70 C00521

Description:

Includes a bike boulevard from the MKT north to BL-70 and Parkade Plaza as well as a potential bike boulevard and/or bike lane connections east to connect to the Phase 1 bike boulevard.

Ward	Begin Design	Begin Construction
1, 4	2013	2015
Eligible for Percent for A	No	
Current Funding Reques	st:	\$0
Total Appropriated:		\$460,000
Total City Project Cost:	\$460,000	
Est. Project Balance: 10/	01/2014	\$408,277

Current Status:

9/15/14: Final design. Signal design underway Base line traffic counts to be conducted in Fall 2014.

Factors Effecting Timing/Completion of Project:

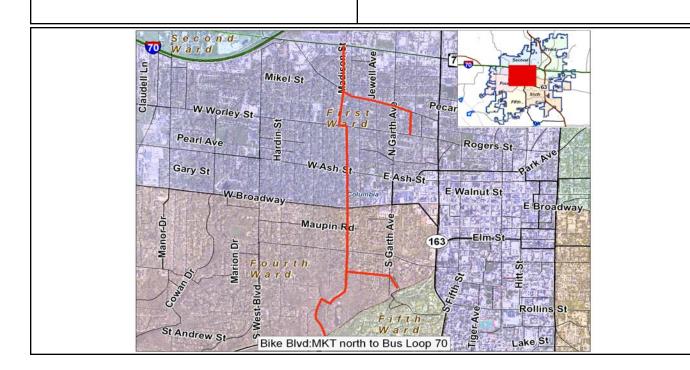
Weather

Eligible Funding Sources:

Non-motorized Grant

Master Plan:

FY	Eligible Funding Sources	Amount
----	--------------------------	--------



GNM:Broadway & Dorsey St. pedestrian
signal-C00553

Install a pedestrian signal on Broadway at the intersection with Dorsey St. at Stephens College

Ward	Begin Design	Begin Construction
3 & 6	2014	2016
Eligible for Percent for A	Arts?	No
Current Funding Reques	st:	\$198,000
Total Appropriated:		\$30,000
Total City Project Cost:		\$228,000
Est. Project Balance: 10	/01/2014	\$30,000

Current Status:

9/15/14: Additional study needed to determine if project is warranted.

Factors Effecting Timing/Completion of Project:

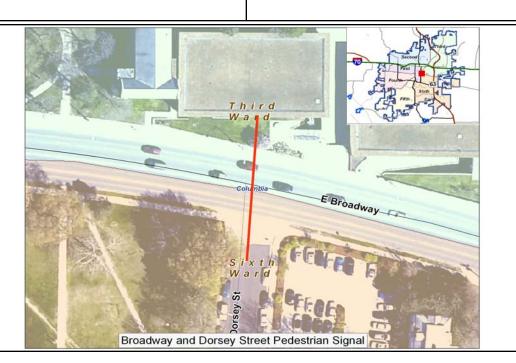
Weather and study

Eligible Funding Sources:

Non-Motorized Grant

FY	Eligible Funding Sources	Amount
2016	Non-Motor Grant	\$198,000
		\$198,000

Master Plan:



Providence Corridor- Burnham Inter PH1 C00290

Description:

Traffic Study and Improvements on Providence between Stadium and Turner. Includes removal of traffic signal at Providence/Rollins, and converting intersections of Providence/Burnham and Providence/Turner into signalized; and the addition of right turn lanes on Providence.

Ward	Begin Design	Begin Construction
1& 5	2010	2015
Eligible for Percent for Arts?		No
Current Funding Request:		\$0
Total Appropriated:		\$2,302,211
Total City Project Cost:		\$2,302,211
Est. Project Balance: 10/0	01/2014	\$1,840,778

Current Status:

9/15/14: In preliminary design. Delays in design caused by continuous changes to status of student housing development on north side of Turner Avenue.

Factors Effecting Timing/Completion of Project:

Funding, safety for residents of Grasslands neighborhood.

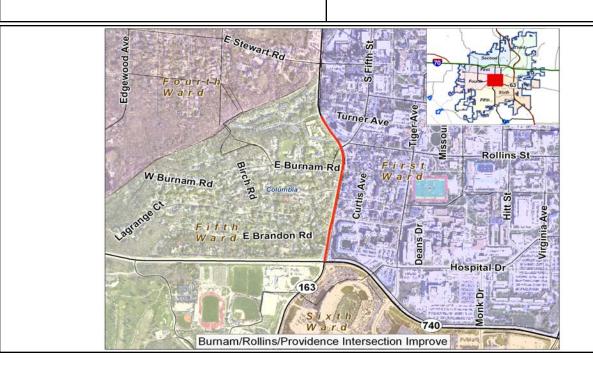
Eligible Funding Sources:

Capital Fund Balance, 1/4% Capital Improvement Sales Tax, STP

Master Plan:

2025 Transportation Plan

FY Eligible Funding Sources Amount



Rock Quarry Rd-Grindstone Prkwy to
Stadium 9400 ft

Rock Quarry Road - Grindstone Parkway to Stadium Blvd. Scenic roadway Study

Ward	Begin Design	Begin Construction
6	2016	2016
Eligible for Percent for Arts?		No
Current Funding Request:		\$1,000,000
Total Appropriated:		\$0
Total City Project Cost:		\$1,000,000
Est. Project Balance: 10/01/2014		\$0

Current Status:

9/15/14: Future Project, funding needed.

Factors Effecting Timing/Completion of Project:

Funding, Scenic roadway area

Eligible Funding Sources:

Transportation Sales Tax; future ballot

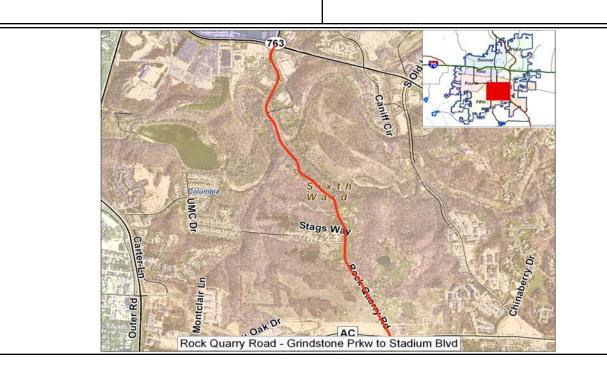
 FY
 Eligible Funding Sources
 Amount

 2016
 Future Ballot
 \$1,000,000

 \$1,000,000
 \$1,000,000

Master Plan:

2025 Transportation Plan



Scott Blvd Phase 3: Vawter-KK - C00274

Description:

Scott Boulevard from Vawter to Route KK --minor arterial probable 2 lanes facility with center median, bridge over Mill Creek.

Ward	Begin Design	Begin Construction
5	2010	2016
Eligible for Percent for Arts?		No
Current Funding Request:		\$1,094,553
Total Appropriated:		\$10,085,438
Total City Project Cost:		\$11,179,991
Est. Project Balance: 10/01/2014		\$9,481,570

Current Status:

9/15/14: In design. Roadway design being done in-house. Coordinating phasing with utility owners, Columbia Public Schools, Fire Dept.

Factors Effecting Timing/Completion of Project:

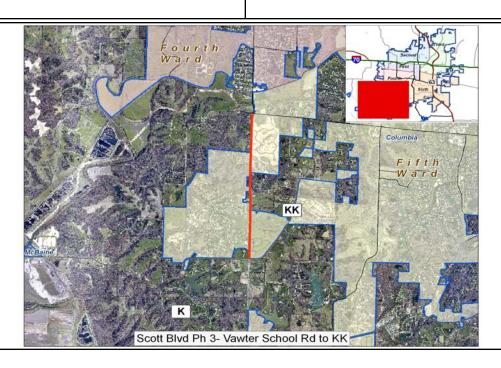
Funding

Eligible Funding Sources:

Co rd tax reb; 1/4 capital improvement sales tax

Master Plan: 2025 Transportation Plan

FY	Eligible Funding Sources	Amount
2015	Cap Imp S Tax	\$2,245,007
2015	Co Rd Tax Reb	\$2,042,126
2016	Co Rd Tax Reb	\$1,094,553
		\$5,381,686



Short Street Garage	Traffic Mitigation
C00493	

Install a left turn lane on the west leg of Walnut at College and new traffic signal equipment. Add a left turn pocket on Broadway at Short Street and at Waugh Street by removing diagonal parking on the south side of Broadway. Improvements to pedestrian crosswalk across Broadway at Waugh Street

Ward	Begin Design	Begin Construction
1	2012	2015
Eligible for Percent for Arts?		No
Current Funding Request:		\$0
Total Appropriated:		\$460,000
Total City Project Cost:		\$460,000
Est. Project Balance: 10/0	01/2014	\$187,158

Current Status:

9/15/14: Mill & Overlay of Broadway to install left turn lane scheduled for Fall 2014.

Factors Effecting Timing/Completion of Project:

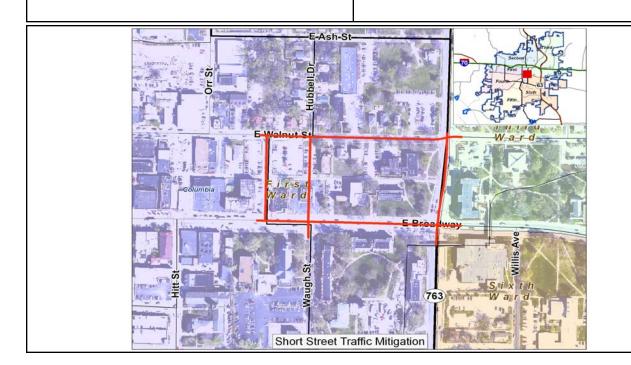
Weather

Eligible Funding Sources:

Capital Fund Balance

Master Plan:

FY	Eligible Funding Sources	Amount
----	--------------------------	--------



Stadium at Old 63 Intersection C00213

Description:

Reconstruct islands to include landscaping and pedestrian crossings. MoDOT requested additional intersection improvements.

Ward	Begin Design	Begin Construction
6	2012	2015
Eligible for Percent for Arts?		No
Current Funding Request:		\$0
Total Appropriated:		\$1,479,095
Total City Project Cost:		\$1,479,095
Est. Project Balance: 10/	/01/2014	\$1,479,095

Current Status:

9/15/14: Negotiating with Consultant for design.

Factors Effecting Timing/Completion of Project:

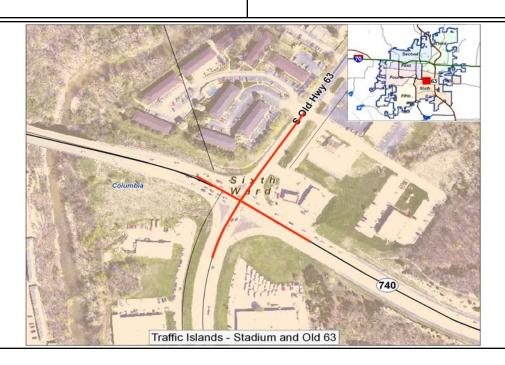
MoDOT and bicycle and pedestrian commission.

Eligible Funding Sources:

PYA Capital Improvement Sales Tax, MoDOT cost share

Master Plan:

FY	Eligible Funding Sources	Amount
2015	MoDot	\$278,495
2016	MoDot	\$423,550
		\$702,045



Vandiver Drive & Paris Road C00522

Description:

The project includes a study of improvements needed to Vandiver between Oakland Gravel Road and Sylvan Lane, including the complex intersection of Vandiver Drive and Paris Road near the COLT railroad line.

Ward	Begin Design	Begin Construction
3	2015	2015
Eligible for Percent for Arts?		No
Current Funding Request:		\$0
Total Appropriated:		\$100,000
Total City Project Cost:		\$100,000
Est. Project Balance: 10	/01/2014	\$100,000

Current Status:

9/15/14: RFP for study to be sent out summer of 2014.

Factors Effecting Timing/Completion of Project:

Should be completed before Vandiver is improved between Sylvan and US 63. Weather and funding.

Eligible Funding Sources:

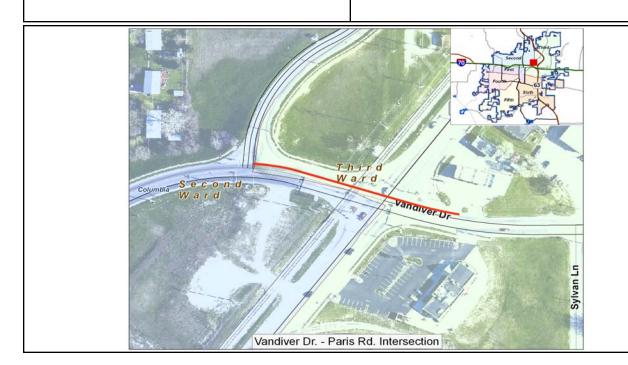
Annual Streets (PYA Capital Improvement Sales Tax)

FY

Eligible Funding Sources

Amount

Master Plan:



Worley St and Clinkscales Rd In	t
Improvements	

The intersection improvement connects two previous CDBG projects. The project includes adding pedestrian signals, replacing existing push buttons with ADA complaint buttons, and upgrading the signal cabinet and poles to accommodate flashing yellow turn arrows.

Ward	Begin Design	Begin Construction
1	2014	2016
Eligible for Percent for A	Arts?	No
Current Funding Reque	st:	\$168,645
Total Appropriated:		\$0
Total City Project Cost:		\$168,645
Est. Project Balance: 10	/01/2014	\$0

Current Status:

9/15/14: Project approved by CDC for CDBG funding. Negotiating with Consultant on design contract. Anticipated 2015 construction. Awaiting receipt of CDBG funding \$23,500 from FY 2014 and \$145,145 from FY 2015.

Factors Effecting Timing/Completion of Project:

CDBG Approval

Eligible Funding Sources:

CDBG

FY	Eligible Funding Sources	Amount
2015	CDBG	\$145,145
		\$145 145

Master Plan:



Avenue of the Columns (AOC) Phase 2

Description:

Continuation of the AOC theme from Broadway North to Walnut both sides and from Broadway South to Cherry on the east side plus a bulb out on the NW corner of the intersection.

Ward	Begin Design	Begin Construction
1	2014	2015
Eligible for Percent for A	rts?	No
Current Funding Request:		\$0
Total Appropriated:		\$650,000
Total City Project Cost:		\$650,000
Est. Project Balance: 10/	01/2014	\$650,000

Current Status:

9/15/14: In preliminary design including design to address underground vaults near Walnut Street. Awaiting transfer of funds from other project (Annual downtown sidewalk).

Factors Effecting Timing/Completion of Project:

Design and waiting for funding for 2015

Eligible Funding Sources:

Annual Sidewalks

FY	Eligible Funding Sources	Amount
2015	PYA Cap Imp S Tax	\$285,000
		\$285,000

Master Plan:

Ν

E Ash St N Sixth St E Wa	nut St
Columbia Fi	E Broadway
S Seventh St	Cherry St
Locust St Locust St E	Locust-St.

Carter Lane Sidewalk C00548

Description:

5' Sidewalk on east side of Carter Lane from Foxfire Drive to existing sidewalk north of Green Meadows Road. Include connection to northbound lane Providence Bus Stops.

Ward	Begin Design	Begin Construction
6	2013	2016
Eligible for Percent for A	rts?	No
Current Funding Request:		\$380,000
Total Appropriated:		\$50,000
Total City Project Cost:		\$430,000
Est. Project Balance: 10/	01/2014	\$34,993

Current Status:

9/25/14: Target Budget raised from \$430,000 to \$450,000 to include connections to northbound lane Providence Bus stops.

Factors Effecting Timing/Completion of Project:

Weather and Funding

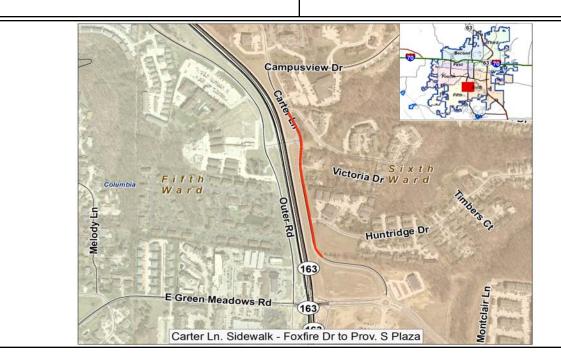
Eligible Funding Sources:

PYA capital improvement sales tax and possible Non-Motorized Grant

Master Plan:

Sidewalk Master Plan

FY	Eligible Funding Sources	Amount
2016	Unfunded	\$380,000
		\$380.000



Chapel Hill Road Sidewalk at Scott Blvd

Description:

Construction of sidewalk on the North side of Chapel Hill Road beginning at the intersection of Scott Boulevard and continuing east approximately 500 lineal feet.

Ward	Begin Design	Begin Construction
4	2015	2015
Eligible for Percent for A	Arts?	No
Current Funding Request:		\$65,000
Total Appropriated:		\$0
Total City Project Cost:		\$65,000
Est. Project Balance: 10	/01/2014	\$0

Current Status:

9/15/14: Future project.

Factors Effecting Timing/Completion of Project:

Eligible Funding Sources:

Annual Sidewalks

FY	Eligible Funding Sources	Amount
2015	PYA Cap Imp S Tax	\$65,000
		\$65,000

Master Plan:

Ν

Columbia Ward Chapel Hill-Rd Potomac Dr		
Columbia Ward Chapel Hill-Rd	Poit Bivd	Prof. 63 Prof. 63 Prof. 63 Prof. 64 Pro
	FOL	
Potomac Dr		The state of the s
0	ott Blvd	Potomac Dr
No. 10 St. Control of the control of	Scool	
Caleb Ct Jubilee St	The state of the s	bilee St
Chapel Hill Rd Sidewalk - Scott Blvd 500' east	Chapel Hill Rd Sidewalk	- Scott Blvd 500' east

Elleta Blvd Sidewalk	Ward	Begin Design	Begin Construction
	2	2014	2016
Description: The project fills a 440 ft sidewalk gap on the south side of Elleta Blvd east of Rangeline street.	Eligible for Percent for Current Funding Requ		No \$24,855
	Total Appropriated:		\$30,745
	Total City Project Cost	:	\$55,600
	Est. Project Balance: 1	0/01/2014	\$30,745

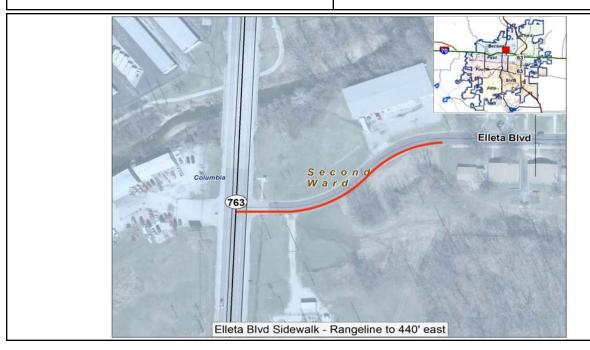
Current Status:

9/15/14: To be designed in house FY15. CDC approved funding for construction. Awaiting 2015 CDBG funding of \$24,855 and transfer of \$30,745 from other project (Annual sidewalk).

Factors Effecting Timing/Completion of Project:

CDBG approval

Eligible Funding Sources:	FY	Eligible Funding Sources	Amount
CDBG	2015	CDBG	\$24,855
	2015	PYA Cap Imp S Tax	\$30,745
			\$55,600
Master Plan: Sidewalk Master Plan			
Cidewalk Master Flam			



Garth Ave sidewalk gap (Sexton to Worley)

Description:

This 540 ft sidewalk gap is on the east side of Garth between Sexton and Worley. The new sidewalk creates a seamless pedestrian network from Austin Avenue to Stewart Road on the east side of Garth

Ward	Begin Design	Begin Construction
1	2014	2016
Eligible for Percent for Arts?		No
Current Funding Request:		\$151,327
Total Appropriated:		\$0
Total City Project Cost:		\$151,327
Est. Project Balance: 10/01/2014		\$0

Current Status:

9/15/14: In negotiation with Consultant for design. Approved by CDC for CDBG funding for design.

Factors Effecting Timing/Completion of Project:

CDBG approval

Eligible Funding Sources:

CDBG

FY	Eligible Funding Sources	Amount
2016	Unfunded	\$124,827
		\$124 827

Master Plan:

Sidewalk Master Plan



GNM: Forum Ped Bridge at Hinkson Creek C00527

Description:

Pedestrian Bridge and shoulder sidepath on Forum Ave from Forum Nature Area parking lot south to Wilson's Fitness Center with additional shoulder improvements to Crestwood Lane. Includes 200' pedestrian bridge over Hinkson Creek, east of the Forum Ave. Bridge. (Round 2 Project)

Ward	Begin Design	Begin Construction
5	2013	2015
Eligible for Percent for Arts?		No
Current Funding Request:		\$0
Total Appropriated:		\$881,000
Total City Project Cost:		\$881,000
Est. Project Balance: 10/0	01/2014	\$765,710

Current Status:

9/15/14: In final design.

Factors Effecting Timing/Completion of Project:

Weather

Eligible Funding Sources:

Non-motorized Grant

FY	Eligible Funding Sources	Amount
2015	Non-Motor Grant	\$704,800
		\$704,800

Master Plan:

2008 Getabout plan

F.O. W. a	u-r-t-h		To.	
	成		First Size	
			La Rall Dr	£3)
	Columbia Focus River	Fifth Ward		
				0
			Cresimoodin	Shoreside Dr
The same	Forum Blvd - P	ed bridge at Hinkson Cr		$\mathcal{J}_{\mathcal{F}}$

GNM: Manor Drive Sidewalk C00526

Description:

Sidewalk, 5' wide, from Broadway to Rollins, east side except near Broadway. Connects to Russell Elementary School, Identified as Safe-Routes-to-School priority. (Round 2 Project.)

Ward	Begin Design	Begin Construction
4	2013	2015
Eligible for Percent for Arts?		No
Current Funding Request:		\$0
Total Appropriated:		\$438,600
Total City Project Cost:		\$438,600
Est. Project Balance: 10/01/2014		\$438,381

Current Status:

9/15/14: Final design. In acquisition. Construction anticipated in 2015.

Factors Effecting Timing/Completion of Project:

Weather

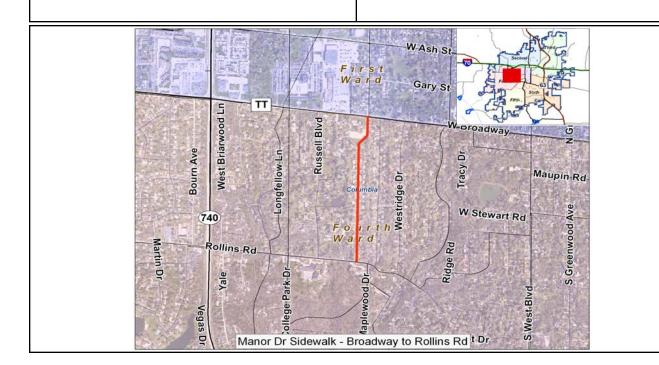
Eligible Funding Sources:

Non-Motorized Grant

Master Plan:

2008 Getabout plan & 2007 Sidewalk Master Plan

FY Eligible Funding Sources Amount



GNM: Sidewalk Segments	Ward	Begin Design	Begin Construction
	4	2010	2015
Description: Design project supporting multiple construction projects.	Eligible for Percent for Arts? Current Funding Request:		No \$0
	Total Appropriated:		\$261,741
	Total City Project Cost:		\$261,741
	Est. Project Balance: 10/0	01/2014	\$0

Current Status:

9/15/14: Two remaining projects in design, Fairview Sidewalk and Manor Sidewalk. This project supports multiple construction projects (C00525, C00526)

Factors Effecting Timing/Completion of Project:

Eligible Funding Sources:	FY	Eligible Funding Sources	Amount
Non motorized grant			

Master Plan:



Locust Sidewalk (north side, 8th to 9th)

Description:

This sidewalk reconstruction project would widen the existing sidewalk on the north side of Locust from 8th to 9th. Parking meters, utility poles, and a retaining wall create pinch points on an already narrow sidewalk. The sidewalk will be widened to meet ADA requirements and utility poles may be relocated to the south side of Locust Street

Ward	Begin Design	Begin Construction
1	2014	2016
Eligible for Percent for Arts?		No
Current Funding Request:		\$81,154
Total Appropriated:		\$0
Total City Project Cost:		\$81,154
Est. Project Balance: 10/01/2014		\$0

Current Status:

9/15/14: Future project; currently unfunded.

Factors Effecting Timing/Completion of Project:

CDBG approval

Eligible Funding Sources:

CDBG

FY	Eligible Funding Sources	Amount
2016	Unfunded	\$81,154
		\$81.157

Master Plan:

Columbia Locust St Ward W
Columbia Locust St Ward
Locust St Ward
Locust St Sidewalk - Eight St to Ninth St

Nifong-Bethel Sidewalk C00501

Description:

Sidewalk construction in coordination with development of tract at SW corner of Nifong - Bethel. By development agreement, city is responsible for cost of sidewalk construction along Nifong and also proposed local non residential streets.

Ward	Begin Design	Begin Construction
5	2015	2015
Eligible for Percent for Arts?		No
Current Funding Request:		\$0
Total Appropriated:		\$135,707
Total City Project Cost:		\$135,707
Est. Project Balance: 10/0	1/2014	\$128,389

Current Status:

9/15/14: The project is on hold pending developer designing street and sidewalk. Developer to complete improvements by 2015.

Factors Effecting Timing/Completion of Project:

Development of tract.

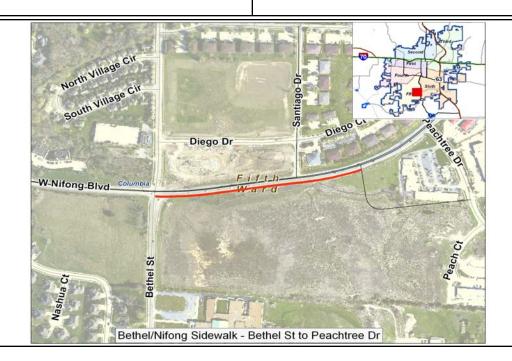
Eligible Funding Sources:

PYA Capital Improvement Sales Tax

Master Plan:

no

FY	Eligible Funding Sources	Amount
----	--------------------------	--------



MM-Green Meadows Rd: Skylark Lane to
Oaklawn Drive

Major maintenance of a concrete street. Overlay of Green Meadows Rd from Bethel Street to Oaklawn Drive.

Ward	Begin Design	Begin Construction
5	2016	2016
Eligible for Percent for Arts?		No
Current Funding Request:		\$254,000
Total Appropriated:		\$0
Total City Project Cost:		\$254,000
Est. Project Balance: 10/01/2014		\$0

1-2 Years

Current Status:

9/15/14 - Taper Mill and Overlay candidate for 2016 may be able to extend life of roadway and push off the high cost of rebuild. Funding needed.

Factors Effecting Timing/Completion of Project:

funding

Eligible Funding Sources:

Future Ballot

FY	Eligible Funding Sources	Amount
2016	Future FY 2015 Ballot	\$254,000
		\$254,000

Master Plan:



MM-Royal Lytham Drive: Glen Eagle Dr to
Chadwick Dr

Major maintenance of a concrete street. Reconstruction of Royal Lytham Drive from Glen Eagle Drive to Chadwick Drive

Ward	Begin Design	Begin Construction
5	2016	2016
Eligible for Percent for Arts?		No
Current Funding Request:		\$122,000
Total Appropriated:		\$0
Total City Project Cost:		\$122,000
Est. Project Balance: 10/01/2014		\$0

Current Status:

9/15/14 - Future project. Funding needed.

Factors Effecting Timing/Completion of Project:

funding

Eligible Funding Sources:

Future ballot

FY	Eligible Funding Sources	Amount
2016	Future Ballot	\$122,000
		\$122,000

Master Plan:

Royal Aberdeen St	Glen Eagle Dr	Second Sign
Killarney Dr	Filth Wayd	on Dr
Almana Ct		
dwick Ct Chadwin	Royal Lytham Con Drive - Glen Eagle Dr to Co	Chadwick Dr

MM-Southampton Dr - Providence, ea	st
1500 ft.	

Reconstruct South Hampton Drive, Providence east 1,500 feet.

Ward	Begin Design	Begin Construction
6	2016	2016
Eligible for Percent for Arts?		No
Current Funding Request:		\$375,000
Total Appropriated:	\$0	
Total City Project Cost:		\$375,000
Est. Project Balance: 10/01/2014		\$0

Current Status:

9/15/14: Proposed. Funding needed

Factors Effecting Timing/Completion of Project:

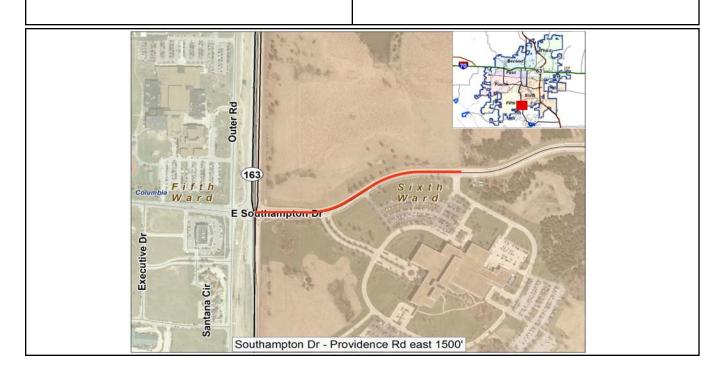
Funding and Weather

Eligible Funding Sources:

Capital Improvement Sales Tax, Future Ballot

FY	Eligible Funding Sources	Amount
2016	Unfunded	\$375,000
		\$375,000

Master Plan:



Clark Ln - Woodland Springs Ct to	0
Ballenger	

Clark Ln - Taper at Woodland Springs Ct to Rte PP - Widen, overlay and restripe with 11 feet wide lanes and 6 feet wide shoulders

Ward	Begin Design	Begin Construction
3 2016		2019
Eligible for Percent for Arts?		No
Current Funding Request:		\$6,300,000
Total Appropriated:		\$0
Total City Project Cost:		\$6,300,000
Est. Project Balance: 10/01/2014		\$0

Current Status:

3/5/14: In negotiations with MoDOT for funding. Future Cost share. City Funding needed.

Factors Effecting Timing/Completion of Project:

Funding and weather

Eligible Fun	dina S	Sour	ces:
--------------	--------	------	------

Future ballot

FY	Eligible Funding Sources	Amount
2016	Future FY 2015 Ballot	\$630,000
2019	Future FY 2015 Ballot	\$5,670,000
		\$6.300.000

Master Plan:

HanoverBlud	PAIB SIDE STATE OF THE STATE OF	Hickam Dr	Cawn Ridge Rd Robert Ray Dr.	Kia St
Columbia Third Ward	1	70	10	Or SE

College Ave & Ashland Rd Intersection Improvement

Description:

Construction of improvements at the intersection of College Avenue and Ashland Road to allow U-turns for southbound traffic on College Avenue.

Ward	Begin Design	Begin Construction
1	2018	2019
Eligible for Percent for Arts?		No
Current Funding Request:		\$210,000
Total Appropriated:		\$0
Total City Project Cost:		\$210,000
Est. Project Balance: 10/01/2014		\$0

Current Status:

Future Project

Factors Effecting Timing/Completion of Project:

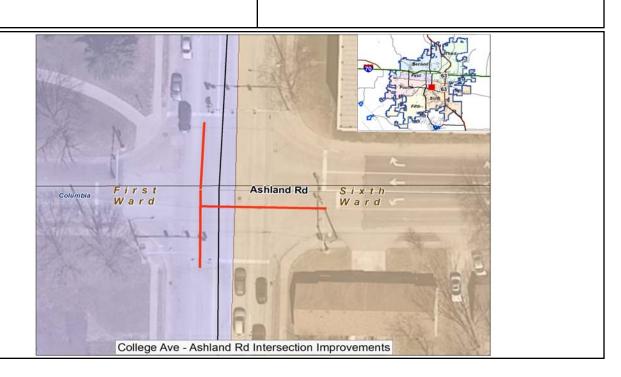
Weather, Funding

Eligible Funding Sources:

Unfunded

FY	Eligible Funding Sources	Amount
2018	Unfunded	\$210,000
		\$210,000

Master Plan:



College Ave & Rollins Rd Intersection Improvements

Description:

Widening of Rollins Road east of the intersection of College Avenue to the south to construct a dedicated left turn lane, and including modifications to the traffic signal.

Ward	Begin Design	Begin Construction
1	2016	2017
Eligible for Percent for Arts?		No
Current Funding Request:		\$310,000
Total Appropriated:		\$0
Total City Project Cost:		\$310,000
Est. Project Balance: 10/01/2014		\$0

Current Status:

07/15/14: Future project. Funding needed.

Factors Effecting Timing/Completion of Project:

Weather, funding

Eligible Funding Sources:

Unfunded

FY	Eligible Funding Sources	Amount
2016	Unfunded	\$310,000
		\$310,000

Master Plan:

Columbia First Ward	S i x t h Rollins St Ward
	Rollins St Ward

College Ave & University Ave Intersection Improve

Description:

Widening of University Avenue west of the intersection of College Avenue to the south to construct a dedicated right turn lane, and including modifications to the traffic signal.

Ward	Begin Design	Begin Construction
1	2017	2018
Eligible for Percent for Arts?		No
Current Funding Request:		\$230,000
Total Appropriated:		\$0
Total City Project Cost:		\$230,000
Est. Project Balance: 10/01/2014		\$0

Current Status:

Future Project

Factors Effecting Timing/Completion of Project:

Funding, Weather

Eligible Fu	ındina	Sources:
-------------	--------	----------

Unfunded

FY	Eligible Funding Sources	Amount
2017	Unfunded	\$230,000
		\$230,000

Master Plan:

	Scott Strain Str
Columbia First Ward	S i x t h University Ave W a r d
Ward	University Ave Ward
College Ave - University A	ve Intersection Improve

Fairview & Chapel Hill Intersection Imprvmts	Ward	Begin Design	Begin Construction
	5	2016	2017
Description: Intersection Improvements	Eligible for Percent for Arts? Current Funding Request:		No \$500,000
	Total Appropriated:		\$0
	Total City Project Cost:		\$500,000
	Est. Project Balance: 10/0	1/2014	\$0

Current Status:

Future project. Funding needed.

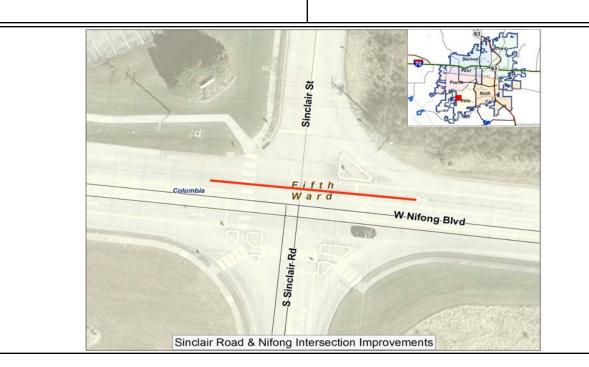
Factors Effecting Timing/Completion of Project:

Funding and weather

Future ballot; transportation sales tax

FY	Eligible Funding Sources	Amount
2016	Future FY 2015 Ballot	\$50,000
2017	Future FY 2015 Ballot	\$450,000
		\$500,000

Master Plan:



Forum & Green Meadows Int Imprvmt	Ward	Begin Design	Begin Construction
	5	2016	2019
Description: Intersection Improvement	Eligible for Percent for Arts? Current Funding Request:		No \$500,000
	Total Appropriated:		\$0
	Total City Project Cost:		\$500,000
	Est. Project Balance: 10/	01/2014	\$0

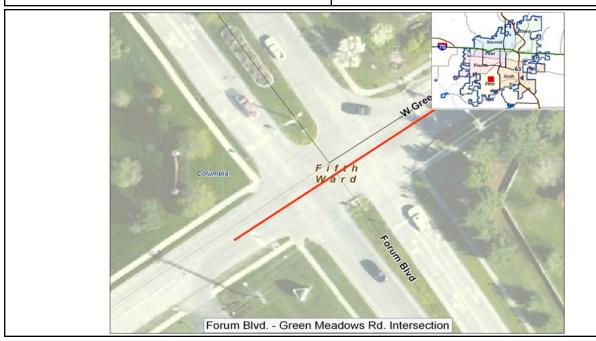
Current Status:

Future project. Funding needed.

Factors Effecting Timing/Completion of Project:

Weather and Funding

Eligible Funding Sources:	FY	Eligible Funding Sources	Amount
future ballot	2016	Future FY 2015 Ballot	\$50,000
	2019	Future FY 2015 Ballot	\$450,000
			\$500,000
Master Plan:			
none			



Forum Blvd: Chapel Hill to Woodrail	(4 lane)

Forum Blvd: Chapel Hill to Woodrail four lane widening add sidewalks

Ward	Begin Design	Begin Construction
4 & 5	2016	2018
Eligible for Percent for A	Arts?	No
Current Funding Request:		\$13,700,000
Total Appropriated:		\$0
Total City Project Cost:		\$13,700,000
Est. Project Balance: 10	/01/2014	\$0

Current Status:

Future Project. Funding needed.

Factors Effecting Timing/Completion of Project:

funding & weather

Eligible Funding Sources:

Future ballot

FY	Eligible Funding Sources	Amount
2016	Future FY 2015 Ballot	\$1,370,000
2018	Future FY 2015 Ballot	\$12,330,000
		\$13,700,000

Master Plan:

Hillshire Dr. Limerick Ln a a c a a c a a c b a a c colony Dr.	Second Se
Katy Ln Columbia Fifth Ward La Rail Dr	Lynnwood Dr
Woodhollow Dr. Forum Blvd.: Chapel Hill to Woodrail	Sycamore Ln

New Haven: Lemone to Warren	Ward	Begin Design	Begin Construction
	6	2016	2018
Description: Widening of New Haven Rd from Lemone to Warren.	Eligible for Percent for Arts? Current Funding Request:		No \$3,100,000
	Total Appropriated:		\$0
	Total City Project Cost:		\$3,100,000
	Est. Project Balance: 10/0	1/2014	\$0

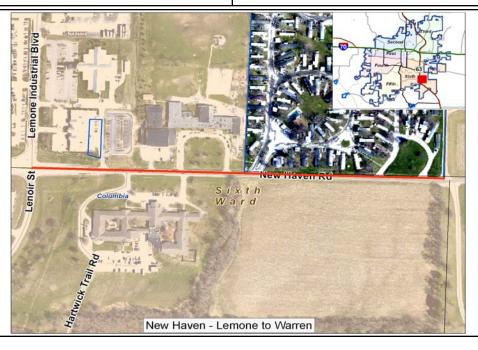
Current Status:

future project. Funding needed.

Factors Effecting Timing/Completion of Project:

Funding and weather

Eligible Funding Sources:	FY	Eligible Funding Sources	Amount
Future ballot	2016	Future FY 2015 Ballot	\$310,000
	2018	Future FY 2015 Ballot	\$2,790,000
			\$3,100,000
Master Plan: None			
None			



Old Mill Creek/Vawter-Nifong Intrsctn Impr	Ward	Begin Design	Begin Construction
	5	2016	2017
Description: Intersection improvement	Eligible for Percent for Arts? Current Funding Request:		No \$750,000
	Total Appropriated:		\$0
	Total City Project Cost:		\$750,000
	Est. Project Balance: 10/	01/2014	\$0

Future project. Funding needed.

Factors Effecting Timing/Completion of Project:

Weather and Funding

2016		
1 2010	Future FY 2015 Ballot	\$75,000
2017	Future FY 2015 Ballot	\$675,000
		\$750,000
	2017	2017 Future FY 2015 Ballot



Sinclair - Nifong Intractn Imprvmnts	Ward	Begin Design	Begin Construction
	5	2016	2017
Description: Intersection improvements to improve capacity and	Eligible for Percent for		No
level of service and to reduce delay.	Current Funding Reque	est:	\$1,900,000
	Total Appropriated:		\$0
	Total City Project Cost	:	\$1,900,000
	Est. Project Balance: 1	0/01/2014	\$0

Future project. Funding needed.

Factors Effecting Timing/Completion of Project:

Funding: Traffic congestion and delay

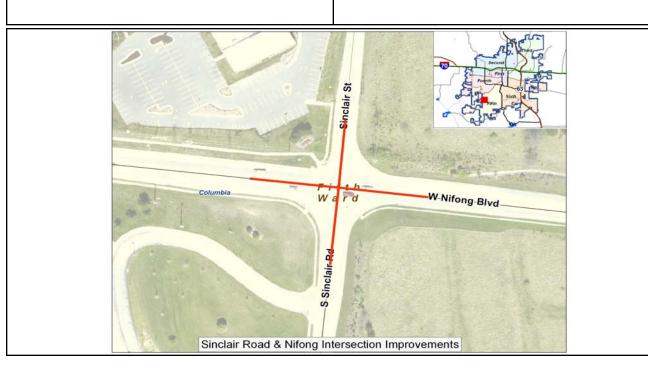
Eligible	Funding	Sources:
----------	---------	----------

future ballot; transportation sales tax

FY	Eligible Funding Sources	Amount
2016	Future FY 2015 Ballot	\$190,000
2017	Future FY 2015 Ballot	\$1,710,000
		\$1.900.000

Master Plan:

none



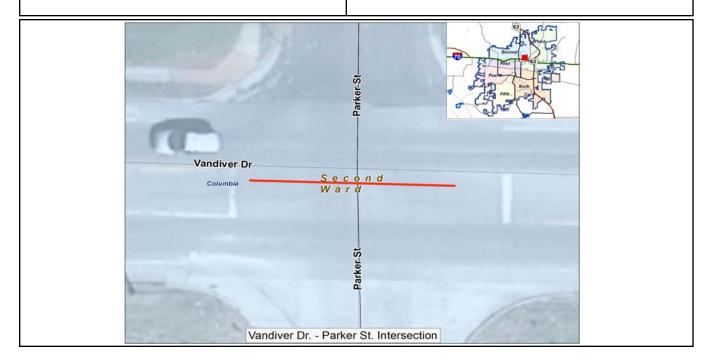
Vandiver & Parker Roundabout	Ward	Begin Design	Begin Construction
	2	2017	2018
Description: Install a roundabout at the intersection of Vandiver Drive and Parker Street	Eligible for Percent for A		No \$450,000
	Total Appropriated:		\$0
	Total City Project Cost:		\$450,000
	Est. Project Balance: 10	/01/2014	\$0

Future Project. Funding needed.

Factors Effecting Timing/Completion of Project:

Funding

Eligible Funding Sources:	FY	Eligible Funding Sources	Amount
Future Ballot	2017	Future Ballot	\$67,500
	2018	Future Ballot	\$382,500
			\$450,000
Master Plan:			



Green Meadows Cr Sidewalk	Ward	Begin Design	Begin Construction
	5	2016	2017
Description: Construction of sidewalk to close a gap on City property north of Fire Station #7	Eligible for Percent for A		No \$55,000
	Total Appropriated:		\$0
	Total City Project Cost:		\$55,000
	Est. Project Balance: 10	/01/2014	\$0

Proposed

Factors Effecting Timing/Completion of Project:

Funding, weather

FY	Eligible Funding Sources	Amount
2016	Unfunded	\$5,500
2017	Unfunded	\$49,500
		\$55,000
	2016	2016 Unfunded



Oakland Gravel Sidewalk - Blue Rdg to
Edris C00157

Description:

Construction of sidewalk on west side of Oakland Road from Blue Ridge to the north Property line of Oakland Park (Edris Lane)

Ward	Begin Design	Begin Construction
2 & 3	2016	2017
Eligible for Percent for A	Arts?	No
Current Funding Request:		\$286,843
Total Appropriated:		\$24,657
Total City Project Cost:		\$311,500
Est. Project Balance: 10/01/2014		\$0

Current Status:

1/31/14: Need funding source for construction, Preliminary design was complete in 2011

Factors Effecting Timing/Completion of Project:

Waiting for direction and funding

Eligible Funding Sources:

Prior Year Capital Improvement Sales Tax (Annual Sidewalk project)

Master Plan:

Sidewalk Master Plan

FY	Eligible Funding Sources	Amount
2016	PYA Cap Imp S Tax	\$28,684
2017	PYA Cap Imp S Tax	\$258,159
		\$286,843



MM - Walnut from College to Old 63	Ward	Begin Design	Begin Construction
	3	2017	2018
Description: Reconstruction of Walnut from College to Old 63	Eligible for Percent for A		No \$500,000
	Total Appropriated:		\$0
	Total City Project Cost:		\$500,000
	Est. Project Balance: 10	/01/2014	\$0

3/25/14: Proposed

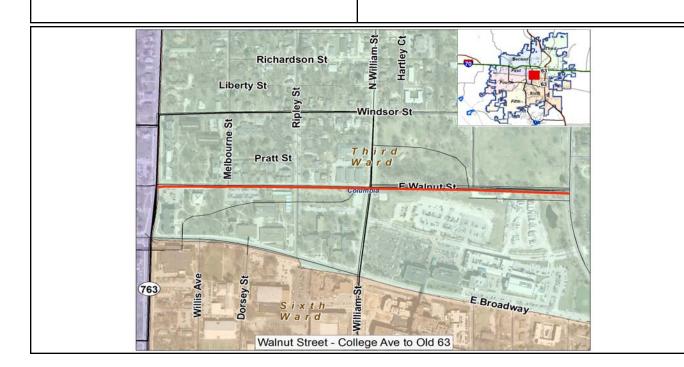
Factors Effecting Timing/Completion of Project:

Weather and funding

Capital Improvement Sales Tax

Master Plan:

FY	Eligible Funding Sources	Amount
2017	Future FY 2015 Ballot	\$50,000
2018	Future FY 2015 Ballot	\$450,000
		\$500,000



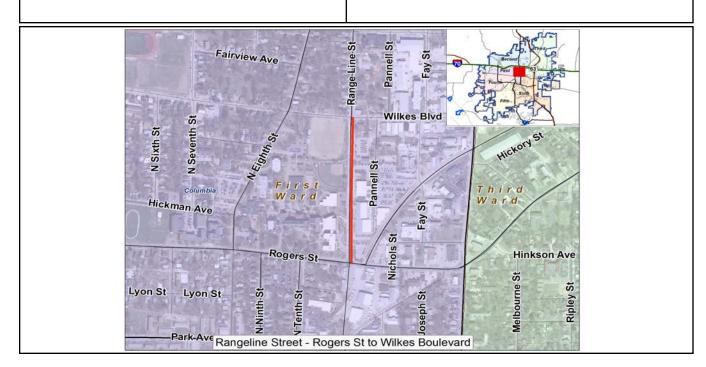
MM-Rangeline - Rogers to Wilkes	Ward	Begin Design	Begin Construction
	1	2017	2018
Description: Reconstruction of Rangeline Street from Rogers	Street from Rogers Eligible for Percent for Arts?		No
Street to Wilkes Blvd. to correct base failure and	Current Funding Re	equest:	\$250,000
improve pavement condition.	Total Appropriated:		\$0
	Total City Project C	ost:	\$250,000
	Est. Project Balance	e: 10/01/2014	\$0

Proposed. Funding needed

Factors Effecting Timing/Completion of Project:

Funding and Weather

Eligible Funding Sources:	FY	Eligible Funding Sources	Amount
Future Ballot	2017	Future FY 2015 Ballot	\$25,000
	2018	Future FY 2015 Ballot	\$225,000
			\$250,000
Master Plan:			



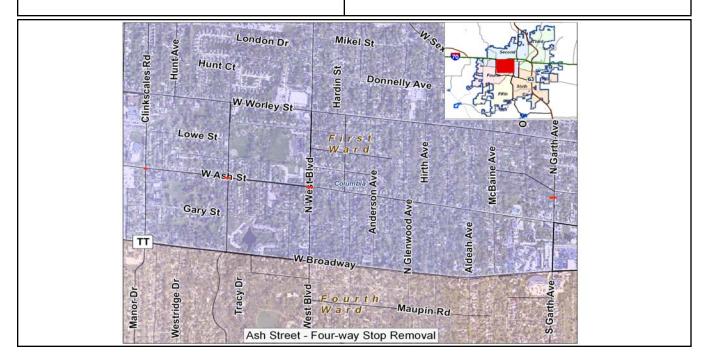
Ash Street 4-Way Stop Removal	Ward	Begin Design	Begin Construction
	1	2018	2020
Description: Upgrade from a 4-way stop to roundabout or signal control: Ash & Clinkscales, Ash & Pershing, Ash & West Boulevard, and Ash & Garth.	Eligible for Percent for Arts? Current Funding Request:		No \$2,200,000
west boulevalu, and Asir & Saith.	Total Appropriated:		\$0
	Total City Project Cos	t:	\$2,200,000
	Est. Project Balance: 1	10/01/2014	\$0

Future project. Funding needed.

Factors Effecting Timing/Completion of Project:

Should be constructed before Broadway is improved between Garth and West Boulevard. Weather and Funding

Eligible Funding Sources:	FY	Eligible Funding Sources	Amount
Future Ballot	2018	Future FY 2015 Ballot	\$220,000
	2020	Future FY 2015 Ballot	\$1,980,000
			\$2,200,000
Master Plan:			



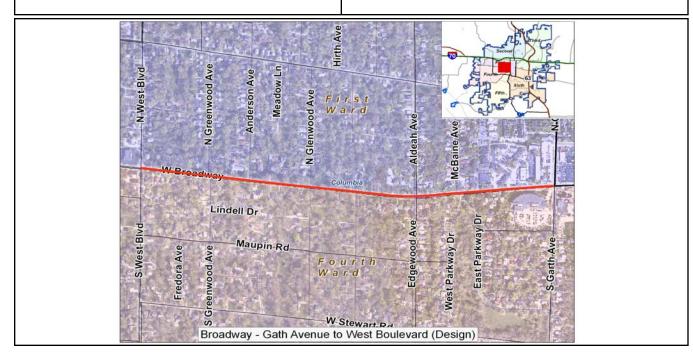
Broadway - Garth Ave to West Blvd - C00396	Ward	Begin Design	Begin Construction	
	1 & 4	2021	2021	
Description: Broadway - Garth Ave. to West Blvd.	Eligible for Percent fo	or Arts?	No	
Roadway, street scape, sidewalks and utility relocations	Current Funding Req	Current Funding Request:		
	Total Appropriated:		\$174,422	
	Total City Project Cos	st:	\$5,882,876	
	Est. Project Balance:	10/01/2014	\$51,500	

Future project. Funding needed.

Factors Effecting Timing/Completion of Project:

funding for final design and construction, project final design, Right of Way acquisition, utility coordination

Eligible Funding Sources:	FY	Eligible Funding Sources	Amount
Future ballot	2021	Future Ballot	\$5,708,454
			\$5,708,454
Master Plan:			
None			



Grace Ln. - Richland to Stadium Extension

Description:

Reconstruction of existing Minor Arterial to current standards. This project will be coordinated with Boone County and with the MoDOT Stadium extension project. Project length is approx. 2700 LF. Olivia Ray Drive to St. Charles Realignment.

Ward	Begin Design	Begin Construction
3	2018	2022
Eligible for Percent for A	No	
Current Funding Request:		\$3,200,000
Total Appropriated:		\$0
Total City Project Cost:		\$3,200,000
Est. Project Balance: 10/01/2014		\$0

Current Status:

Future project. Funding needed.

Factors Effecting Timing/Completion of Project:

Funding, Agreement with Boone County, Completion of Rolling Hills, Schedule of MoDOT Stadium Extension, traffic growth.

Eligible Funding Sources:

Future Ballot

 FY
 Eligible Funding Sources
 Amount

 2018
 Future Ballot
 \$320,000

 2022
 Future Ballot
 \$2,880,000

 \$3,200,000
 \$3,200,000

Master Plan: CATSO



Keene St & St. Charle	s Rd Intersection
Improvement	

Description:

Addition of a northbound right turn lane on Keene Street at St. Charles Road intersection and pedestrian signals. Alternately, could consider a roundabout at this location at an estimated cost of approximately \$600,000.

Ward	Begin Design	Begin Construction
3	2020	2021
Eligible for Percent for A	rts?	No
Current Funding Request:		\$600,000
Total Appropriated:		\$0
Total City Project Cost:		\$600,000
Est. Project Balance: 10/01/2014		\$0

Current Status:

Future project. Funding needed.

Factors Effecting Timing/Completion of Project:

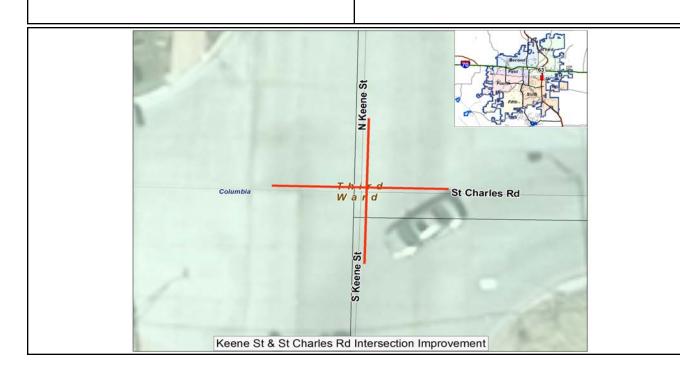
Funding, weather and easements

Eligible Fu	nding S	Sourc	ces:
-------------	---------	-------	------

Future Ballot

FY	Eligible Funding Sources	Amount
2020	Future Ballot	\$60,000
2021	Future Ballot	\$540,000
		\$600,000

Master Plan:



Maguire/Warren to New Haven - C00436

Description:

Maguire connection to Warren including reconstructing Warren to New Haven. Does not include major intersection improvements at New Haven.

Begin Ward Design		Begin Construction
6	2016	2020
Eligible for Percent for Arts?		No
Current Funding Reques	st:	\$3,898,320
Total Appropriated:		\$1,680
Total City Project Cost:		\$3,900,000
Est. Project Balance: 10/01/2014		\$0

Current Status:

Prelim design complete. Funding needed.

Factors Effecting Timing/Completion of Project:

funding for construction

Eligible Funding Sources:

future ballot

FY	Eligible Funding Sources	Amount
2016	Future FY 2015 Ballot	\$388,320
2020	Future FY 2015 Ballot	\$3,510,000
		\$3 898 320

Master Plan:

None

Sixth Ward	Lemone Industrial Blvd	New Haven Rd—Columbia	S Big-Timberlor
Ponderosa Sr N	Maguire Boulevard - to Warr	en and New Haven	

Nifong -Providence to Forum 4 Lane

Description:

Add additional lanes for approximately 5,400 LF of roadway. Many intersections, driveways, additional sidewalks etc.

Begin Ward Design		Begin Construction
5	2017	2020
Eligible for Percent for A	rts?	No
Current Funding Reques	st:	\$10,600,000
Total Appropriated:		\$0
Total City Project Cost:		\$10,600,000
Est. Project Balance: 10/01/2014		\$0

Current Status:

Future project. Funding needed.

Factors Effecting Timing/Completion of Project:

Funding

Eligible Funding Sources:

Future ballot

FY	Eligible Funding Sources	Amount
2017	Future FY 2015 Ballot	\$1,060,000
2020	Future FY 2015 Ballot	\$9,540,000
		\$10,600,000

Master Plan:

None

W Alfantoria W Alfang Blvd Peachtree Dr Peach Way	South Blud		account to the same of the sam
Peachtree Dr			Outer R
Peach Way	A Tr		Peachtree Dr
and the second s	Mitong Bou	abury br	

Northland Drive - Blue Ridge to Parker

Description:

Reconstruct entire roadway to current standards from Blue Ridge to Parker. Propose using neighborhood collector, Option "B" from subdivision regulations. Leave existing box culvert in place.

Begin Ward Design		Begin Construction
2	2020	2020
Eligible for Percent for A	irts?	No
Current Funding Reques	st:	\$3,775,000
Total Appropriated:		\$0
Total City Project Cost:		\$3,775,000
Est. Project Balance: 10/01/2014		\$0

Current Status:

Future project. Funding needed.

Factors Effecting Timing/Completion of Project:

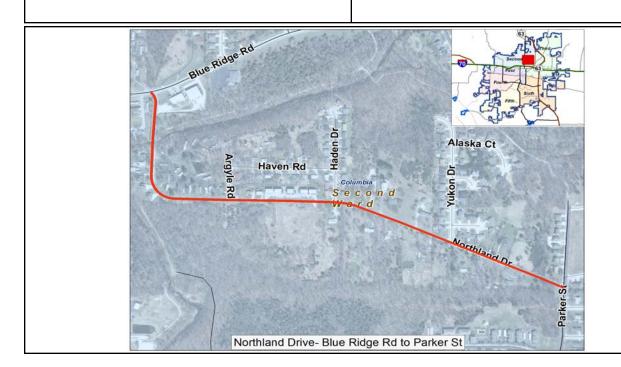
Weather and funding

Eligible Funding Sources:

Transportation Sales Tax, Capital Improvement Sales Tax

Master	Plan:
--------	-------

FY	Eligible Funding Sources	Amount
2020	Unfunded	\$3,775,000
		\$3,775,000



Stadium Extension East to I-70. C00408

Description:

Extension of Stadium Blvd eastward to I-70 @ St. Charles exit. 740 east corridor study known as EC-EIS. This project is to be coordinated with Ballenger over I-70 and other area improvements. Cost share project with Mo-DOT

Ward	Begin Design	Begin Construction
3, 6 2020		2020
Eligible for Percent for Arts?		No
Current Funding Request:		\$39,800,000
Total Appropriated:		\$0
Total City Project Cost:		\$39,800,000
Est. Project Balance: 10/01/2014		\$0

Current Status:

MoDOT is designing Stadium extension. City is to design Ballenger over I-70 to Richland. Funding needed.

Factors Effecting Timing/Completion of Project:

funding

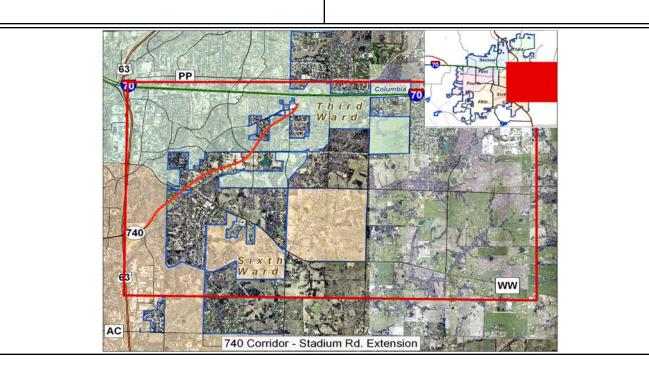
Eligible Funding Sources:

TST and future ballot

FY	Eligible Funding Sources	Amount
2020	Future Ballot	\$39,800,000
		\$39,800,000

Master Plan:

EC-EIS Record of Decision



Waco Rd at Brn	Station	Intersect	(incl.
roadC00435			

Description:

Re-construction of intersection of Waco Rd and Brown Station. Developer is designing, city will bid. Development Agreement project with Arbor Pointe Development.

Ward	Begin Design	Begin Construction
3	2020	2020
Eligible for Percent for A	No	
Current Funding Request:		\$200,000
Total Appropriated:	\$575,000	
Total City Project Cost:	\$775,000	
Est. Project Balance: 10/01/2014		\$575,000

Current Status:

Development agreement project- project is not warranted until county completes the extension of Waco Rd to Hwy 63. Funding needed.

Factors Effecting Timing/Completion of Project:

traffic growth, funding

Eligible Funding Sources:

County Revenue sharing

FY	Eligible Funding Sources	Amount
2020	Unfunded	\$200,000
		\$200,000

Master Plan:

None

Columbia Maco Rd Maco Rd	
Waco Road and Brown Station Road Intersection	

Detail Project Pages

6-10 Years

- 4	$E \cap A$
	574
	<u></u>

West Boulevard & Stewart Roundabout	Ward	Begin Design	Begin Construction
	4	2018	2020
Description: Roundabout at West Boulevard and Stewart intersection	Eligible for Percent for Arts? Current Funding Request:		No \$450,000
	Total Appropriated:		\$0
	Total City Project Cost:		\$450,000
	Est. Project Balance: 1	0/01/2014	\$0

Current Status:

Future project. Funding needed.

Factors Effecting Timing/Completion of Project:

Should be constructed before Broadway is improved between Garth and West Boulevard. Weather and Funding.

Future Ballot

FY	Eligible Funding Sources	Amount
2018	Future Ballot	\$450,000
		\$450,000

Master Plan:



Audubon Dr Sdwlk-Shepard Blvd-N Azalea	Ward	Begin Design	Begin Construction
	6	2020	2022
Description: Construct a 5' wide sidewalk on Audubon Drive from Shepard Blvd to N of North Azalea			No \$152,000
	Total Appropriated:		\$0
	Total City Project Cost:		\$152,000
	Est. Project Balance: 10	01/2014	\$0

Future project. Funding needed.

Factors Effecting Timing/Completion of Project:

Weather and Funding

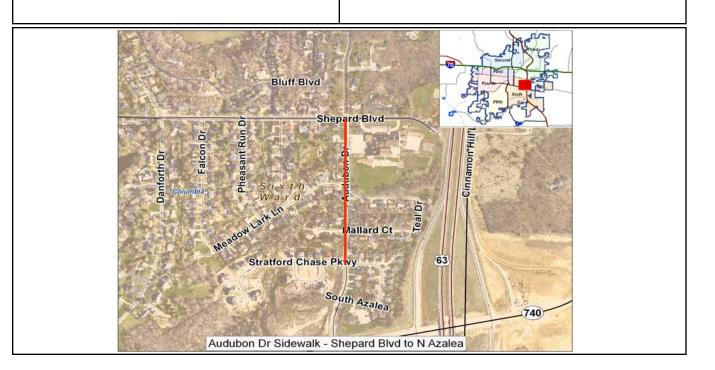
Eligible Funding Sources:

Future ballot, Capital improvement sales tax

FY	Eligible Funding Sources	Amount
2020	Unfunded	\$152,000
		\$152,000

Master Plan:

Sidewalk Master Plan



Broadway & 5th Sdwlk-Intrsctn Imprvmts

Description:

Construction of intersection beautification project with planters and brick crosswalk delineation similar to other intersections on Broadway. Project includes the addition of left turn lanes on Broadway by adjusting lanes and removing 8 metered parking spaces.

Ward	Begin Design	Begin Construction
1	2020	2020
Eligible for Percent for A	No	
Current Funding Reques	\$375,000	
Total Appropriated:	\$0	
Total City Project Cost:	\$375,000	
Est. Project Balance: 10/01/2014		\$0

Current Status:

Future project. Funding needed.

Factors Effecting Timing/Completion of Project:

Funding

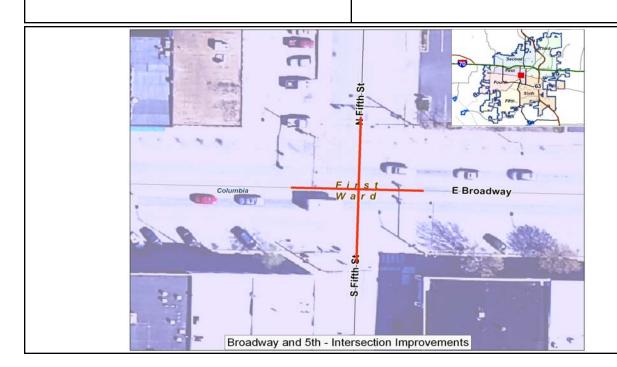
Eligible Funding Sources:

Future ballot, capital improvement sales tax, transportation sales tax

Master Plan:

none

FY	Eligible Funding Sources	Amount
2020	Unfunded	\$375,000
		\$375,000



Bus Loop 70 Sdwlk- Garth Av-Providence	Ward	Begin Design	Begin Construction
	1	2020	2020
Description: Construct a 5' wide sidewalk on Business Loop 70 from Garth Avenue to Providence	Eligible for Percent for Arts? Current Funding Request:		No \$325,000
	Total Appropriated:		\$0
	Total City Project Cost:		\$325,000
	Est. Project Balance: 10/0	1/2014	\$0

Future project. Funding needed.

Factors Effecting Timing/Completion of Project:

Funding

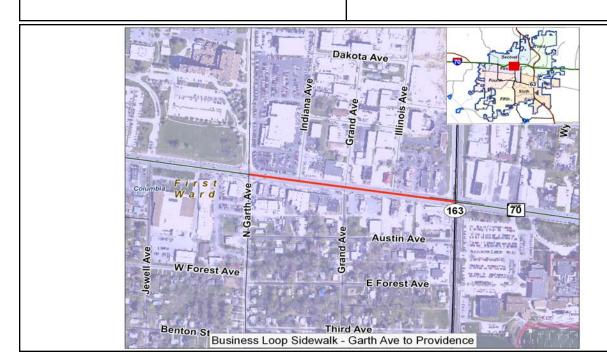
Eligible Funding Sources:

future ballot, capital improvement sales tax, transportation sales tax

Master Plan:

Sidewalk Master Plan

FY	Eligible Funding Sources	Amount
2020	Unfunded	\$325,000
		\$325,000



Est. Project Balance: 10/01/2014

\$0

Bus Loop 70 Sdwlk-Providence to Rangeline	Ward	Begin Design	Begin Construction
- 3	1	2020	2020
Description: Construct a 5' wide sidewalk on Business Loop 70 from Providence Rd to Rangeline Street	Eligible for Percent for Arts? Current Funding Request:		No \$410,000
	Total Appropriated:		\$0
	Total City Project Cost:		\$410,000

Current Status:

Future project. Funding needed.

Factors Effecting Timing/Completion of Project:

Funding

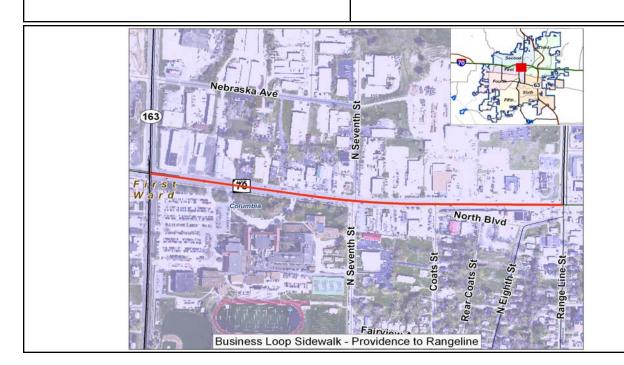
Eligible Funding Sources:

capital improvement sales tax, transportation sales tax, future ballot

Master Plan:

Sidewalk Master Plan

FY	Eligible Funding Sources	Amount
2020	Unfunded	\$410,000
		\$410,000



Hominy Trail Connection	Ward	Begin Design	Begin Construction
	6	2020	2020
Description: Includes a combination of 8' concrete trail and shared	Eligible for Percent for Arts? Current Funding Request:		No
roadway connecting from Pepper Tree Lane in the Shepard Neighborhood to the Hominy trail. Also connects the Shepard Neighborhood to the East	Total Appropriated:	quest:	\$180,000 \$0
Broadway retail area.	Total City Project Co	ost:	\$180,000
	Est. Project Balance	: 10/01/2014	\$0

1/14/14: Future project-unfunded. Not selected for GetAbout Round 2.

Factors Effecting Timing/Completion of Project:

Funding, Weather and Easements

Unfunded

FY	Eligible Funding Sources	Amount
2020	Unfunded	\$180,000
		\$180,000

Master Plan:

2008 GetAboutPlan; 2010 Trails Master Plan

Columbia Sixth Ward	Benin Tri
Randy Ln Audubon Dr. Hominy Trail Connection	

Est. Project Balance: 10/01/2014

\$0

Oakland Sidewalk: Vandiver north to exist. sdwlk	Ward	Begin Design	Begin Construction
Cavin	3	2020	2020
Description: Construction of a sidewalk on the west side of Oakland Gravel Road from Vandiver Drive northward	Eligible for Percent for Current Funding Req		No \$300,000
to Grizzly Court	Total Appropriated:		\$0
	Total City Project Cos	st:	\$300,000

Current Status:

Future project. Funding needed.

Factors Effecting Timing/Completion of Project:

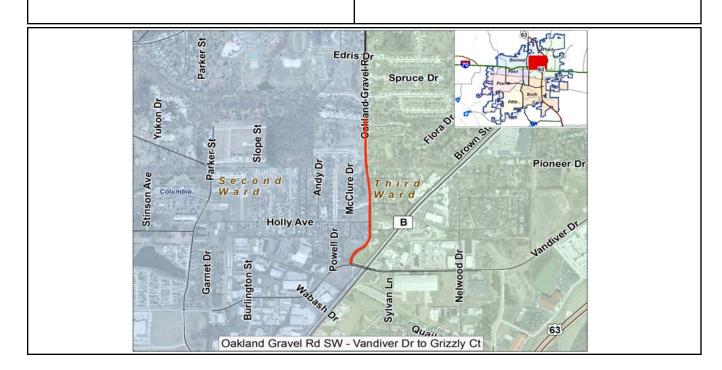
Funding

Eligible Funding Sources:

Capital Improvement Sales Tax

FY	Eligible Funding Sources	Amount
2020	Unfunded	\$300,000
		\$300,000

Master Plan:



Primrose Drive Sidewalk	Ward	Begin Design	Begin Construction
	2	2020	2020
Description: Construction of a 5-foot sidewalk on the north side of	Eligible for Percent for Arts?		No
Primrose Drive from Stadium Blvd to Sunflower St.	Current Funding Requ	uest:	\$615,000
	Total Appropriated:		\$0
	Total City Project Cost:		\$615,000
	Est. Project Balance:	10/01/2014	\$0

Future Project. Funding needed.

Factors Effecting Timing/Completion of Project:

Funding, easements, weather

Eligible Funding Sources:

Capital improvement sales tax, future ballot, transportation sales tax.

Master Plan:

FY	Eligible Funding Sources	Amount
2020	Unfunded	\$615,000
		\$615,000



Shepard Blvd Sdwlk - Old 63 to Danforth	Ward	Begin Design	Begin Construction
	6	2020	2022
Description: Construct a 5' wide sidewalk on Shepard Boulevard	Eligible for Percent for	Arts?	No
from Old 63 to Danforth	Current Funding Request:		\$111,000
	Total Appropriated:		\$0
	Total City Project Cost:		\$111,000
	Est. Project Balance: 10	0/01/2014	\$0

Future project. Funding needed.

Factors Effecting Timing/Completion of Project:

Weather and Funding

Eligible Funding Sources:

Capital improvement sales tax, transportation sales tax.

Master Plan:

Sidewalk Master Plan

FY	Eligible Funding Sources	Amount
2020	Unfunded	\$111,000
		\$111,000



West Boulevard Sidewalk: Ash St.	to
Worley St.	

Description:

Construction of a sidewalk on the east side of West Boulevard from Ash Street to Worley Street and a landscaped median from Hope to Broadhead.

Ward	Begin Design	Begin Construction
1	2020	2020
Eligible for Percent for A	Arts?	No
Current Funding Reques	st:	\$900,000
Total Appropriated:		\$0
Total City Project Cost:		\$900,000
Est. Project Balance: 10	/01/2014	\$0

Current Status:

Future project. Funding needed.

Factors Effecting Timing/Completion of Project:

Funding

Eligible Funding Sources:

Capital improvement sales tax

FY	Eligible Funding Sources	Amount
2020	Unfunded	\$900,000
		\$900,000

Master Plan:

No

lreland (Ct Tammy Ln	Hardin Do Second Sixth Sixth	
Auburn Ln	Again St	W-Worley-st	
Fowe St R Columbia	Fi st Ward	Broadhead St	
W.A.	sh.St.	Anderson Ave Ridge	
Gary St We	TO US OF STREET	Worley St.	

MM-Curtis - Burnam to Kentucky	Ward	Begin Design	Begin Construction
	1	2024	2024
Description: Reconstruct Curtis, Burnam to Kentucky	Eligible for Percent for Arts? Current Funding Request:		No \$126,000
	Total Appropriated:		\$0
	Total City Project Cost:		\$126,000
	Est. Project Balance: 10/0	1/2014	\$0

Future project. Funding needed.

Factors Effecting Timing/Completion of Project:

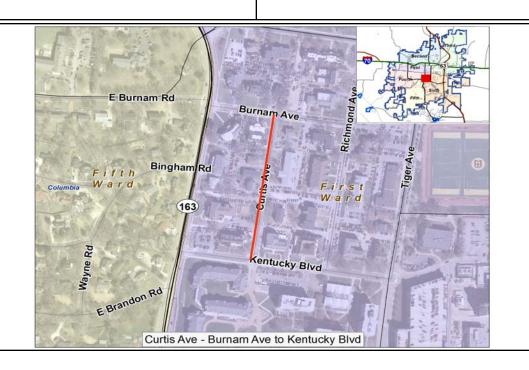
Funding and Weather

Eligible Funding Sources:

Capital Improvement Sales Tax, Future Ballot

FY	Eligible Funding Sources	Amount
2024	Unfunded	\$126,000
		\$126,000

Master Plan:



MM-Garth Avenue: BL 70 to Thurman	Ward	Begin Design	Begin Construction
	1 & 2	2020	2020
Description: Major maintenance of a concrete street. Diamond grinding of Garth Avenue from Business Loop 70 to Thurman	Eligible for Percent for Arts? Current Funding Request: Total Appropriated:		No \$3,950,000 \$0
	Total City Project Cost:		\$3,950,000
		14/2044	
	Est. Project Balance: 10/0	71/2014	\$0

Future Project. Funding needed.

Factors Effecting Timing/Completion of Project:

funding

Eligible Funding Sources:

Capital improvement sales tax

FY Eligible Funding Sources 2020 Future FY 2015 Ballot		Eligible Funding Sources	Amount
		Future FY 2015 Ballot	\$3,950,000
			\$3,950,000

Master Plan:

None

Sea Eagle Dr Blue Ridge Proctor-Dr Second de Sumba	
W Texas Ave W Texas Ave Nebraska Ave	
Mikel St Ward W Worley, St	

Streets, Sidewalks and Major Maintenance 10+ Year Projects

	Project Name	Ward
S	treets	
1	Atkins & Gary Street [ID: 19]	2
2	Ballenger Ln - Ria to Mexico Gravel [ID: 22]	3
3	Barberry Av: Hibiscus Dr-Mayberry Dr [ID: 24]	2
4	Bearfield and Nifong Int Imprvmnt [ID: 194]	5
5	Bearfield Rd; Clear Creek-Gans Road [ID: 25]	6
6	Bearfield Rd; Nifong-Clear Creek [ID: 26]	6
7	Bernadette Dr: I-70 Dr SW-Fairview Rd [ID: 27]	2
В	Bethel & Green Meadows Int Imprvmnt [ID: 186]	5
9	Bethel & Southampton Int Imprvmnt [ID: 185]	5
10	Bethel Church Rd - K-Old Plank Rd [ID: 28]	5
11	Blackfoot Rd - Rt E 3,500 ft. North (4 Lane Upgrd) [ID: 29]	2
12	Blackfoot Rd - Rt E N 3,500 Ft C00130 [ID: 30]	2
13	Bluff Creek Drive Bridge [ID: 32]	6
14	Broadway & College intersect capacity improvemt [ID: 1471]	1,6
15	Brown Sch Rd-Creasy Sprngs Rd-Providence [ID: 37]	2
16	Brown Sch Rd-Providence to Hwy 763 (4 lanes) [ID: 36]	2
17	Clark Ln - PP-St. Charles Road (4 Lanes) [ID: 46]	3
18	Crabapple Ln - Old Mill Cr Rd-Sinclair Rd [ID: 47]	5
19	Creasy Springs & Texas Int Imprvmnts [ID: 204]	2
20	Creekwood Prkwy-Gldn Bear Dr-Vandvr Dr [ID: 50]	3
21	Derby Rdg & Brown Sch Rd Intersection Imp [ID: 198]	2
22	Derby Rdg & Smiley Intersection Imprvmnt [ID: 199]	2
23	Derby Rdg Dr - Brown Sch Rd-Harvestor Rd [ID: 52]	2,3
24	Dublin Av - Scott Blvd-Terminus [ID: 54]	4
25	East Blvd - Bus Loop 70 to Conley (TDD) [ID: 55]	3
26	Edenton & Brown Sch Rd Int Imprvmts [ID: 201]	3
27	Elm Street Extension [ID: 247]	1
28	Forum & Southampton Intersection Imprv [ID: 192]	5
29	Gans Rd:Providence-Bearfld Rd [ID: 62]	6
30	Gans Rd:Providnc-Bearfild Rd (4 Ln Upg) [ID: 63]	6
31	Gans Rd:US 63 Intrchg-Bearfield [ID: 65]	6
32	Gans Rd:US 63 Intrchg-Bearfield (4 Ln Upg) [ID: 64]	6
33	Garth & Texas Intersection Imprv [ID: 205]	2
34	Gillespie Bridge Rd. Over Perche Creek [ID: 70]	4
35 36	Grace Ln-Richland to WW (4 Lane Upgrade) [ID: 74]	3
36	Hackberry Dr - Providence Rd-Hwy 763 [ID: 76]	2
37	Hanover Blvd - Olympic Blvd to Rice Rd [ID: 77]	3
38 20	Harvester Rd-Hwy 763 to R.I. Wilson Memorial Dr. [ID: 79]	2, 3
39 40	Heriford Drive - Parker St to Route B [ID: 80] Howard Orchard Road Improvement [ID: 1765]	2 Outside City
1 0 41	Keene & St. Charles Intrsctn Improvet [ID: 1763]	3
+ i 42	Lake of the Woods Rd. & St Charles Rd. Intersect [ID: 200]	3
43	Lake Ridgeway Dr - Clark Ln-Vandiver Dr [ID: 87]	3
44	Lakeshore Dr - Harvester Rd-Prathersville Rd [ID: 88]	3
45	Mexico Grvl Rd - US 63 to Vandiver (4 lane) [ID: 95]	3
46	Mexico Grvl Rd - Vandiver-PP (4 Ln Upg) [ID: 94]	3
47	Nifong - Old Mill Cr. Rd. to Scott Blvd (4 lane up [ID: 1533]	5
48	Nifong: Forum to Old Mill Creek Rd. (4 In upgrade) [ID: 1534]	5
49	Northwest Loop-Creasy to Providence [ID: 100]	2
	Oakland & Brwn Sch Rd Intrsctn Imprvmts [ID: 197]	3
50	Oakianu & Diwn Sch Ku inuscui inibivinis nd. 1971	.3

Streets, Sidewalks and Major Maintenance 10+ Year Projects

	Project Name	Ward
St	treets	
52	Old 63/Shepard Intrsctn Imprvmt [ID: 195]	6
53	Old Plank Road - S. Providence to Forum Blvd. [ID: 102]	5
54	Palmer Road - PP to Route Z [ID: 103]	3
55	Phillips Farm Rd - Southampton to Ponderosa [ID: 105]	6
6	Prathersville Rd - Providence Rd to Hwy 763 [ID: 107]	2
7	Proctor Dr - Bear Creek to Creasy Springs Rd [ID: 1024]	2
8	Providence Rd-Blueridge to Brwn Sch (4 Ln) [ID: 108]	2
9	Providence Rd-Burning Bush Rd to VV [ID: 109]	2
0	Providence Rd-Vandiver to Blue Rdg (4 Ln Upg) [ID: 111]	2
1	Providence Rd/Texas Intrsctn Improvmnts [ID: 206]	2
2	Providence Road- Smiley to Brown School [ID: 1517]	2
3	Rangeline -Wilkes to Business Loop [ID: 1126]	1
4	Rice Road - Hanover to Ballenger Lane [ID: 1511]	3
5	Rock Quarry & Nifong Intrsctn Imprvmt [ID: 193]	6
6	Rock Quarry Nifong to Gans Road C00027 [ID: 117]	6
7	Rock Quarry Rd-Nifong to Grindstone Prkwy C00069 [ID: 116]	6
8	Rolling Hills Road (4 lane) [ID: 119]	6
9	Scott @ I-70 Interchange- Construction [ID: 85]	2
0	Scott Blvd:Brookview-KK (4 Ln Upg) [ID: 126]	5
'1	Scott Blvd:I-70 Dr NW to State Hwy E [ID: 130]	2
2	Scott Blvd:Vawter Sch Rd-Brookvw Terr (4 Ln) [ID: 123]	4, 5
3	Silvey St - W Worley to I-70 Drive SW [ID: 131]	2
4	Sinclair - Nifong S 9,000 Ft [ID: 132]	5
5	Sinclair - Rte K Northward 6,700 Feet [ID: 133]	5
'6	Smiley Lane-W End to Northwest Loop [ID: 134]	2
7	Southampton Dr - Sinclair to 1000 ft eastward [ID: 136]	5
8	St Charles & Clark Int Imprvmnt [ID: 189]	3
9	St Charles & Richland Int Imprvmnts [ID: 202]	3
0	Stadium-Audubon Intersection Improvements [ID: 1356]	6
31	Starke Av - US 63 to Brown Station Rd [ID: 139]	3
2	Van Horn Tavern Rd - UU to I-70 Drive SW [ID: 148]	2
3	Vandiver - Route B to US 63 (4 Ln Upg) [ID: 151]	3
4	Vandiver @ 63 Intchg (4 Ln Upg) [ID: 149]	3
5	Waco Rd - Brwn Stn-Oakland Gr Rd (4 Ln Upg) [ID: 153]	3
86	Waco Rd - Route B-Rogers Rd [ID: 154]	3
37	Waco Road: Oakland to Arbor Point Sub. div. [ID: 1537]	3
8	Woodhaven Dr - Gans Rd to Nifong Blvd. [ID: 157]	6
9	Woodridge Dr - St Charles Rd to Terminus [ID: 158]	3
0	Wyatt & Thompson Intrsctn Imprvmnts [ID: 203]	3
)1	Wyatt - Mexico Grvl Rd to Palmer Road [ID: 159]	3
Si	idewalks	
)2	Ash Street Sidewalk: Pershing to West Blvd [ID: 1208]	1
3	Bernadette Dr Sdwlk-Ash to Stadium [ID: 243]	2
4	Bourn Av Sdwlk-W Broadway-Rollins Rd [ID: 241]	2
)5	Bray Av Sidewalk - Fairview Rd-Subella [ID: 232]	4
)6	Broadway Sdwlk - Maplewood-W Blvd [ID: 211]	4
	Broadway Sdwlk - Stadium Blvd to Manor [ID: 210]	4
١/	A many many managers and the many many many many many many many many	•
	Burnam Rd sidewalk: Clarkson to Providence Rd IID: 18351	5
)7)8)9	Burnam Rd sidewalk: Clarkson to Providence Rd [ID: 1835] Bus Loop 70 Sdwlk - 7th St to Rangeline [ID: 214]	5 1

Streets, Sidewalks and Major Maintenance 10+ Year Projects

	Project Name	Ward					
Si	dewalks						
101	Concord St Sdwlk - Arlington to Yorktown [ID: 242]	4					
101	Elletta Avenue: Rangeline to existing sidewalk [ID: 1836]	2					
102	Forum Blvd Sdwlk - Nifong to Mill Creek [ID: 231]	5					
103	Garden Dr Sdwlk - I-70 NW to Valley Vw Park [ID: 230]	2					
105	Garth Ave: Worley to south Sexton [ID: 1833]	1					
106	Hulen Dr Sdwlk - Bayonne Ct to Ridgefield Rd [ID: 240]	4					
107	I-70 Dr SE Sdwlk - 63 Connector to Hillsdale [ID: 224]	3					
108	I-70 Dr SW Sdwlk - BL 70 to Stadium Blvd [ID: 223]	2					
109	Lenoir Woods Sidewalk [ID: 1768]	6					
110	Leslie Ln Sdwlk - N Garth Av to Newton Dr [ID: 238]	2					
111	Longview Sidewalk [ID: 1124]	4					
112	Maplewood Dr Sdwlk - Rollins Rd-Princeton Dr [ID: 235]	4					
113	Maplewood Dr Sdwlk - W Broadway-Rollins Rd [ID: 234]	4					
114	Mikel St Sdwlk - Orange St to Clayton St [ID: 237]	2					
115	Nifong Blvd Sdwlk - Sinclair Rd-Country Wds [ID: 218]	5					
116	Old Route K Sidewalk [ID: 1771]	5					
117	Paris Rd Sdwlk - BL 70 to Edwards Court [ID: 226]	3					
118	Pershing Rd Sdwlk - Gary to Pearl Av [ID: 236]	2					
119	Proctor Dr Sdwlk - Bear Cr Village Sbdvsn [ID: 244]	5					
120	Providence Rd Sdwlk- Green Meadows to Recreation [ID: 221]	5					
121	Rock Quarry Rd Sdwlk:Stadium Blvd-Hinkson [ID: 225]	6					
122	Rollins Rd Sdwlk:Stadium -Bourn [ID: 229]	4					
123	Rothwell Dr Sdwlk:Rollins Rd to W Broadway [ID: 233]	4					
124	Stadium Blvd Sdwlk - Bus Loop 70-Sunflower [ID: 217]	2					
M	Major Maintenance						
125	MM-Southampton Dr - Forum to Royal Lytham [ID: 1786]	5					

125 Projects

This Page Intentionally Left Blank

Parks and Recreation Capital Projects

Planning

Long term capital planning in the Parks and Recreation Department takes place for three categories of capital projects; (1) parks, (2) trails and greenbelts, and (3) recreation facilities. Staff uses master plans, the recommendations of the Parks and Recreation Commission, and public input to assist in the planning process. In addition to the large easily identifiable projects, staff has established a generic "annual needs" program which provides funding for projects that are desirable, necessary, and meet needs identified in a master plan, although a specific project may not be identified at this point in time.

The long term capital plan is guided by the Parks, Recreation and Open Space Master Plan. This ten-year planning document was updated in 2013 after extensive public input was sought. Staff conducted many public and focus group meetings to ascertain citizens' recreation facility needs. Public hearings were held by both the Parks and Recreation Commission and the City Council prior to the adoption of the Master Plan in October 2013.

The long term capital plan for trails and greenbelts is derived from both the Metro Greenbelt/Trails Plan and the Parks, Recreation and Open Space Master Plan. Public input played a key role in the development of the recommendations made in both of these planning documents. Public hearings were held by the Park and Recreation Commission, the Planning and Zoning Commission, and City Council as part of the approval process of the Metro Greenbelt/Trails Plan.

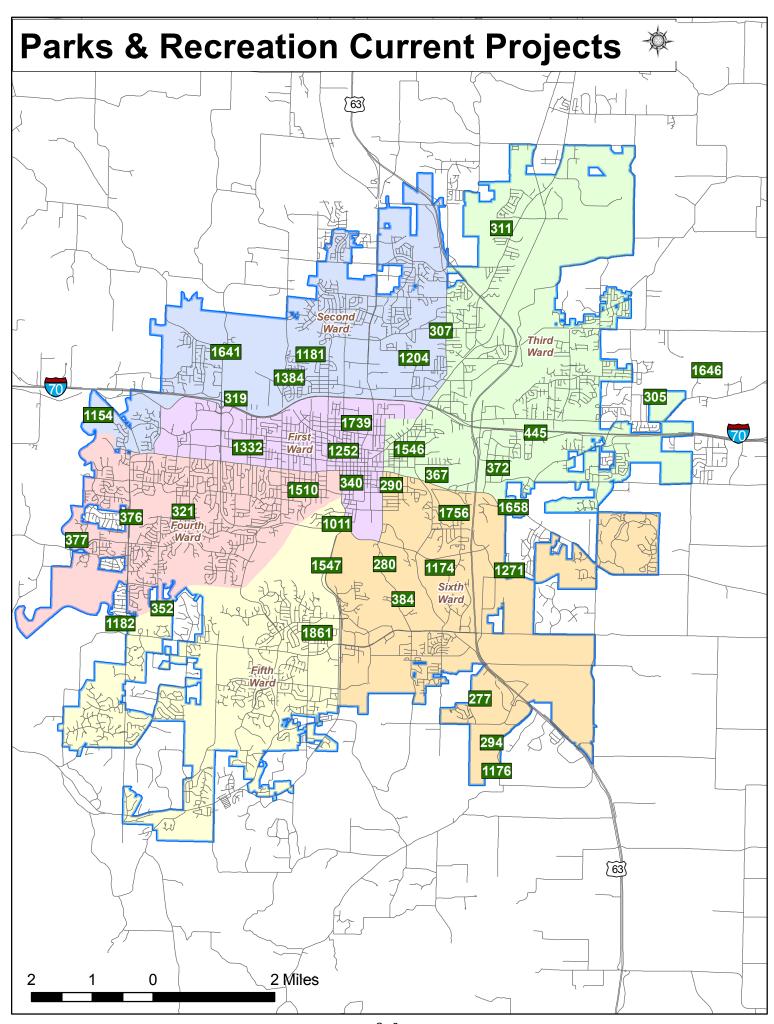
Parks and Recreation staff periodically reviews the condition of the various facilities used to provide recreation programs and services. Citizens also provide feedback on needed improvements and/or enhancements to these facilities. The capital plan for these facilities is developed using such input, as well as guidance from the Parks, Recreation and Open Space Master Plan.

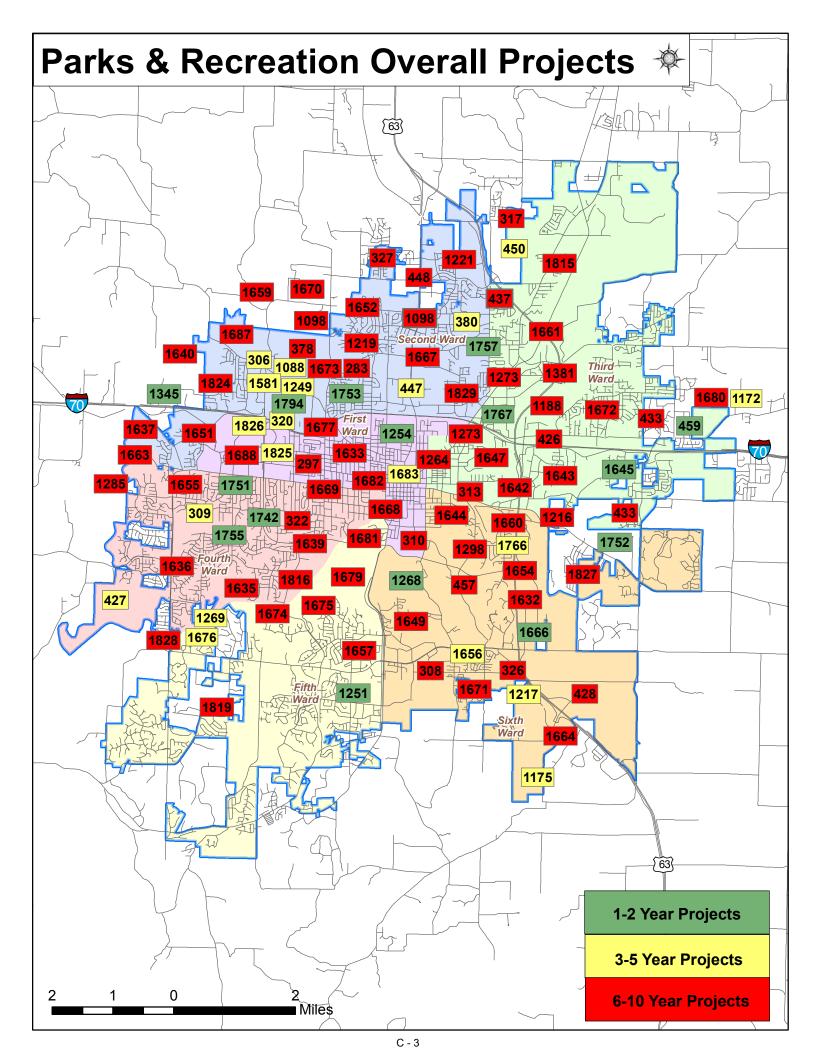
Funding

Capital projects are funded with a temporary one-eighth cent parks sales tax. This tax was first effective in April 2001 and has been extended every five years by voters. The current tax will expire April 2016. Voters will be asked to extend the tax prior to this time. This tax is the primary funding source for the department.

Another CIP funding source is the Recreation Services User Fees. A portion of fees paid by park users are set aside to provide funding for capital projects at recreational facilities. Additionally, fees charged at the City's two golf courses and the Activity & Recreation Center (ARC) may only be used for those facilities.

Staff is continuously searching for funding opportunities through various grants and donations. Grants have provided significant funding for the parks and trail system in Columbia.





Parks and Recreation CIP Projects

Project Name	Status	Ward	Begin Construc- tion	Total Appro- priated	Funding Still Needed	Unfunded/ Future Ballot Amount
Annual						
Parks Projects						
 2010 PST Land Acq: Neighbrhd Parks C00510 [ID: 1383] 2010 PST Land Acq: Prks, Grnwys, Natural Ar C00486 [ID: 1382] Annual City/School Park Improvement C00249 [ID: 257] Annual Land Acq [ID: 1812] Annual Park Acquisition/Land Preservation C40145 [ID: 258] Annual Park Improv - Major Maint. Programs C00056 [ID: 259] Annual Park Roads & Parking Improvements C00242 [ID: 260] 	On-going On-going On-going On-going On-going On-going	City wide Citywide Citywide Citywide Citywide Citywide Citywide Citywide	2013 2012 2017	\$375,000 \$1,028,780 \$240,000 \$0 \$2,005,453 \$10,805 \$1,537,177	\$300,000	\$125,000 \$1,500,000 \$655,000 \$750,000
Greenbelt/Trails						
8 2010 Annual Trail Program C00561 [ID: 1344] 9 Annual Trails [ID: 1813] 10 Greenbelt/Open Space/Trail Acq & Devlpmt C40113 [ID: 370]	On-going On-going On-going	Citywide Citywide Citywide	2013 2017	\$250,000 \$0 \$907,111	\$125,000	\$625,000
10 Projects				\$6,354,326	\$425,000	\$3,655,000
Project Name	Status	Ward	Begin Construc- tion	Total Project Cost	Funding Still Needed	Unfunded/ Future Ballot Amount
Current						
Parks Projects						
20 South Regional Park - Gans/Philips Phase I C00518 [ID: 1176] 21 South Regional Park - Philips Phase I C00279 [ID: 277] 22 Stephens Lake Park Developmnt - Phase I C00095 [ID: 367] 23 Strawn Road Park Development: Phase I C00560 [ID: 1154] 24 Waters-Moss Park: Phase I Development C00519 [ID: 1174]	In Service Ready to Close In Service Final Design Final Design Construction Construction Final Design In Service Construction In Service Construction	3 2 1 6 3 & 5 2 2 1 1 4 1 5 Outside city limits City wide 3 1 5 6 6 3	2014 2014 2010 2014 2013 2009	\$839,274 \$20,000 \$130,000 \$40,346 \$187,871 \$118,000 \$300,000 \$518,000 \$109,110 \$117,654 \$175,000 \$150,000 \$135,128 \$120,215 \$200,000 \$250,000 \$30,000 \$10,000 \$17,750,397 \$455,113 \$2,818,361 \$125,000 \$605,000	\$207,000 \$50,000	\$207,000
Greenbelt/Trails						
25 Bear Creek Trail Restroom-Garth Access C00562 [ID: 1181] 26 GNM: Hominy Trail:Woodridge Park-Clark Ln C00362 [ID: 445] 27 Grindstone Crk Trl: GNArea-Confluence C00472 [ID: 1271] 28 Hinkson Cr-Grindstone Trailhead Restroom C00563 [ID: 384] 29 Hinkson/Capen Bridge Improvements C00520 [ID: 1547] 30 Hominy Brnch Trail:Stphens-Woodridge Ph I C00282 [ID: 372]	Construction Final Design Final Design Preliminary Design Construction In Service	2 3 6 6 6 3 & 6	2014 2014	\$100,000 \$295,211 \$1,570,000 \$115,000 \$200,000 \$1,820,000		

Parks and R	ecreation C	IP Projec	ts			
Project Name	Status	Ward	Begin Construc- tion	Total Project Cost	Funding Still Needed	Unfunded/ Future Ballot Amount
Current						
Greenbelt/Trails						
MKT Parkway Improvements and Bridge C00034 [ID: 352]	In Service	4, 5	2010	\$682,004		
2 Scott's Brnch Ph I:Bonnie View-Scott Blvd C00422 [ID: 376]	In Service	4, 3	2010	\$772,000		
Scott's Brnch Ph II: Chapel Pedwy-Perche Cr C00461 [ID: 377]	Construction	4	2012	\$200,000		
33 Projects			\$	15,003,684	\$257,000	\$207,000
1-2 Years						
1-2 16415						
Parks Projects						
Albert-Oakland Park: AOFAC SCS Structure - C00590 [ID: 1757]	Proposed	2	2015	\$150,000	\$150,000	
Barberry Neighborhood Park Development - C00591 [ID: 1345]	Proposed	2	2015	\$125,000		
Concessions Trailer [ID: 1853] Cosmo Rec Area: Irrigation Improvements [ID: 1794]	Proposed Proposed	6 2	2015 2016	\$20,000 \$100,000	\$100,000	
Cosmo-Bethel: Tennis Lights & Park Improvent-C00592 [ID: 1251]	Proposed	5	2015	\$150,000	φ100,000	
Downtown Optimist Park Improvements - C00593 [ID: 1254]	Proposed	1	2015	\$50,000		
Fairview Park: Tennis Court Resurfacing [ID: 1755]	Proposed	4	2016	\$30,000	\$30,000	
LOW Golf Course Clubhouse Renovation [ID: 459]	Proposed	3	2016	\$100,000	\$100,000	
Nifong Park: Replmnt of Maplewood home roof-C00594 [ID: 1666]	Proposed	6	2015	\$40,000		
Parkade Park Improvements - C00595 [ID: 1753]	Proposed	2	2015	\$30,000	\$5,000	
Shepard Park Playground Replacement - C00596 [ID: 1752]	Proposed Proposed	6 1 o t	2015	\$35,000	\$5,000	
Smithton Playground Surface Replacement - C00597 [ID: 1751] Woodridge Park: Playground and Trail Improvements [ID: 1645]	Proposed	1st 3	2015 2015	\$30,000 \$213,000	\$213,000	
Greenbelt/Trails						
GNM: Clark Lane West, Hinkson Trail/Pedway C00570 [ID: 1767] P	reliminary Design	3	2016	\$965,325	\$735,325	
GNM: County House Trail/Pedway Phase 2 West [ID: 1742] PMKT Trail: Building/Restroom Improvements - C00598 [ID: 1268]	reliminary Design Proposed	4 4	2016 2015	\$445,000 \$100,000	\$400,500	
16 Projects				\$2,583,325	\$1,738,825	\$0
2 F V						
3-5 Years						
Parks Projects						
ADA Compliance Phase II [ID: 1820]	Proposed	Citywide	2017	\$207,000	\$207,000	\$207,000
Antimi Sports Complex: Add T-ball Field Lights [ID: 1088]	Proposed	2	2017	\$125,000	\$125,000	\$125,000
Antimi Sports Complex: Field Improvements [ID: 1249] Atkins: Complete 5 Field Baseball Complex [ID: 450]	Proposed Proposed	2 3	2017 2018	\$475,000 \$1,050,000	\$475,000 \$1,050,000	\$475,000 \$1,050,000
Battle Ave Park Development [ID: 1172]	Proposed	Outside City	2016	\$350,000	\$350,000	\$350,000
Bonnie View Park: Phase II Improvements [ID: 309]	Proposed	4	2017	\$135,000	\$135,000	\$135,00
Clary-Shy Community Park: Shelter [ID: 1825]	Proposed	1	2017	\$125,000	\$125,000	\$125,00
Cosmo Rec Area: Athletic Field Lighting [ID: 1826]	Proposed	2	2019	\$250,000	\$250,000	\$250,00
Cosmo Rec Area: Shelters Replacement [ID: 320]	Proposed	2	2017	\$325,000	\$325,000	\$325,00
Douglass Park: Shelter, Playground and Skate Spot [ID: 1683]	Proposed	1	2017	\$350,000	\$350,000	\$350,000
LAN Golf Course Driving Range/Course Improvements [ID: 306]	Proposed	2	2017	\$90,000	\$90,000	#450.00
Neighborhood Park Dev - Priority 1 (TBD) [ID: 1817]	Proposed	TBD 6	2017	\$150,000	\$150,000	\$150,000
Philips/Gans: Park Development Phase II [ID: 1175] Philips/Gans: Indoor Sports Center [ID: 1217]	Proposed Proposed	6 6		\$3,000,000 \$3,000,000	\$3,000,000 \$3,000,000	\$3,000,000 \$3,000,000
Rock Quarry Park: Park & Trail Improvements [ID: 1656]	Proposed	6	2018	\$200,000	\$200,000	\$200,000
Greenbelt/Trails						
Bear Cr Tr-Hrd Surface Wash/Prblm [ID: 447]	Proposed	2	2018	\$710,000	\$710,000	\$710,000

Parks and Recreation CIP Projects

Project Name	Status	Ward	Begin Construc tion	Total - Project Cost	Funding Still Needed	Unfunded/ Future Ballot Amount
3-5 Years						
Greenbelt/Trails						
17 Bear Creek Trail-Blue Ridge Rd-Lange [ID: 380]	Proposed	2	2018	\$950,000	\$950,000	\$950,000
18 Cosmo Park Trail-Stadium Diverging Diamond to BCT [ID: 1581]	Proposed	2	2018	\$700,000	\$700,000	\$700,000
19 GNM: Shepard to Rollins Trail/Pedway C00572 [ID: 1766]	Preliminary Design	6	2017	\$1,740,000	\$1,684,000	
20 MKT Bridge Replacements: #2, 7, & 8 [ID: 1269]	Proposed	4,5	2017	\$380,000	\$380,000	\$380,000
21 MKT Trail: Scott Blvd Improvments [ID: 1676]	Proposed	5	2017	\$40,500	\$40,500	\$40,500
22 Perche Cr Trail Phase I: MKT to Chapel Hill [ID: 427]	Proposed	4,5	2018	\$2,000,000	\$2,000,000	\$2,000,000
22 Projects			9	16,352,500	\$16,296,500	\$14,522,500

6-10 Years

Parks Projects

Albert-Oakland Park: Enclose Pool w/Air Structure [ID: 1221]	Proposed	2	2022	\$125,000	\$125,000	\$125,000
2 Albert-Oakland Park: Tennis/Pickleball courts [ID: 1381]	Proposed	2	2021	\$400,000	\$400,000	\$400,000
3 American Legion Park: Shelter, RR, Playground [ID: 1216]	Proposed	3	2020	\$375,000	\$375,000	\$375,000
4 Aquatic Facility [ID: 428]	Proposed	6	2023	\$4,000,000	\$4,000,000	\$4,000,000
5 ARC Gym/Fitness Expansion [ID: 297]	Proposed	1	2021	\$2,800,000	\$2,800,000	\$2,800,000
6 Atkins: Park Development-Future phases [ID: 317]	Proposed	3	2023	\$3,553,000	\$3,553,000	\$3,553,000
7 Boxer Park Development [ID: 1667]	Proposed	2	2024	\$60,000	\$60,000	\$60,000
8 Cosmo Rec Area: Northeast Quarry Area [ID: 1673]	Proposed	2	2020	\$770,000	\$770,000	\$770,000
9 Cosmo Rec Area: Park Management Center Imprvmnt [ID: 457]	Proposed	2	2021	\$350,000	\$350,000	\$350,000
10 Cosmo Rec Area: Park Mgmnt Center: Rpl Fab Shop [ID: 1677]	Proposed	2	2022	\$850,000	\$850,000	\$850,000
11 Cosmo Rec Area: RC Track Improvements [ID: 1219]	Proposed	2	2022	\$75,000	\$75,000	\$75,000
12 Cosmo Rec Area: Skate Park Expansion [ID: 1687]	Proposed	2	2022	\$750,000	\$750,000	\$750,000
13 Cosmo Rec Area: Skate Park/Roller Hockey Lights [ID: 310]	Proposed	2	2023	\$150,000	\$150,000	\$150,000
14 Cosmo Rec Area: Soccer Field/Concession Imprv [ID: 283]	Proposed	2	2022	\$295,000	\$295,000	\$295,000
15 Cosmo Rec Area: Tennis Court Lights & Shelter [ID: 1688]	Proposed	2	2022	\$263,000	\$263,000	\$263,000
16 Cosmo Rec Area: Tennis Court Resurfacing [ID: 1824]	Proposed	2	2021	\$100,000	\$100,000	\$100,000
17 Douglass Park: Multipurpose Building [ID: 1682]	Proposed	1	2023	\$1,298,000	\$1,298,000	\$1,298,000
18 Forum Nature Area Improvements [ID: 1674]	Proposed	5	2021	\$30,500	\$30,500	\$30,500
19 Garth Nature Area: Park & Dog Park Improvements [ID: 1670]	Proposed	2	2022	\$53,000	\$53,000	\$53,000
20 Grasslands Park Improvements [ID: 1681]	Proposed	5	2023	\$30,000	\$30,000	\$30,000
21 Jay Dix Station - Phase II [ID: 1828]	Proposed	5	2021	\$150,000	\$150,000	\$150,000
22 Kiwanis Park Improvments [ID: 322]	Proposed	4	2020	\$150,000	\$150,000	\$150,000
23 Kyd Park Development [ID: 1829]	Proposed	2	2020	\$125,000	\$125,000	\$125,000
24 Lions-Stephens Park Improvements [ID: 1264]	Proposed	3	2021	\$256,000	\$256,000	\$256,000
25 LOW Aquatic Facility Improvements [ID: 1680]	Proposed	Outside City limits	2020	\$454,000	\$454,000	\$454,000
26 Magnolia Falls Neighborhood Park Development [ID: 1819]	Proposed	5	2021	\$150,000	\$150,000	\$150,000
27 McKee St Park Improvements [ID: 1672]	Proposed	3	2020	\$75,500	\$75,500	\$75,500
28 MLK Memorial & Battle Garden Improvements [ID: 1679]	Proposed	4	2022	\$121,000	\$121,000	\$121,000
29 Neighborhood Park Dev - Priority 2 (TBD) [ID: 1818]	Proposed	TBD	2020	\$150,000	\$150,000	\$150,000
30 Nifong Park Improvements [ID: 326]	Proposed	6	2022	\$779,500	\$779,500	\$779,500
31 Nifong Park: Covered Tractor & Implement Structure [ID: 1671]	Proposed	6	2021	\$250,000	\$250,000	\$250,000
32 Norma Sutherland Smith Park: Phase II [ID: 1815]	Proposed	3	2020	\$250,000	\$250,000	\$250,000
33 Oakwood Hills Park Improvements [ID: 1675]	Proposed	5	2021	\$144,000	\$144,000	\$144,000
34 Playground Equip Replacement [ID: 426]	Proposed	Citywide	2023	\$500,000	\$500,000	\$500,000
35 Proctor Park Improvements [ID: 327]	Proposed	2	2022	\$105,000	\$105,000	\$105,000
36 Racquetball Courts: Outdoor [ID: 1685]	Proposed	TBD	2023	\$45,000	\$45,000	\$45,000
37 Rock Bridge Park Improvements [ID: 1657]	Proposed	5	2021	\$115,000	\$115,000	\$115,000
38 Rock Quarry Park: Building Improvements [ID: 308]	Proposed	6	2022	\$375,000	\$375,000	\$375,000
39 Rothwell Park Improvements [ID: 1655]	Proposed	4	2022	\$95,000	\$95,000	\$95,000
40 Shepard Park Improvements [ID: 1654]	Proposed	6	2024	\$80,000	\$80,000	\$80,000
41 Smiley Lane Park Improvements [ID: 1652]	Proposed	2	2022	\$45,000	\$45,000	\$45,000
42 Smithton Park Improvements [ID: 1651]	Proposed	1	2024	\$98,000	\$98,000	\$98,000

Parks and Recreation CIP Projects

Project Name	Status	Ward	Begin Construc tion	Total - Project Cost	Funding Still Needed	Unfunded/ Future Ballot Amount
<u> </u>	Status	vvaru	tion	Cost	Needed	Amount
6-10 Years						
Parks Projects						
43 Stephens Lake Park: Botanical Garden Imprv [ID: 1642]	Proposed	3	2022	\$140,000	\$140,000	\$140,000
44 Stephens Lake Park: E. Walnut Development [ID: 313]	Proposed	3	2021	\$450,000	\$450,000	\$450,000
45 Stephens Lake Park: Lake & Sprayground Improvemnt [ID: 1644]	Proposed	3	2023	\$190,000	\$190,000	\$190,000
46 Stephens Lake Park: Playground Improvements [ID: 1643]	Proposed	3	2022	\$150,000	\$150,000	\$150,000
47 Stephens Lake Park: Southeast Trailhead Improvemnt [ID: 1647]	Proposed	3	2022	\$175,000	\$175,000	\$175,000
48 Strawn Rd Property Phase II [ID: 1637]	Proposed	4	2021	\$250,000	\$250,000	\$250,000
49 Synthetic Turf - Athletic Field [ID: 1827]	Proposed	TBD	2020	\$800,000	\$800,000	\$800,000
50 Tennis Courts: Enclose 4 cts with Air Structure [ID: 1664]	Proposed	TBD	2022	\$400,000	\$400,000	\$400,000
51 Twin Lakes Rec Area: Aquatic Facility-Pool [ID: 1635]	Proposed	4	2020	\$1,500,000	\$1,500,000	\$1,500,000
52 Twin Lakes Rec Area: Lake & Misc Park Improvements [ID: 1636]	Proposed	4	2022	\$411,500	\$411,500	\$411,500
53 Valleyview Park Improvements [ID: 1640]	Proposed	2	2023	\$130,000	\$130,000	\$130,000
54 Waters-Moss Develop Phase II: Waters & Jones Bldgs [ID: 1632]	Proposed	6	2020	\$250,000	\$250,000	\$250,000
55 Westwinds Park Improvements [ID: 1639]	Proposed	4	2022	\$75,000	\$75,000	\$75,000
56 Worley St Park Improvement [ID: 1633]	Proposed	1	2020	\$65,000	\$65,000	\$65,000
Greenbelt/Trails						
57 Bear Cr Trail renovation-Creasy to Skatepk [ID: 1098]	Proposed	2	2022	\$1,075,000	\$1,075,000	\$1,075,000
58 Bear Creek Trail: CCRA to Blackfoot Rd. [ID: 1659]	Proposed	2	2023	\$500,000	\$500,000	\$500,000
59 Bear Creek Trail: Lange to Fairgrounds [ID: 437]	Proposed	2,3	2023	\$2,600,000	\$2,600,000	\$2,600,000
60 COLT RR Trail ph 1: Columbia College to Vandiver [ID: 1273]	Proposed	3	2024	\$3,000,000	\$3,000,000	\$3,000,000
61 Cosmo Park Bear Creek Boardwalk Renovation [ID: 378]	Proposed	2	2023	\$125,000	\$125,000	\$125,000
62 Cow Branch: Providence to Auburn Hlls [ID: 448]	Proposed	2	2023	\$1,820,000	\$1,820,000	\$1,820,000
63 Hinkson Cr Trail: Old 63 to East Campus Connector [ID: 1298]	Proposed	6	2022	\$1,740,000	\$1,740,000	\$1,740,000
64 Hinkson Creek Trail: Stephens to Vandiver Pedway [ID: 1188]	Proposed	3	2023	\$2,700,000	\$2,700,000	\$2,700,000
65 Hinkson Creek Trail: Vandiver pedway to Colt RR [ID: 1661]	Proposed	3	2024	\$1,300,000	\$1,300,000	\$1,300,000
66 Hominy Creek Trail: Old 63 to Green Valley [ID: 1660]	Proposed	6	2023	\$800,000	\$800,000	\$800,000
67 MKT Bridge Replacement: #10 [ID: 1816]	Proposed	4 & 5	2022	\$320,000	\$320,000	\$320,000
68 MKT Providence Rd boardwalk replacement [ID: 1668]	Proposed	1	2021	\$200,000	\$200,000	\$200,000
69 MKT Trail: New Restroom at Flat Branch Park [ID: 1669]	Proposed	1	2022	\$200,000	\$200,000	\$200,000
70 N Fork Grindstone Trail: Confluence to Eastport Pk [ID: 433]	Proposed	6,3	2022	\$2,700,000	\$2,700,000	\$2,700,000
71 Perche Creek Trail ph 3: Broadway to I-70 [ID: 1663]	Proposed	2,4	2023	\$2,600,000	\$2,600,000	\$2,600,000
72 Perche Crk Trail Ph 2: Gillespie to Broadway [ID: 1285]	Proposed	4	2023	\$2,800,000	\$2,800,000	\$2,800,000
73 Trail restroom: location TBD [ID: 1648]	Proposed	TBD	2024	\$100,000	\$100,000	\$100,000
73 Projects	·		9	550,407,000	\$50,407,000	\$50,407,000
154 Total Projects			;	90,700,835	\$69,124,325	\$68,791,500

Albert-Oakland Park: AOFAC SCS	Mond	Begin	Begin
Structure - C00590	Ward	Design	Construction
	2	2014	2015
Description: Replace the SCS water play structure at Albert-Oakland Family Aquatic Center	Eligible for Percent for Arts? Current Funding Request:		No \$150,000
	Total Appropriated:		\$0
	Total City Project Cos	st:	\$150,000
	Est. Project Balance:	10/01/2014	\$0

Current SCS water play structure was installed in 1999 and we can no longer obtain parts to make annual repairs on the structure. The project will also look at other shade and infrastructure improvements if funds are available. Park staff is proposing to use recreation services user fee funding for this project.

Factors Effecting Timing/Completion of Project:

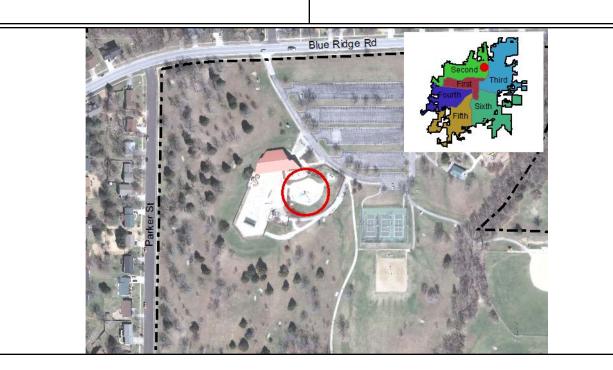
Project must be completed between October 2014 and May 2015 to avoid any conflicts with the opening of the pool for the 2015 season.

Eligible Funding Sources:

Recreation Services User Fee Fund

FY	Eligible Funding Sources	Amount
2015	RSR	\$150,000
		\$150,000

Master Plan:



Barberry Neighborhood Park Development - C00591

Description:

Develop neighborhood park on 5.28 acre property located at 3405 Zinnia Drive.

Ward	Begin Design	Begin Construction
2	2015	2015
Eligible for Percent for A	No	
Current Funding Reque	\$0	
Total Appropriated:		\$125,000
Total City Project Cost:		\$125,000
Est. Project Balance: 10	/01/2014	\$125,000

Current Status:

9/12/14: Park staff developed several concept plans for the proposed park development, finalized (1) plan that will be presented to the public. Signature park feature will be a small/medium sized shelter with a fishing dock overlooking the pond, which will be improved for fish habitat.

IP meeting to be scheduled for end of September or early October.

Factors Effecting Timing/Completion of Project:

Eligible Funding Sources:

Park Sales Tax

 FY
 Eligible Funding Sources
 Amount

 2015
 Park Sales Tax
 \$125,000

 \$125,000
 \$125,000

Master Plan:



\$20,000

Detail Project Pages

1-2 Years

Est. Project Balance: 10/01/2014

Concessions Trailer	Ward	Begin Design	Begin Construction
	6	2015	2015
Description: Concession trailer to be used at Gans Creek Recreation Area in place of permanent concession/restroom structure when multipurpose	Eligible for Percent for Current Funding Requ		No \$0
fields are opened for use in FY15. Concession trailer	Total Appropriated:		\$20,000
will also be used at other Parks and Recreation events.	Total City Project Cos	t:	\$20,000

Current Status:

Park staff currently evaluating size and options of the proposed concession trailer. Concession trailer will be used at Gans Creek Recreation Area for athletic events and throughout park system for recreation activities and events.

Factors Effecting Timing/Completion of Project:

Eligible Funding Sources:

Prior Year Appropriation

FY	Eligible Funding Sources	Amount
2015	Park Sales Tax	\$20,000
		\$20,000

Master Plan:



\$0

Est. Project Balance: 10/01/2014

Cosmo Rec Area: Irrigation Improvements	Ward	Begin Design	Begin Construction
	2	2015	2016
Description: Replacement of the irrigation pump station that supplies water to athletic fields at Columbia	Eligible for Percent Current Funding Re		No \$100,000
Cosmopolitan Recreation Area. Project will also include irrigation control upgrades.	Total Appropriated:	:	\$0
_	Total City Project C	cost:	\$100,000

Current Status:

3/5/14: Current irrigation pump station is 25+ years old and replacement is necessary due to current condition and continuous maintenance. Project will also look to update individual irrigation controllers throughout the park to allow for centralized control from one location.

Factors Effecting Timing/Completion of Project:

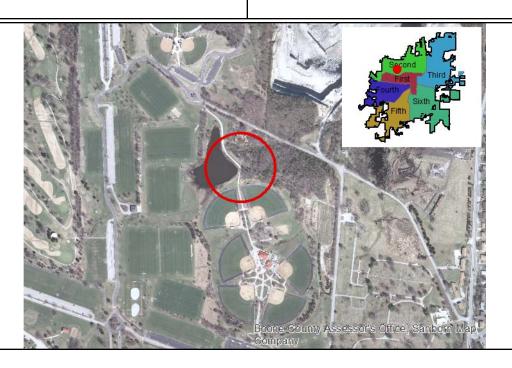
Project must be completed between October 2015 and April 2016 to avoid any conflicts with irrigation of athletic fields during the 2016 playing season.

Eligible Funding Sources:

Recreation Services User Fee Fund

FY	Eligible Funding Sources	Amount
2016	RSR	\$100,000
		\$100,000

Master Plan:



Detail Project Pages

1-2 Years

Cosmo-Bethel: Tennis Lights & Park Imprvmnt-C00592

Description:

Add lights to the four unlighted tennis courts and make improvements to the trails, walkways and general park lighting.

Ward	Begin Design	Begin Construction
5	2014	2015
Eligible for Percent for A	No	
Current Funding Reques	\$0	
Total Appropriated:	\$150,000	
Total City Project Cost:	\$150,000	
Est. Project Balance: 10/	/01/2014	\$150,000

Current Status:

10/13/14: IP meeting completed. Approved by the Park Commission. Awaiting Council approval.

Factors Effecting Timing/Completion of Project:

Eligible Funding Sources:

Park Sales Tax

 FY
 Eligible Funding Sources
 Amount

 2015
 Park Sales Tax
 \$150,000

 \$150,000
 \$150,000

Master Plan:

Second First Third PARKING First Third PARKING Fritte Fritt	MIDDLE SCHOOL PROPERTY OPEN FIELD AREA OPEN FIELD AREA MASSIT THE MASSIT T
ESSON SHEETS IN ON	ERT

Downtown Optimist Park	Improvements -
C00593	

Description:

Capital improvement project to replace the small shelter and privacy fencing in the park.

Ward	Begin Design	Begin Construction
1	2015	2015
Eligible for Percent for A	No	
Current Funding Request:		\$0
Total Appropriated:		\$50,000
Total City Project Cost:		\$50,000
Est. Project Balance: 10/01/2014		\$50,000

Current Status:

10/17/14: Construction documents complete. Awaiting approval from City Council to proceed with project and bidding pre-fabricated shelter. Once shelter bid is awarded, sealed engineered drawings will be submitted for review to BSD for building permit.

Factors Effecting Timing/Completion of Project:

Eligible Funding Sources:

Park Sales Tax, CDBG

FY	Eligible Funding Sources	Amount
2015	Park Sales Tax	\$50,000
		\$50,000

Master Plan:

	FOREST/AVENUE
The same of the sa	The state of the s
GRAND AVENUE	Downtown Optimist Park
B	
	Second Fifst Third Fourth
	Sixth

Fairview Park: Tennis Court Resurfacing	Ward	Begin Design	Begin Construction
	4	2016	2016
Description: Resurfacing of the four tennis courts at Fairview Park	Eligible for Percent for Arts?		No
including crack repair, new paint and lines for tennis and pickleball play.	Current Funding Request:		\$30,000
	Total Appropriated:		\$0
	Total City Project Co	st:	\$30,000
	Est. Project Balance	: 10/01/2014	\$0

Tennis courts were constructed in 2007 and see heavy use. Staff is planning ahead to create 2 year windows for tennis court resurfacing on all courts in the City of Columbia. Project will be funded by 2010 PST - Annual Park Improvement - Major Maintenance.

Factors Effecting Timing/Completion of Project:

FY 2016 Annual Park Improvement Project

Eligible Funding Sources:

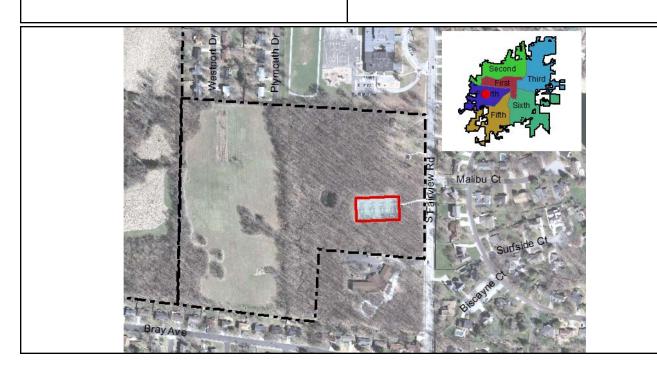
Park Sales Tax

FY Eligible Funding Sources Amount

2016 Park Sales Tax \$30,000

\$30,000

Master Plan:



LOW Golf Course Clubhouse Renovation	Ward	Begin Design	Begin Construction
	3	2016	2016
Description: Improvements to the existing clubhouse at LOW Golf	Eligible for Percent for Arts?		No
Course	Current Funding Reque	st:	\$100,000
	Total Appropriated:		\$0
	Total City Project Cost:		\$100,000
	Est. Project Balance: 10	/01/2014	\$0

FY-16 GCIF project. Renovation goal is to make the facility more profitable by increasing revenue opportunities including more seating, increase concession/food prep choices, etc. Golfers contribute a portion of their course fees to the Golf Course Improvement Fee fund which is a dedicated source of revenue for the golf courses.

Factors Effecting Timing/Completion of Project:


Project is unfunded at this time.

Eligible Funding Sources:

GCIF, RSR, Park Sales Tax

FY	Eligible Funding Sources	Amount
2016	GCIF	\$100,000
		\$100,000

Master Plan:



Nifong Park: Replmnt	of Maplewood home
roof-C00594	

Description:

Replacement of the roof on the Maplewood home due to age and failing shingles.

Ward	Begin Design	Begin Construction
6	2014	2015
Eligible for Percent for Arts?		No
Current Funding Request:		\$0
Total Appropriated:		\$40,000
Total City Project Cost:		\$40,000
Est. Project Balance: 10/01/2014		\$40,000

Current Status:

Maplewood Home roof is approaching 20 years of age and this project will replace the existing roof. Roof replacement will be part of the FY15 annual park improvements - major maintenance.

Factors Effecting Timing/Completion of Project:

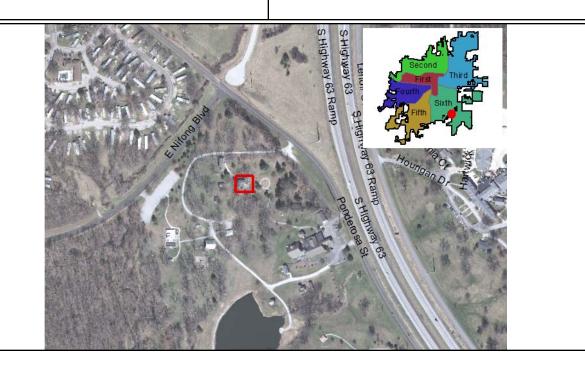
Project highlighted to be funded out of 2010 PST - annual park improvement funds in FY2015

Eligible Funding Sources:

Park Sales Tax

FY	Eligible Funding Sources	Amount
2015	Park Sales Tax	\$40,000
		\$40,000

Master Plan:



Parkade Park Improvements - C00595

Description:

Project will include the replacement of the fitness station equipment located within the park as well as replacing the 2 year old to 5 year old age group playground equipment.

Ward	Begin Design	Begin Construction
2	2014	2015
Eligible for Percent for Arts?		No
Current Funding Request:		\$5,000
Total Appropriated:		\$25,000
Total City Project Cost:		\$30,000
Est. Project Balance: 10/01/2014		\$25,000

Current Status:

9/19/14: Project in initial planning stage. Park staff will schedule an October IP meeting for the park improvements.

Factors Effecting Timing/Completion of Project:

Eligible Funding Sources:

Park Sales Tax

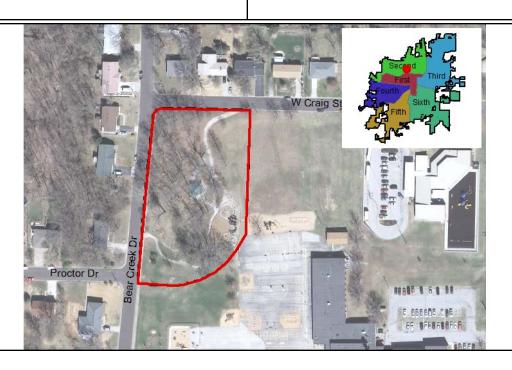
 FY
 Eligible Funding Sources
 Amount

 2015
 Park Sales Tax
 \$25,000

 2015
 PYA Park Sales Tax
 \$5,000

 \$30,000
 \$30,000

Master Plan:



Shepard Park Playground Replacement - C00596

Description:

Replacement of the existing playground structure within the park due to age, wear and failure to meet playground safety standards.

Ward	Begin Design	Begin Construction
6	2014	2015
Eligible for Percent for Arts?		No
Current Funding Request:		\$5,000
Total Appropriated:		\$30,000
Total City Project Cost:		\$35,000
Est. Project Balance: 10/01/2014		\$30,000

Current Status:

Replacement of the current playground at the park due to age, wear and to meet current playground safety requirements. Project is scheduled to be completed in FY15 and will be funded by 2010 Park Sales Tax - Annual Park Improvements - Major Maintenance.

Factors Effecting Timing/Completion of Project:

Eligible Funding Sources:

Park Sales Tax

 FY
 Eligible Funding Sources
 Amount

 2015
 Park Sales Tax
 \$30,000

 2015
 PYA Park Sales Tax
 \$5,000

 \$35,000
 \$35,000

Master Plan:



Smithton Playground Surface Replacement - C00597

Description:

Replacement of the current poured in place rubber surfacing at the playground due to age and wear.

Ward	Begin Design	Begin Construction
1st	2014	2015
Eligible for Percent for A	No	
Current Funding Request:		\$0
Total Appropriated:		\$30,000
Total City Project Cost:		\$30,000
Est. Project Balance: 10/01/2014		\$30,000

Current Status:

Smithton Park playground surfacing is a poured in place rubber surface that will have to be replaced in FY15 due to age, wear and to meet playground safety standards. Project will be funded by 2010 PST - Annual Park Improvements - Major Maintenance.

Factors Effecting Timing/Completion of Project:

Eligible Funding Sources:

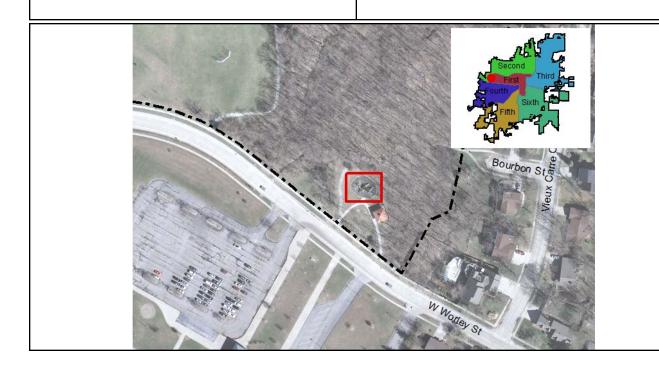
Park Sales Tax

 FY
 Eligible Funding Sources
 Amount

 2015
 Park Sales Tax
 \$30,000

 \$30,000
 \$30,000

Master Plan:



Woodridge Park: Playground and Tra	ail
Improvements	

Description:

Construction of an inclusive playground structure with ADA compliant surfacing and the addition of a fitness trail on park property.

Ward	Begin Design	Begin Construction
3	2014	2015
Eligible for Percent for Arts?		No
Current Funding Request:		\$213,000
Total Appropriated:		\$0
Total City Project Cost:		\$213,000
Est. Project Balance: 10/01/2014		\$0

Current Status:

9/18/14: Staff is meeting with playground companies to come up with all inclusive designs for the playground.

Factors Effecting Timing/Completion of Project:

Final approval of grant, collection of donations and availability of staff

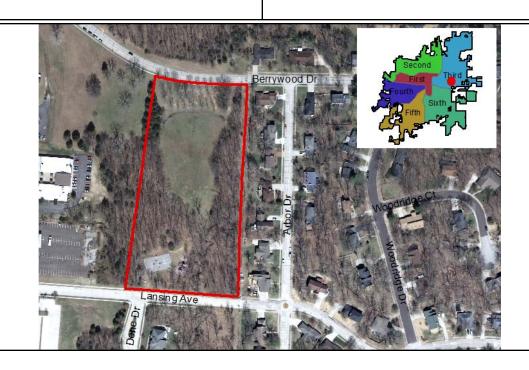
Eligible Funding Sources:

Grants / Donations

Master Plan:

Parks, Recreation and Open Space

FY Eligible Funding Sources Amount



GNM: Clark Lane West, Hinkson Trail/Pedway C00570

Description:

Install a sidewalk (trail/pedway) on Clark Lane between Eastwood to Paris. Includes a 10' concrete trail connecting Conley Road to Hwy 63 near the Home Depot retail area. Important link allowing bicycle and pedestrian access around the congested Hwy 63/I-70/Clark Lane intersection. It will eventually connect to Stephens Lake Park and downtown.

Ward	Begin Design	Begin Construction
3	2014	2016
Eligible for Percent for Arts?		No
Current Funding Request:		\$735,325
Total Appropriated:		\$230,000
Total City Project Cost:		\$965,325
Est. Project Balance: 10/01/2014		\$2,552

Current Status:

9/15/14: In preliminary design

Factors Effecting Timing/Completion of Project:

Weather

Eligible Funding Sources:

Non-Motorized Grant

FY	Eligible Funding Sources	Amount
2016	Non-Motor Grant	\$735,325
		\$735,325

Master Plan:

None

B Grank Line Dr Hendrix Dr Hendrix Dr Ward Ward Eastwood Dr
Clark Lane Sidewalk - Paris to Eastwood Dr

GNM: County House Trail/Pedway Phase 2 West

Description:

Trail/pedway extending County House Trail from the current terminus at the Stadium/College Park intersection west passing a private Swim Club and continuing north on City alley right-of-way along a tributary creek to Rollins Ave.

Ward	Begin Design	Begin Construction
4	2016	2016
Eligible for Percent for Arts?		No
Current Funding Request:		\$400,500
Total Appropriated:		\$44,500
Total City Project Cost:		\$445,000
Est. Project Balance: 10/01/2014		\$44,500

Current Status:

9/15/14: In preliminary design.

Factors Effecting Timing/Completion of Project:

Funding, Weather and easements

Eligible Funding Sources:

Non-motorized grant

FY	Eligible Funding Sources	Amount
2015	Non-Motor Grant	\$44,500
2016	Non-Motor Grant	\$400,500
		\$445,000

Master Plan:

2008 GetAbout Plan; 2010 Trails Master Plan

Nancy Dr	Hulen Dr Hulen Dr Manor-Dr Man
	Marrtin Rollins Rd W
S. Fairview.Rd	Columbia Routh Age Sunset Dr Oxford Dr
8	Oxford Dr St Andrew St Westwinds Dr Rd
	Ridgemont Highridge Dr
	County House Trail Phase 2 West

Detail Project Pages

1-2 Years

MKT Trail: Building/Restroom Improvements - C00598

Description:

Improvements to the MKT building/restroom located at the Stadium Blvd/MLK trailhead.

Ward	Begin Design	Begin Construction
4	2015	2015
Eligible for Percent for Arts?		No
Current Funding Request:		\$0
Total Appropriated:		\$100,000
Total City Project Cost:		\$100,000
Est. Project Balance: 10/01/2014		\$100,000

Current Status:

Funding available Oct. 1, 2014.

Factors Effecting Timing/Completion of Project:

Eligible Funding Sources:

Park Sales Tax

 FY
 Eligible Funding Sources
 Amount

 2015
 Park Sales Tax
 \$100,000

 \$100,000
 \$100,000

Master Plan:

Parks, Rec and Open Space



\$0

Est. Project Balance: 10/01/2014

ADA Compliance Phase II Begin **Begin** Ward Construction Design 2017 Citywide 2017 **Description: Eligible for Percent for Arts?** No Bringing existing parks, playgrounds and P&R managed facilities into compliance with the American **Current Funding Request:** \$207,000 with Disabilities Act. Projects based on report **Total Appropriated:** \$0 developed by Gerald Morgan, P.A. at MU. **Total City Project Cost:** \$207,000

Current Status:

The department has budgeted approximately \$632,000 out of the 2010 Park Sales Tax funds for Phase I compliance projects.

Factors Effecting Timing/Completion of Project:

Funding

Eligible Funding Sources:

2015 Park Sales Tax

FY	Eligible Funding Sources	Amount
2017	Unfunded	\$207,000
		\$207,000

Master Plan:

2013 Parks, Recreation and Open Space Master Plan

Second Third Sixth
Boone County Assessor's Office, Sanborn Wap Company

Detail Project Pages

3-5 Years

Antimi Sp	ports Com	plex: Add	T-ball I	ield
Lights				

Description:

Install lights on the two tee-ball fields at the Antimi Sports Complex.

Ward	Begin Design	Begin Construction
2	2017	2017
Eligible for Percent for Arts?		No
Current Funding Request:		\$125,000
Total Appropriated:		\$0
Total City Project Cost:		\$125,000
Est. Project Balance: 10/01/2014		\$0

Current Status:

Unfunded project to either build two new fields or add lights to the existing 2 fields. Currently there is not enough daylight to get all of the games played between school letting out and sunset.

Factors Effecting Timing/Completion of Project:

funding

Eligible Funding Sources:

Recreation Services User Fee, PST

FY	Eligible Funding Sources	Amount
2017	Unfunded	\$125,000
		\$125,000

Master Plan:



Antimi Sports Complex: Field Improvements	Ward	Begin Design	Begin Construction
	2	2016	2017
Description: Replace the existing backstops and dugouts on the	Eligible for Percent for	or Arts?	No
original four fields and make lighting improvements.	Current Funding Req	uest:	\$475,000
	Total Appropriated:		\$0
	Total City Project Co	st:	\$475,000
	Est. Project Balance:	10/01/2014	\$0

Unfunded project to enlarge dugouts and replace all fencing on original four fields. Funds will also be used to making field lighting improvements on the four fields. Remaining funds to be used for concrete infrastructure improvements.

Factors Effecting Timing/Completion of Project:

Funding

Eligible Funding Sources:

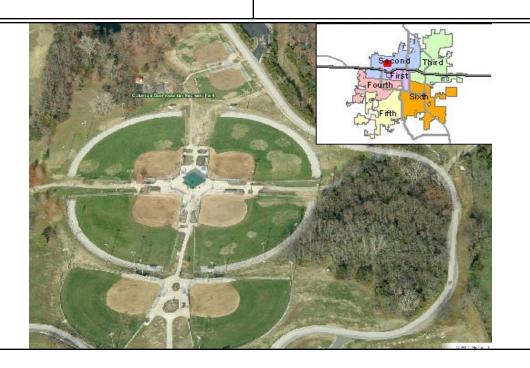
Parks Sales Tax, RSR

 FY
 Eligible Funding Sources
 Amount

 2017
 Unfunded
 \$475,000

 \$475,000
 \$475,000

Master Plan:



Detail Project Pages

3-5 Years

Atkins: Complete 5 Field Baseball Complex

Description:

At the existing Atkins complex, this project adds two more fields, and support amenities such as additional parking lot, batting cages, and walkways.

Ward	Begin Design	Begin Construction
3	3 2017	
Eligible for Percent for Arts?		Yes
Current Funding Request:		\$1,050,000
Total Appropriated:		\$0
Total City Project Cost:		\$1,050,000
Est. Project Balance: 10/01/2014		\$0

Current Status:

Unfunded. Project will complete the proposed Atkins 5-field complex by adding two fields (\$500,000), pump station with deep well (\$75,000) and add parking spaces (\$300,000) and park amenities--batting cages, bleachers, shade structures, drinking fountains, etc (\$175,000).

Factors Effecting Timing/Completion of Project:

Project is unfunded.

Eligible Funding Sources:

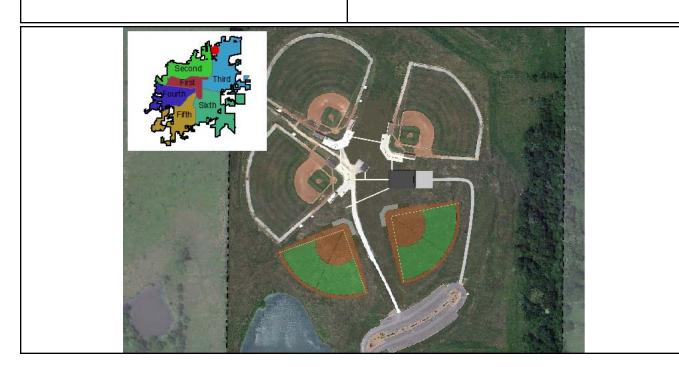
Park Sales Tax

 FY
 Eligible Funding Sources
 Amount

 2018
 Unfunded
 \$1,050,000

 \$1,050,000
 \$1,050,000

Master Plan:



Battle Ave Park Development	Ward	Begin Design	Begin Construction
	Outside City	2017	2017
Description: Development of future park, similar to Cosmo-Bethel, located near the new Battle High School on St. Charles Road.	Eligible for Percent for Arts? Current Funding Request:		No \$350,000
	Total Appropriated:		\$0
	Total City Project Cost:		\$350,000
	Est. Project Balance: 10/0	1/2014	\$0

Concept. Future park amenities could include facilities similar to Cosmo-Bethel: tennis courts, and baseball/softball and soccer practice fields, shelter, playground and trails.

Factors Effecting Timing/Completion of Project:

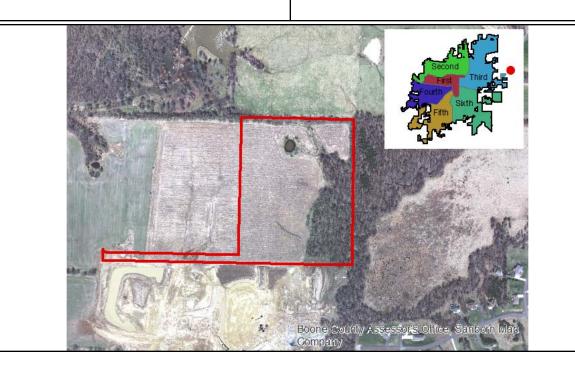
Development project is unfunded at this time.

Eligible Funding Sources:

Future ballot issue-Park Sales Tax

FY	Eligible Funding Sources	Amount
2017	Unfunded	\$350,000
		\$350,000

Master Plan:



Bonnie View Park: Phase II Improvements

Description:

Second phase development of Bonnie View Park including outdoor classrooms, nature playgrounds, parking lot expansion, trails and additional native plant development.

Ward	Begin Design	Begin Construction
4	2018	2019
Eligible for Percent for Arts?		No
Current Funding Request:		\$135,000
Total Appropriated:		\$0
Total City Project Cost:		\$135,000
Est. Project Balance: 10/01/2014		\$0

Current Status:

02/03/13: Project funds outdoor classrooms, nature playgrounds, parking lot expansion, trails and additional native plant development. Phase II development will also include the development of a 5 acre parcel of land donated to the Parks and Recreation Department that will serve as a neighborhood park for the West Lawn subdivision.

Factors Effecting Timing/Completion of Project:

Project is unfunded at this time.

Eligible Funding Sources:

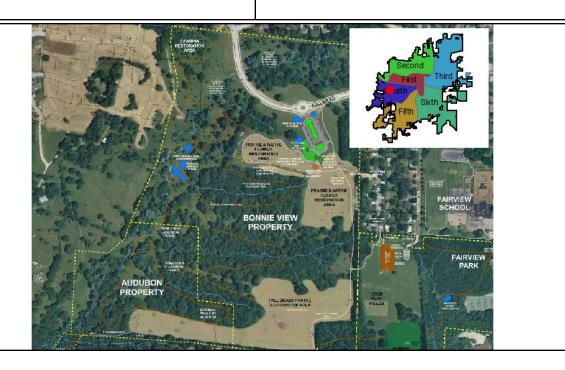
Park Sales Tax

FY Eligible Funding Sources Amount

2019 Unfunded \$135,000

\$135,000

Master Plan:



Clary-Shy Community Park: Shelter	Ward	Begin Design	Begin Construction
	1	2016	2017
Description: Construction of a large shelter adjacent to the Activity	Eligible for Percent		No
& Recreation Center for use by the Farmer's Market. Shelter design will focus on meeting needs of market	Current Funding Re	quest:	\$125,000
vendors.	Total Appropriated:		\$0
	Total City Project Co	ost:	\$125,000
	Est. Project Balance	e: 10/01/2014	\$0

Unfunded project to construct a large shelter at Clary-Shy Park for use by Farmer's Market vendors. Shelter will provide necessary amenities for vendors including shade, electricity and water. Design will include input from Farmer's Market representatives and research of other community markets.

Factors Effecting Timing/Completion of Project:

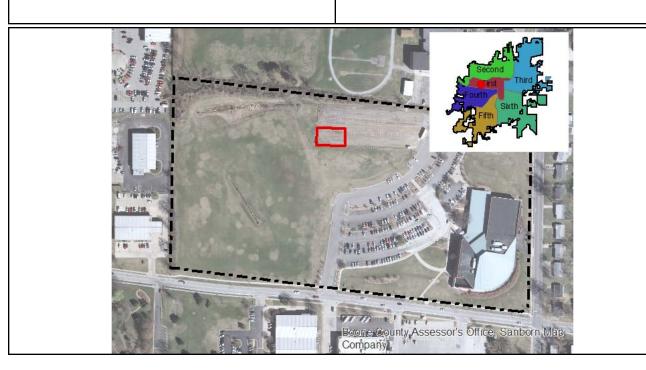
Project is unfunded at this time

Eligible Funding Sources:

Future Ballot Issue - Park Sales Tax

FY	Eligible Funding Sources	Amount
2017	Unfunded	\$125,000
		\$125.000

Master Plan:



Detail Project Pages

3-5 Years

Cosmo Rec Area: Athletic Field Lighting

Description:

Installation of lighting on two athletic fields at Columbia Cosmopolitan Recreation Area and installation of Musco Control Link on fields #4 & #5.

Ward	Begin Design	Begin Construction
2	2018	2019
Eligible for Percent for Arts?		No
Current Funding Request:		\$250,000
Total Appropriated:		\$0
Total City Project Cost:		\$250,000
Est. Project Balance: 10/01/2014		\$0

Current Status:

Unfunded project to install lights on two full-size soccer fields at Cosmo Park to extend hours of field use and create multi-sport athletic fields. Project will utilize Musco green technology and control link commands for staff control of lighting

Factors Effecting Timing/Completion of Project:

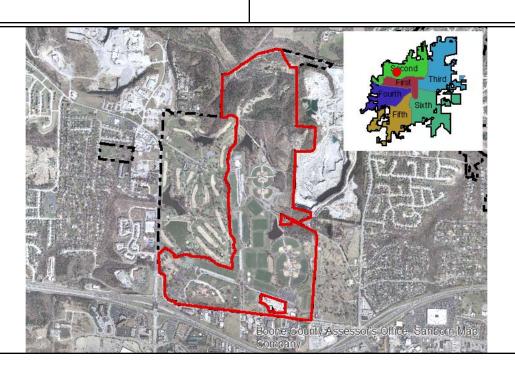
Project is unfunded at this time

Eligible Funding Sources:

Future Ballot Issue - Park Sales Tax

FY	Eligible Funding Sources	Amount
2019	Unfunded	\$250,000
		\$250,000

Master Plan:



Cosmo Rec Area: Shelters Replacement	Ward	Begin Design	Begin Construction
	2	2017	2017
Description: Replacement of the wooden structure shelters in Cosmo Park; Burford, Nickell and Garrison.	Eligible for Percent for Arts? Current Funding Request:		No \$325,000
	Total Appropriated:		\$0
	Total City Project Co	ost:	\$325,000
	Est. Project Balance	e: 10/01/2014	\$0

Unfunded project to replace the remaining wood frame shelters (3) in Cosmo Park with modern design shelters.

Factors Effecting Timing/Completion of Project:

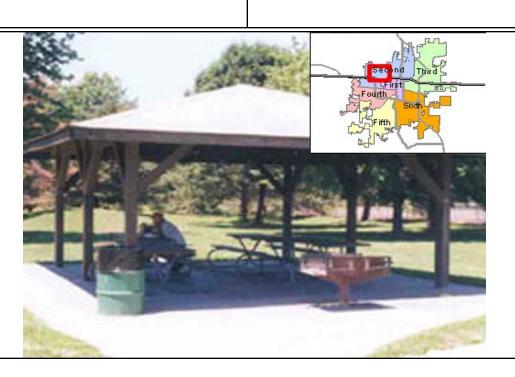
Project is unfunded at this time.

Eligible Funding Sources:

Future ballot issue - Park Sales Tax

FY	Eligible Funding Sources	Amount
2017	Unfunded	\$325,000
		\$325.000

Master Plan:



Douglass Park: Shelter, Playground and Skate Spot

Description:

Project will complete the 2013 Douglass Park Comprehensive Plan including shelter replacement, sidewalk improvements, playground equipment replacement and the addition of a skate spot.

Ward	Begin Design	Begin Construction
1	2017	2017
Eligible for Percent for A	No	
Current Funding Request:		\$350,000
Total Appropriated:		\$0
Total City Project Cost:		\$350,000
Est. Project Balance: 10/01/2014		\$0

Current Status:

The unfunded project will include \$100,000 to replace the medium shelter, \$120,000 for skate spot construction, \$20,000 for walkway and sign improvements, \$20,000 for amphitheater completion, \$70,000 for playground improvements and \$20,000 for the addition of a new small shelter.

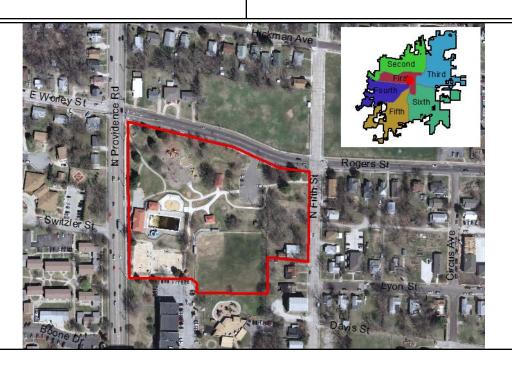
Factors Effecting Timing/Completion of Project:

Eligible Funding Sources:

Future Ballot Issue - Park Sales Tax, CDBG

FY	Eligible Funding Sources	Amount
2017	Unfunded	\$350,000
		\$350,000

Master Plan:



LAN Golf Course Driving Range/Course
Improvements

Description:

Replacement of net and poles at LAN driving range with additional funds being used for improvements to the golf course.

Ward	Begin Design	Begin Construction
2	2017	2017
Eligible for Percent for Arts?		No
Current Funding Request:		\$90,000
Total Appropriated:		\$0
Total City Project Cost:		\$90,000
Est. Project Balance: 10/01/2014		\$0

Current Status:

Unfunded. In addition to pole/net replacement, staff will look to continue fairway improvements. Possible funding source is the Golf Course Improvement Fee (GCIF).

Factors Effecting Timing/Completion of Project:

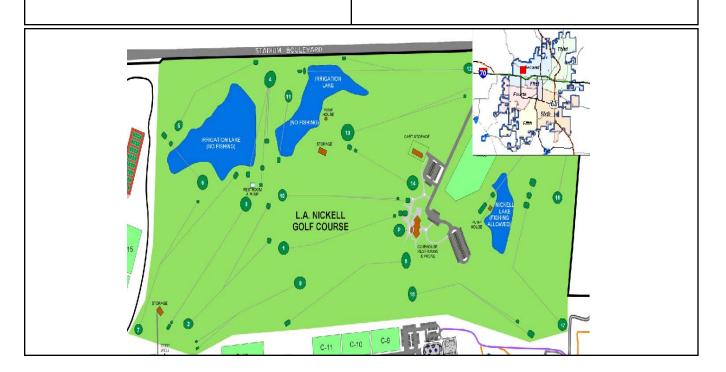
Availability of GCIF funds. Project is unfunded at this time.

Eligible Funding Sources:

GCIF, RSR, Park Sales Tax

FY	Eligible Funding Sources	Amount
2017	GCIF	\$90,000
		\$90,000

Master Plan:



Neighborhood Park Dev - Priority 1 (TBD)

Description:

As park land is acquired, funding will be needed to develop the park. Parks are usually developed in order of acquisition, unless development timing is driven by other factors. Staff anticipates several new park lands will be acquired before the end of the next ballot period.

Ward	Begin Design	Begin Construction
TBD	2016	2017
Eligible for Percent for A	No	
Current Funding Request	\$150,000	
Total Appropriated:	\$0	
Total City Project Cost:	\$150,000	
Est. Project Balance: 10/0	\$0	

Current Status:

Staff is pursuing land for neighborhood park acquisition.

Factors Effecting Timing/Completion of Project:

Eligible Funding Sources:

Future Ballot Issue - Parks Sales Tax

FY	Eligible Funding Sources	Amount
2017	Unfunded	\$150,000
		\$150.000

Master Plan:



Detail Project Pages

Philips/Gans: Park Development Phase II	Ward	Begin Design	Begin Construction
	6	2018	2019
Description: Development of southeast regional park amenities on	Eligible for Percent f	or Arts?	No
the Gans Creek Rec Area and/or Philips Park. Future	Current Funding Red	quest:	\$3,000,000
facilities may include athletic fields, shelters, indoor multisport, trails, aquatic and support facilities.	Total Appropriated:		\$0
	Total City Project Co	st:	\$3,000,000
	Est. Project Balance	: 10/01/2014	\$0

Current Status:

Unfunded. Following construction of the Philips Lake amenities (fishing dock, ramp, parking lot, restroom and trail) this project is for the remainder of the master plan. Anticipate phasing of development as master plan and priorities are developed.

Factors Effecting Timing/Completion of Project:

Project is unfunded at this time.

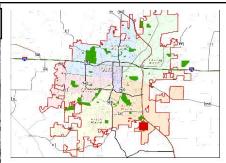
Eligible Funding Sources:

Future ballot issue-Park Sales Tax

FY	Eligible Funding Sources	Amount
2019	Unfunded	\$3,000,000
		\$3,000,000

Master Plan:

	// I	114
	N Share	A. Perry Philips Park
The second second	· · · · · · · · · · · · · · · · · · ·	Gans Creek Recreation Area
3		
	1 24	THE LANGE OF THE PARTY OF THE P
一万二十五百五	Action Control	
A. Perry Philips Park	Recreation Kross	
A DOMESTIC OF THE PARTY OF THE	/	
	5	
	1 5	
		10/10 10/10
The state of	Active	
A B LA	Armi (i)	
解的 国生的是		
The second	Sertion 1	A SA
Gans Creek	Aggregation Anse	A Suit Miles
S Recreation Area	Page 1	
美人學 (2)		
A THE DAY OF		CHARLES TO A PROPERTY OF THE PARTY OF THE PA
		4500 PA
	Charles Street	
	7	
SO CA		
ROUNG BOTHER STATE PARE	No.	
DATE THE		CONTROL OF COMPANY
Name of the Party	***	E
1	Some reuse	
		CONTRACTOR OF THE PERSON OF TH
A COLUMN TO THE REAL PROPERTY.		



Philips/Gans: Indoor Sports Center	Ward	Begin Design	Begin Construction
	6	2018	2018
Description: Construction of an indoor sports center with a sports	Eligible for Percent for Arts?		No
flooring suitable for basketball, volleyball, and other hardcourt sports.	Current Funding Re Total Appropriated:	•	\$3,000,000
	Total City Project Co	ost:	\$3,000,000
	Est. Project Balance	e: 10/01/2014	\$0

Dollar amount based on 30,000 sq ft facility sized to handle four 90x45 courts plus four offices, restrooms and storage spaces. Possible locations include Philips Park or ARC property.

Factors Effecting Timing/Completion of Project:

Eligible Funding Sources:

Future ballot issue - Parks Sales Tax, RSR

FY	Eligible Funding Sources	Amount		
2018	Unfunded	\$3,000,000		
		\$3.000.000		

Master Plan:

Rock Quarry Park: Park & Trail Improvements	Ward	Begin Design	Begin Construction
Impreveniente	6	2017	2018
Description: Project includes renovation of the existing playground and surfacing, improvements to the trail and add	Eligible for Percent for Arts?		No
	Current Funding Request:		\$200,000
parking.	Total Appropriated:		\$0
	Total City Project Co	ost:	\$200,000
	Est. Project Balance	: 10/01/2014	\$0

Current Status:

Unfunded. Project will replace mulch safety surface with a synthetic product (\$50,000), replace the existing playground equipment (\$75,000), convert existing gravel trail to concrete (\$50,000), improvements to the playfield and backstop (\$10,000) and miscellaneous improvements to the park: lights, signs, tennis, basketball, etc. (\$15,000).

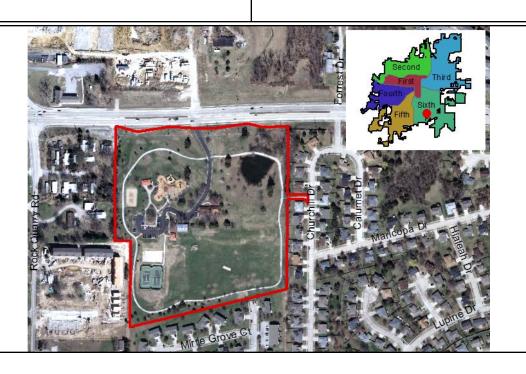
Factors Effecting Timing/Completion of Project:

Eligible Funding Sources:

Future Ballot Issue - Park Sales Tax

FY	Eligible Funding Sources	Amount
2018	Unfunded	\$200,000
		\$200,000

Master Plan:



Bear Cr Tr-Hrd Surface Wash/Prblm	Ward	Begin Design	Begin Construction
	2	2017	2018
Description: Upgrade Bear Creek Trail to hard surface for wash out/problem areas/demonstration.	Eligible for Percent for Arts? Current Funding Request:		No \$710,000
	Total Appropriated:		\$0
	Total City Project Cost		\$710,000
	Est. Project Balance: 1	0/01/2014	\$0

Unfunded - Project was originally proposed for Non-motorized grant funding but was not selected as a project. This is now a proposed unfunded trail project.

Factors Effecting Timing/Completion of Project:

Unfunded - possible ballot issue.

Eligible Funding Sources:

Future Ballot Issue - Parks Sales Tax

FY	Eligible Funding Sources	Amount
2018	Unfunded	\$710,000
		\$710.000

Master Plan:



Bear Creek Trail-Blue Ridge Rd-Lange	Ward	Begin Design	Begin Construction
	2	2017	2018
Description: Extension of Bear Creek Trail from Blue Ridge Rd. to Lange School.	Eligible for Percent for Arts? Current Funding Request:		No \$950,000
	Total Appropriated:		\$0
	Total City Project Cost:		\$950,000
	Est. Project Balance:	10/01/2014	\$0

Unfunded - Project was proposed for non-motorized grant funding and is now a proposed unfunded trail project.

Factors Effecting Timing/Completion of Project:

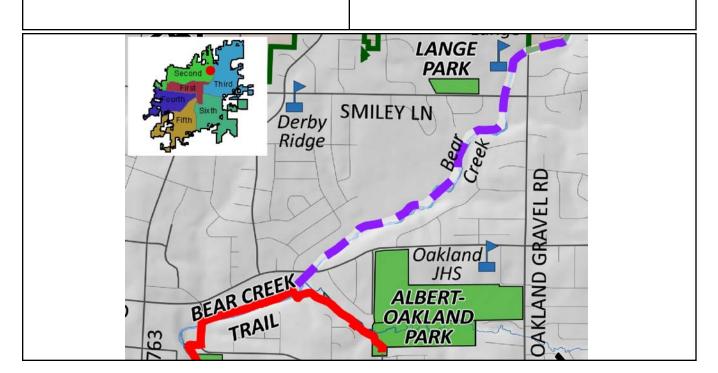
Unfunded - possible ballot issue. Acquisition.

Eligible Funding Sources:

Future Ballot Issue - Parks Sales Tax, Grant

FY	Eligible Funding Sources	Amount
2018	Unfunded	\$950,000
		\$950,000

Master Plan:



3-5 Years

Cosmo Park Trail-Stadium Diverging Diamond to BCT

Description:

Construct a concrete north-south trail from the existing Bear Creek Trail to the asphalt Cosmo Fitness Trail and from the Cosmo Fitness Trail to the proposed Stadium and I-70 diverging diamond.

Ward	Begin Design	Begin Construction
2	2017	2018
Eligible for Percent for A	arts?	No
Current Funding Request:		\$700,000
Total Appropriated:		\$0
Total City Project Cost:		\$700,000
Est. Project Balance: 10/	01/2014	\$0

Current Status:

Proposed unfunded project.

Factors Effecting Timing/Completion of Project:

Funding

Eligible Funding Sources:

Park Sales Tax

 FY
 Eligible Funding Sources
 Amount

 2018
 Unfunded
 \$700,000

 \$700,000
 \$700,000

Master Plan:

BEAR CREEK	
TRAIL	2
OTHEX AD	NII
W PARK	8/
COLUMBIA	SEASY SPRINGS
COSI MOPOLITAN RECRE ATION AREA	PARK BOURR
	PARKADE
dlumbia pendelit	Parkade 9
School	Parkade H W W W W W W W W W W W W W W W W W W
	Parkade Ellis-
	Plaza Haspital
ol Bribia	BUSINESS LOOP
Mall Countila	OPTIMIST HICK
	WORLEY ST PARK

3-5 Years

GNM: Shepard to Rollins Trail/Pedway C00572	Ward	Begin Design	Begin Construction
	6	2014	2017
Description: Study and install a trail/pedway from Shepard Neighborhood area to Rollins Road	Eligible for Percent for Arts? Current Funding Request:		No \$1,684,000
	Total Appropriated:		\$56,000
	Total City Project Cos	st:	\$1,740,000
	Est. Project Balance:	10/01/2014	\$34

Current Status:

8/18/14: In contract negotiation with Consultant

Factors Effecting Timing/Completion of Project:

Weather

Eligible Funding Sources:

Non-Motorized Grant

FY	Eligible Funding Sources	Amount
2017	Non-Motor Grant	\$1,684,000
		\$1.684.000

Master Plan:

None

Wilson Ave	Cliff Dr.
Pshiland Rd. 740	Sixth Ward Shepard-Blvd Gutter Weadow Lake Lin
Shepa	ard to Rollins Trail Connection

MKT Bridge Replacements: #2, 7, & 8

Description:

Replace wooden bridges #2, 7, & 8 on the MKT Trail. These are three of the four the priority bridge replacements as recommended by the May 2013 MKT Bridge Engineering Study and Report.

Ward	Begin Design	Begin Construction
4,5	2017	2017
Eligible for Percent for Arts?		No
Current Funding Request:		\$380,000
Total Appropriated:		\$0
Total City Project Cost:		\$380,000
Est. Project Balance: 10/	01/2014	\$0

Current Status:

An engineering study was completed in May 2013 to assess the condition of the bridges on the MKT Trail. Four of the bridges were found to have deteriorating substructures, restricting their load limits. This project will replace three of the four bridges identified for replacement. The other bridge (#10) will be set up as a separate project.

Factors Effecting Timing/Completion of Project:

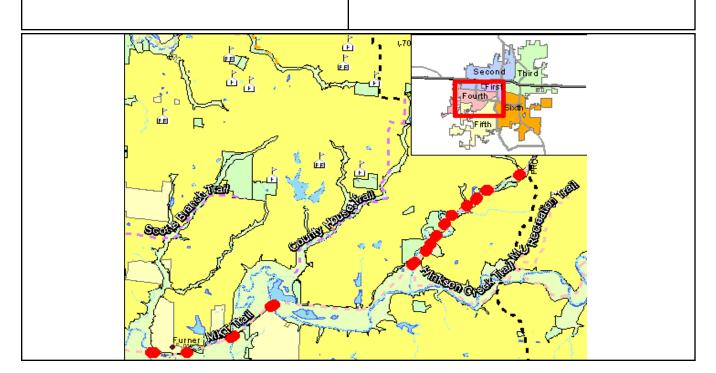
Funding

Eligible Funding Sources:

Parks Sales Tax

FY	Eligible Funding Sources	Amount
2017	Unfunded	\$380,000
		\$380,000

Master Plan:



MKT Trail: Scott Blvd Improvments	Ward	Begin Design	Begin Construction	
	5	2017	2017	
Description: Improvements to the MKT Trailhead at Scott Blvd	Eligible for Percent for Arts?		No	
including a perimeter trail and security lights.	Current Funding Request:		\$40,500	
	Total Appropriated:		\$0	
	Total City Project Cost:		\$40,500	
	Est. Project Balance: 10/0	01/2014	\$0	

Current Status:

Unfunded. Projects include a perimeter loop trail along creek (\$30k), misc improvements including security lights (\$5k), signs (\$3k), and installation of a bike repair station (\$2,500).

Factors Effecting Timing/Completion of Project:

Funding

Eligible Funding Sources:

Park Sales Tax

FY	Eligible Funding Sources	Amount
2017	Unfunded	\$40,500
		\$40,500

Master Plan:

Current Rd Fronten	Second
Grant Ln. Bent C	ak Dr
Cont. D.	S. Warple Bluff
W Bainbridge Dr. Wes 67.07	o limited will out the same of
B ALL	A STATE OF THE STA

Perche Cr Trail Phase I: MKT to Chapel Hill	Ward	Begin Design	Begin Construction
	4,5	2018	2018
Description: Construct Perche Creek Trail from MKT to Chapel Hill Road.	Eligible for Percent for A		No \$2,000,000
	Total Appropriated:		\$0
	Total City Project Cost:		\$2,000,000
	Est. Project Balance: 10	/01/2014	\$0

Current Status:

Unfunded. This first phase takes the trail from the MKT Trail along the Perche Creek to Chapel Hill. First bridge is near the MKT Trail to get to the west side of Perche Creek and the second bridge is at Gillespie Bridge Road and connects to the Scott's Branch Trail (pedway along Chapel Hill Rd.) on the east side. Cost estimates based on concrete surface, 2 large bridges (\$500,000 each), 1.2 mile trail, 2/3 land is City owned.

Factors Effecting Timing/Completion of Project:

Unfunded-possible ballot issue.

Eligible Funding Sources:

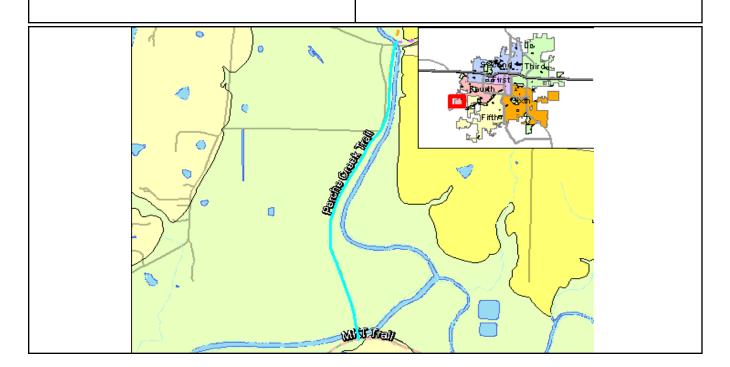
Park Sales Tax, Grants

 FY
 Eligible Funding Sources
 Amount

 2018
 Unfunded
 \$2,000,000

 \$2,000,000
 \$2,000,000

Master Plan:



Albert-Oakland Park:	Enclose	Pool	w/Air
Structure			

Description:

Enclosure of the outdoor Albert-Oakland Swimming Pool in order for year round operations. Possible option instead of a new indoor facility.

Ward	Begin Design	Begin Construction
2	2022	2022
Eligible for Percent for Arts?		No
Current Funding Request:		\$125,000
Total Appropriated:		\$0
Total City Project Cost:		\$125,000
Est. Project Balance: 10/01/2014		\$0

Current Status:

Unfunded. This project will install an air structure over the 50 meter pool. Aug 2009 quote from AMERI-DOME Commercial Dome Company (\$88,000), water heater (\$27,000), and contingency (\$10,000).

Factors Effecting Timing/Completion of Project:

Project is unfunded at this time.

Eligible Funding Sources:


PST, RSR

FY Eligible Funding Sources Amount

2022 Unfunded \$125,000

\$125,000

Master Plan:



6-10 Years

Albert-Oakland Park:	Tennis/Pickleball
courts	

Description:

Rebuild the 3 tennis courts, complete the last 2 pickleball courts and install new lighting at Albert-Oakland Park

Ward	Begin Design	Begin Construction
2	2020	2021
Eligible for Percent for Arts?		No
Current Funding Request:		\$400,000
Total Appropriated:		\$0
Total City Project Cost:		\$400,000
Est. Project Balance: 10/01/2014		\$0

Current Status:

Unfunded. Project will rebuild 3 existing tennis courts, construct the last 2 pickleball courts and improve lighting for all courts.

Factors Effecting Timing/Completion of Project:

Project unfunded

Eligible Funding Sources:

Future Ballot Issue, Annual Park Improvement

FY	Eligible Funding Sources	Amount		
2021	Unfunded	\$400,000		
		\$400,000		

Master Plan:



American Legion Park: S	Shelter, RR,
Playground	

Description:

This project includes the renovation of American Legion Park by improving the playground, shelter, concession building, restroom, and other improvements as funding allows.

Ward	Begin Design	Begin Construction
3	2019	2020
Eligible for Percent for Arts?		No
Current Funding Request:		\$375,000
Total Appropriated:		\$0
Total City Project Cost:		\$375,000
Est. Project Balance: 10/01/2014		\$0

Current Status:

Unfunded. Funding based on improvements to the shelter \$80k, playground \$95k and concession with restrooms \$200k.

Factors Effecting Timing/Completion of Project:

Project is unfunded at this time.

Eligible Funding Sources:

RSR, PST, future ballot issue

FY	Eligible Funding Sources	Amount
2020	Unfunded	\$375,000
		\$375,000

Master Plan:





6-10 Years

Aquatic Facility	Ward	Begin Design	Begin Construction
	6	2022	2023
Description: Construction of an aquatic facility including a pool,	Eligible for Percent for Arts?		Yes
sprayground, water slide, and support amenities such	Current Funding Requ	uest:	\$4,000,000
as a shelter and bathhouse. Facility is proposed in Philips Park master plan.	Total Appropriated:		\$0
	Total City Project Cos	st:	\$4,000,000
	Est. Project Balance:	10/01/2014	\$0

Current Status:

Unfunded project to build a major aquatic facility, possibly in Philips Park.

Factors Effecting Timing/Completion of Project:

Funding

Eligible Funding Sources:

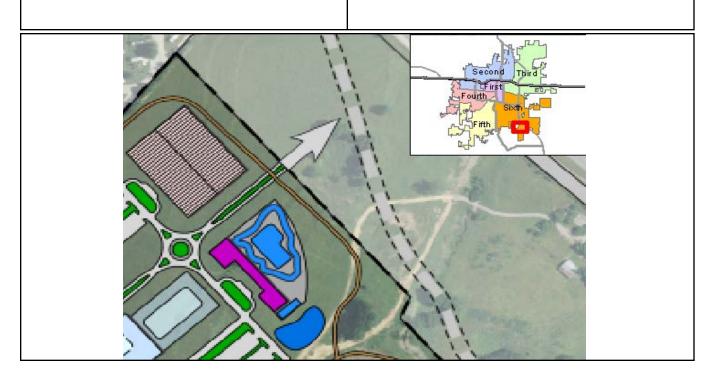
Future Ballot Issue, RSR

 FY
 Eligible Funding Sources
 Amount

 2023
 Unfunded
 \$4,000,000

 \$4,000,000
 \$4,000,000

Master Plan:



ARC Gym/Fitness Expansion	Ward	Begin Design	Begin Construction
	1	2020	2021
Description: Expansion of current 2 court ARC gym, track, 2 level	Eligible for Percent for Arts?		Yes
fitness/exercise areas and a new control area.	Current Funding Requ	est:	\$2,800,000
	Total Appropriated:		\$0
	Total City Project Cost	:	\$2,800,000
	Est. Project Balance: 1	0/01/2014	\$0

Current Status:

Unfunded project to add a 14,700 sq ft gym expansion consisting of 1 basketball/2 volleball cts. to the Activity Recreation Center (ARC).

Factors Effecting Timing/Completion of Project:

Project is unfunded at this time.

Eligible Funding Sources:

Ballot Issue, ARC funds

FY	Eligible Funding Sources	Amount
2021	Unfunded	\$2,800,000
		\$2,800,000

Master Plan:

Atkins: Park Development-Future phases	Ward	Begin Design	Begin Construction
	3	2022	2023
Description: Further development of Atkins master plan including second baseball/softball complex, 3 soccer/rugby fields, trails, shelters and park amenities.	Eligible for Percent for Arts? Current Funding Request: Total Appropriated:		Yes \$3,553,000 \$0
	Total City Project C	ost:	\$3,553,000
	Est. Project Balance	e: 10/01/2014	\$0

Current Status:

Unfunded. Priority is to complete first baseball complex prior to adding other park features such as shelters, trails, playgrounds, and additional sports fields.

Factors Effecting Timing/Completion of Project:

Project is unfunded at this time.

Eligible Funding Sources:

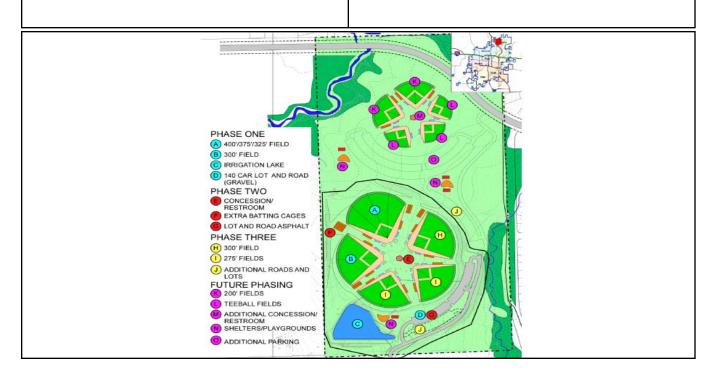
Park Sales Tax

 FY
 Eligible Funding Sources
 Amount

 2023
 Unfunded
 \$3,553,000

 \$3,553,000
 \$3,553,000

Master Plan:



Boxer Park Development	Ward	Begin Design	Begin Construction
	2	2023	2024
Description: Development of Boxer Park, currently an undeveloped 3 acre property at the terminus of Newton Drive.	Eligible for Percent for Arts? Current Funding Request:		No \$60,000
	Total City Project C		\$0
	Total City Project Co		\$60,000 \$0

Current Status:

Concept. Final amenities in the park will be dependent on public input.

Factors Effecting Timing/Completion of Project:

Eligible Funding Sources:	FY	Eligible Fun
Park Sales Tax	2024	Unfunded

Unfunded Sources Amount \$60,000 \$60,000

Master Plan:



Cosmo Rec Area: Northeast Quarry Area

Description:

Pending public input, the area could include Rhett's Run entrance, concrete trick bike area, BMX bike course, biking skills course and parking.

Begin Ward Design		Begin Construction
2 2019		2020
Eligible for Percent for Arts?		No
Current Funding Request:		\$770,000
Total Appropriated:		\$0
Total City Project Cost:		\$770,000
Est. Project Balance: 10/01/2014		\$0

Current Status:

Bike Park Concept. Department needs to develop site master plan to determine development priorities. Project could include 2 bike polo courts with lights (\$120,000), a bike park similar to skate park (100,000) with adjacent certified BMX track capable of hosting races (\$550,000).

Factors Effecting Timing/Completion of Project:

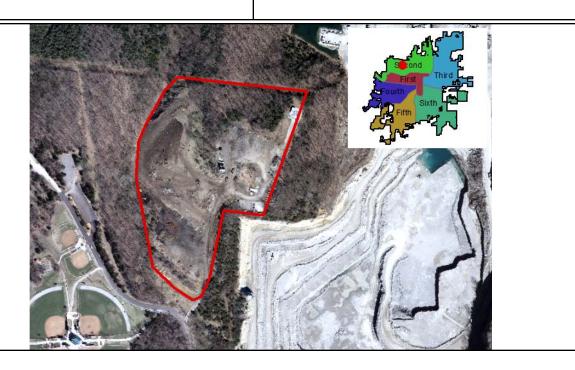
Project is unfunded at this time.

Eligible Funding Sources:

RSR, PST and future ballot issue

FY	Eligible Funding Sources	Amount
2020	Unfunded	\$770,000
		\$770,000

Master Plan:



Cosmo Rec Area: Park Management Center Imprvmnt	Ward	Begin Design	Begin Construction
	2	2020	2021
Description: Renovation of facilities at the Cosmo Park			No
Management Center including new roof, storage			\$350,000
sheds, office improvements and paving of storage lot.	Total Appropriated:		\$0
	Total City Project Cos	t:	\$350,000
	Est. Project Balance: 1	10/01/2014	\$0

Current Status:

Unfunded. Projects at Cosmo PMC include repair PMC roof (\$30k), cover equip areas (\$60k), water station improvements (\$10k), wood shop & office improvements (\$50k), and pave existing storage area (\$200k).

Factors Effecting Timing/Completion of Project:

Project is unfunded at this time.

Eligible Funding Sources:

Park Sales Tax, Ballot Issue,

FY	Eligible Funding Sources	Amount
2021 Unfunded		\$350,000
		\$350,000

Master Plan:



Parks Management Center

Cosmo Rec Area: Park Mgmnt Center:	Rpl
Fab Shop	

Description:

This project replaces the original airport kitchen that is currently being used as a fabrication shop for welding, construction and maintenance activities.

Ward	Begin Design	Begin Construction
2 2021		2022
Eligible for Percent for A	No	
Current Funding Request:		\$850,000
Total Appropriated:		\$0
Total City Project Cost:		\$850,000
Est. Project Balance: 10/01/2014		\$0

Current Status:

Unfunded. Project replaces existing fabrication shop. Budget based on 6800 sq ft building at \$125/sq ft.

Factors Effecting Timing/Completion of Project:

funding

Eligible Funding Sources:

Park Sales Tax

FY	Eligible Funding Sources	Amount
2022	Unfunded	\$850,000
		\$850,000

Master Plan:



Cosmo Rec Area: RC Track Improvements

Description:

Improvements to the remote control track located in Columbia Cosmopolitan Recreation Areas (CCRA). Improvements may include constructing an asphalt track, steering tower, adding water to site, and additional parking.

Begin Ward Desig		Begin Construction
2 2022		2022
Eligible for Percent for Arts?		No
Current Funding Request:		\$75,000
Total Appropriated:		\$0
Total City Project Cost:		\$75,000
Est. Project Balance: 10/01/2014		\$0

Current Status:

Unfunded. Volunteers are currently maintaining the track but are having a difficult time raising the funds needed to complete the required amenities for official races.

Factors Effecting Timing/Completion of Project:

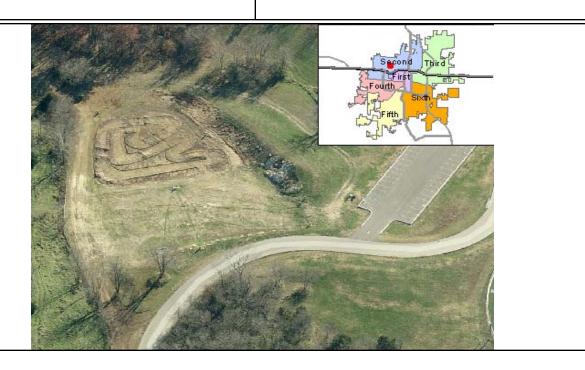
Project is unfunded at this time.

Eligible Funding Sources:

Future ballot issue, Park Sales Tax

FY	Eligible Funding Sources	Amount
2022	Unfunded	\$75,000
		\$75,000

Master Plan:



\$0

Detail Project Pages

6-10 Years

Est. Project Balance: 10/01/2014

Cosmo Rec Area: Skate Park Expansion	Ward	Begin Design	Begin Construction
	2	2021	2022
Description: This project will increase the existing size of the Cosmo Skate Park by 25,000 square feet and add a 2500 sq ft bowl.	Eligible for Percent Current Funding Re		No \$750,000
2300 Sq it bowl.	Total Appropriated:		\$0
	Total City Project Co	nst:	\$750,000

Current Status:

Unfunded. Project includes \$750,000 for an additional 25,000 square feet and 2,500 sq ft bowl.

Factors Effecting Timing/Completion of Project:

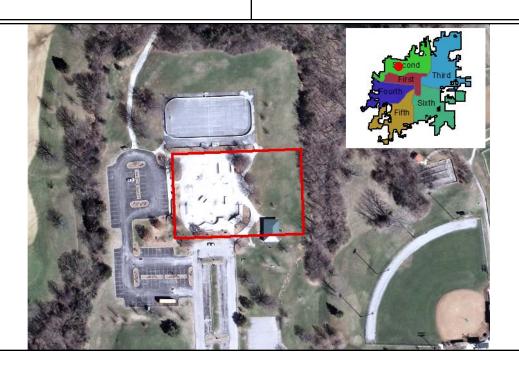
funding

Eligible Funding Sources:

Park Sales Tax

FY	Eligible Funding Sources	Amount
2020	Unfunded	\$750,000
		\$750,000

Master Plan:



Total City Project Cost:

Est. Project Balance: 10/01/2014

No

\$0

\$0

\$150,000

\$150,000

Begin Construction

2023

Detail Project Pages

Cosmo Rec Area: Skate Park/Roller Hockey Lights	Ward	Begin Design
Tiooney Lighte	2	2023
Description: This project will add lights to the existing Cosmo Skate Park and Roller Hockey Rink.	Eligible for Percen Current Funding R	
	Total Appropriated	l:

Current Status:

Unfunded. MUSCO light cost estimate is \$65,000 for skate park and \$85,000 for roller hockey rink.

Factors Effecting Timing/Completion of Project:

Funding and location of new site if needed. Potential ballot issue.

Eligible Funding Sources:

Park Sales Tax

FY	Eligible Funding Sources	Amount
2023	Unfunded	\$150,000
		\$150,000

Master Plan:



Cosmo Rec Area: Soccer Field/Concession Imprv

Detail Project Pages

Description:

Soccer field improvements including field renovation, irrigation system improvements, upgrade lights, renovation of the soccer concession stand and installation of scoreboards and bleachers at Fields 4 and 5.

Ward	Begin Design	Begin Construction
2	2021	2022
Eligible for Percent for A	No	
Current Funding Request:		\$295,000
Total Appropriated:		\$0
Total City Project Cost:	\$295,000	
Est. Project Balance: 10/01/2014		\$0

Current Status:

Unfunded. This project provides funding to irrigate additional soccer fields(\$40k), renovate the concession stand (\$50k), upgrade lights (\$175k), and if needed add permanent grandstand bleachers & scoreboards on fields #4 & #5 (\$30k).

Factors Effecting Timing/Completion of Project:

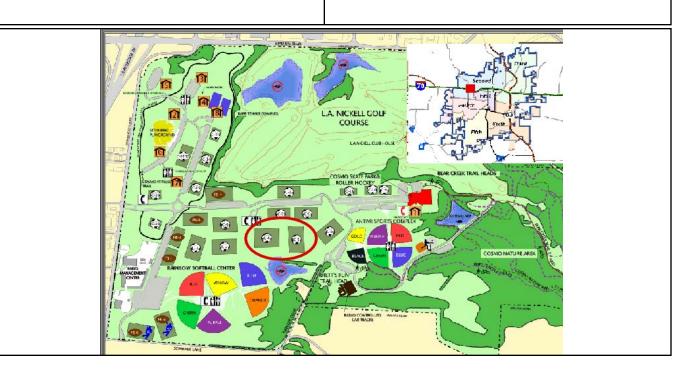
Funding and staff availability.

Eligible Funding Sources:

RSR, Donation, Future ballot issue

FY	Eligible Funding Sources	Amount
2022	Unfunded	\$295,000
		\$295,000

Master Plan:



Cosmo Rec Area:	Tennis	Court Lights	&
Shelter			

Description:

Project will upgrade the existing lights and replace the existing lights at the Cosmo Rapp Tennis Court Complex.

Ward	Begin Design	Begin Construction
2	2021	2022
Eligible for Percent for A	No	
Current Funding Request:		\$263,000
Total Appropriated:	\$0	
Total City Project Cost:	\$263,000	
Est. Project Balance: 10/01/2014		\$0

Current Status:

Unfunded. Project will upgrade the existing lights (\$163,000) and replace the existing shelter (\$100,000).

Factors Effecting Timing/Completion of Project:

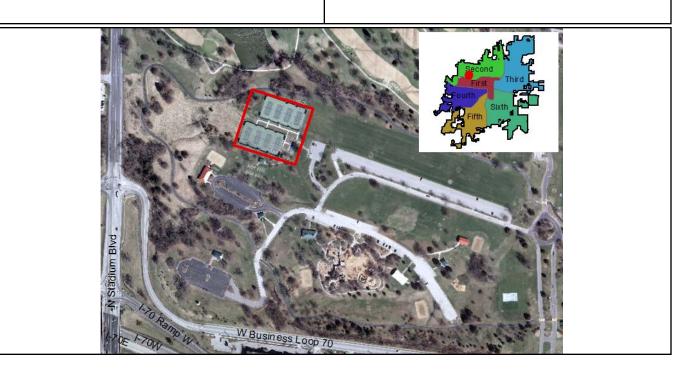
funding

Eligible Funding Sources:

Park Sales Tax

FY	Eligible Funding Sources	Amount
2022	Unfunded	\$263,000
		\$263,000

Master Plan:



Cosmo Rec Area: Tennis Court Resurfacing

Description:

Resurfacing of the eight tennis courts at Columbia Cosmopolitan Recreation Area including crack repair, new paint and lines for tennis play.

Ward	Begin Design	Begin Construction
2	2021	2021
Eligible for Percent for A	No	
Current Funding Reques	\$100,000	
Total Appropriated:	\$0	
Total City Project Cost:	\$100,000	
Est. Project Balance: 10/01/2014		\$0

Current Status:

Unfunded project to repair asphalt cracks, resurface, paint and install lines for tennis play at the 8 tennis Courts at Cosmo Park. Courts were renovated in 2007 and will need to be resurfaced and painted after 10+ years of use. The process of resurfacing the courts will be the same process used at Albert-Oakland Park and Cosmo-Bethel Park

Factors Effecting Timing/Completion of Project:

Project is unfunded at this time

Eligible Funding Sources:

Future Ballot Issue, Park Sales Tax

FY	Eligible Funding Sources	Amount
2021	Unfunded	\$100,000
		\$100,000

Master Plan:

	Fou	Gecond Third Later the Control of th
	Boone County Assessor's Off Company	ice, Sanborn Map

Douglass Park: Multipurpose Building

Description:

Project will fund the construction of a 11,000 sq ft multipurpose building that will include a single gym, meeting rooms and offices.

Ward	Begin Design	Begin Construction
1	2022	2023
Eligible for Percent for A	No	
Current Funding Request:		\$1,298,000
Total Appropriated:	\$0	
Total City Project Cost:	\$1,298,000	
Est. Project Balance: 10/01/2014		\$0

Current Status:

Unfunded. Concept. Final plan will need engineering study for final cost estimate. Budget based on \$100/sq ft plus 18% administration and engineering fees.

Factors Effecting Timing/Completion of Project:

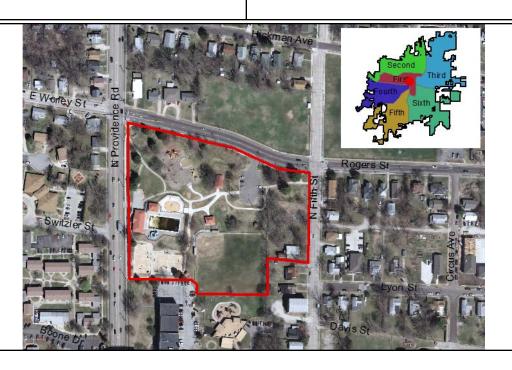
funding

Eligible Funding Sources:

Park Sales Tax, CDBG

FY	Eligible Funding Sources	Amount
2023	Unfunded	\$1,298,000
		\$1,298,000

Master Plan:



Forum Nature Area Improvements	Ward	Begin Design	Begin Construction
	5	2021	2021
Description: Proposed improvements include habitat restoration,	Eligible for Percent f	for Arts?	No
interpretive signs, weir dam repairs, parking lot	Current Funding Request:		\$30,500
expansion and installation of a bike repair station.	Total Appropriated:		\$0
	Total City Project Cost:		\$30,500
	Est. Project Balance	: 10/01/2014	\$0

Current Status:

Unfunded. Projects include habitat restoration (\$5k), interpretive signs (\$8k), parking lot expansion (\$15k) and installation of a bike repair station (\$2,500).

Factors Effecting Timing/Completion of Project:

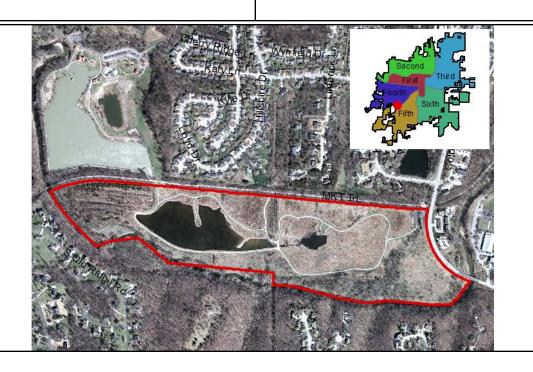
funding

Eligible Funding Sources:

Park Sales Tax, Annual Park Improvement Project

FY	Eligible Funding Sources	Amount
2021	Unfunded	\$30,500
		\$30.500

Master Plan:



Garth Nature Area: Park & Dog Par	k
Improvements	

Description:

Improvements to the park and dog park including single table shelters, fencing, lighting and an aeration system for the pond.

Ward	Begin Construction	
2 2022		2022
Eligible for Percent for A	No	
Current Funding Request:		\$53,000
Total Appropriated:		\$0
Total City Project Cost:		\$53,000
Est. Project Balance: 10	/01/2014	\$0

Current Status:

Unfunded. Projects include dog park improvements (\$10k), 2 single table shelters (\$11k), pond aeration system (\$12k) and misc park improvements-lights, intrepretative signs, fencing, etc (\$20k).

Factors Effecting Timing/Completion of Project:

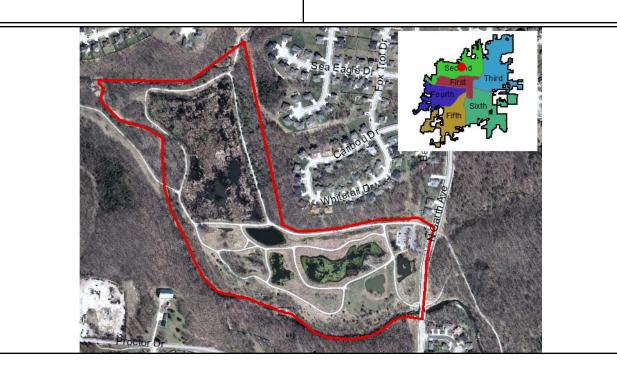
funding

Eligible Funding Sources:

Park Sales Tax

FY	Eligible Funding Sources	Amount
2022	Unfunded	\$53,000
		\$53,000

Master Plan:



6-10 Years

Grasslands Park Improvements	Ward	Begin Design	Begin Construction
	5	2023	2023
Description: Project will replace existing mulch playground safety	Eligible for Percent for Arts?		No
surface with a synthetic product.	Current Funding Request:		\$30,000
	Total Appropriated:		\$0
	Total City Project Cost:		\$30,000
	Est. Project Balance: 10	0/01/2014	\$0

Current Status:

Unfunded. Funding based on \$25,000 for synthetic playground safety surface and \$5,000 for misc park improvements

Factors Effecting Timing/Completion of Project:

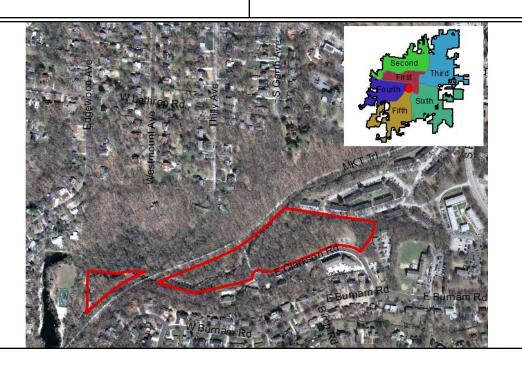
funding

Eligible Funding Sources:

Park Sales Tax

FY	Eligible Funding Sources	Amount
2023	Unfunded	\$30,000
		\$30,000

Master Plan:



6-10 Years

Jay Dix Station - Phase II	Ward	Begin Design	Begin Construction
	5	2020	2021
Description: Phase II development of Jay Dix Station including	Eligible for Percent for Arts?		No
parking improvements and pre-fab concrete restroom installation.	Current Funding Request:		\$150,000
	Total Appropriated:		\$0
	Total City Project Cost:		\$150,000
	Est. Project Balance: 10/	01/2014	\$0

Current Status:

Unfunded phase II development of Jay Dix Station will include additional parking, lighting of parking lot and installation of a prefab concrete restroom.

Factors Effecting Timing/Completion of Project:

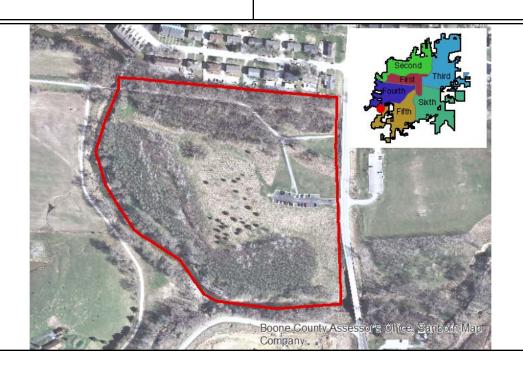
Project unfunded at this time

Eligible Funding Sources:

Future Ballot Issue - Park Sales Tax

FY	Eligible Funding Sources	Amount	
2021	Unfunded	\$150,000	
		\$150,000	

Master Plan:



Kiwanis Park Improvments	Ward	Begin Design	Begin Construction
	4	2019	2020
Description: Renovation of Kiwanis Park including shelter improvements and investigate options for adding a	Eligible for Percent for Arts? Current Funding Request:		No \$150,000
playground.	Total Appropriated:		\$0
	Total City Project Cost:		\$150,000
	Est. Project Balance:	10/01/2014	\$0

Current Status:

Unfunded. Staff refinished Kiwanis Park shelters in 2010. Other development options include creating space to add a playground and improve the trail.

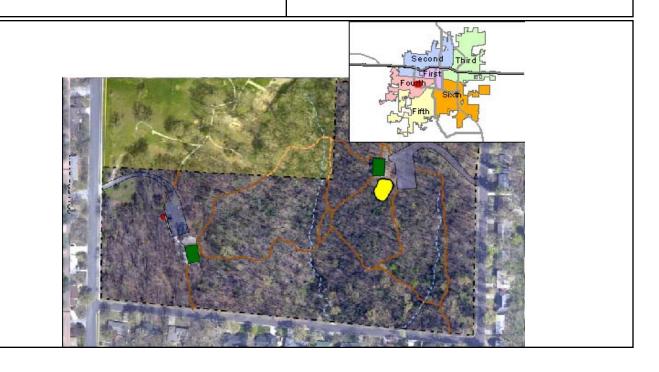
Factors Effecting Timing/Completion of Project:

Project is unfunded at this time.

Future ballot issue-Park Sales Tax

FY	Eligible Funding Sources	Amount
2020	Unfunded	\$150,000
		\$150,000

Master Plan:



Kyd Park Development	Ward	Begin Design	Begin Construction
	2	2019	2020
Description: Neighborhood park development to include a	Eligible for Percent	for Arts?	No
playground, single table picnic shelters and small open play field.	Current Funding Re	equest:	\$125,000
	Total Appropriated:		\$0
	Total City Project C	ost:	\$125,000
	Est. Project Balance	e: 10/01/2014	\$0

Current Status:

Unfunded project to develop property to include standard neighborhood park amenities.

Factors Effecting Timing/Completion of Project:

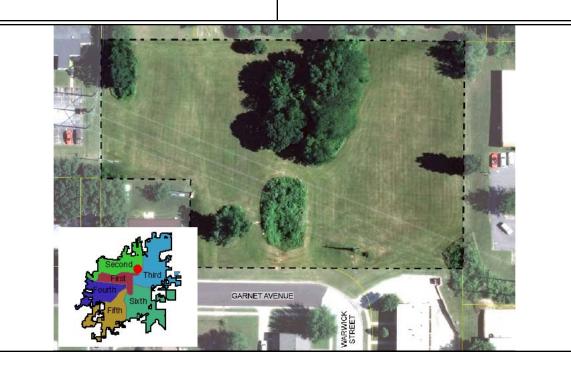
funding

Eligible Funding Sources:

Future ballot park sales tax

FY	Eligible Funding Sources	Amount
2020	Unfunded	\$125,000
		\$125.000

Master Plan:



\$256,000

\$0

Lions-Stephens Park Improvements	Ward	Begin Design	Begin Construction
	3	2020	2021
Project includes the replacement of the existing	Eligible for Percent Current Funding Re		No \$256,000
	Total Appropriated:	:	\$0

Total City Project Cost:

Est. Project Balance: 10/01/2014

Current Status:

Unfunded. Project includes replacing the existing shelter (\$80k), playground (\$75k) and playground safety surface (\$75k), misc park improvements (\$15k) and installation of two single table picnic shelters (\$11k)

Factors Effecting Timing/Completion of Project:

Funding availability.

Eligible Funding Sources:

Future ballot issue, CDBG

FY	Eligible Funding Sources	Amount
2021	Unfunded	\$256,000
		\$256,000

Master Plan:



\$0

Est. Project Balance: 10/01/2014

LOW Aquatic Facility Improvements	Ward	Begin Design	Begin Construction
	Outside City limits	2019	2020
Description: Project will renovate the existing swimming pool at Lake of the Woods Recreation Area including the	Eligible for Percent for Current Funding Reque		No \$454,000
addition of a sprayground and deck improvements.	Total Appropriated:		\$0
	Total City Project Cost:		\$454,000

Current Status:

Unfunded. Project includes pool renovations (\$250,000), improvements to the deck/lights (\$54,000) and the construction of a new sprayground (\$150,000).

Factors Effecting Timing/Completion of Project:

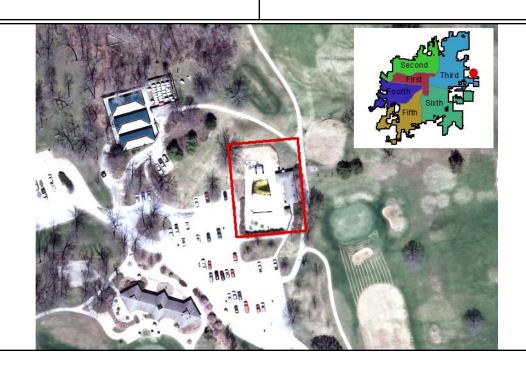
funding

Eligible Funding Sources:

Park Sales Tax, Rec Services User Fees

FY	Eligible Funding Sources	Amount
2020	Unfunded	\$454,000
		\$454,000

Master Plan:



Magnolia Falls Neighborhood Park Development	Ward	Begin Design	Begin Construction
	5	2020	2021
Description: Develop a neighborhood park on the 16 acre property	Eligible for Percent for	Arts?	No
located at 4820 S. Old Mill Creek Road.	Current Funding Request:		\$150,000
	Total Appropriated:		\$0
	Total City Project Cost:		\$150,000
	Est. Project Balance: 10	/01/2014	\$0

Current Status:

Property donated to the Parks and Recreation Department in 2013. Site would be an ideal location for a neighborhood park in Ward 5.

Factors Effecting Timing/Completion of Project:

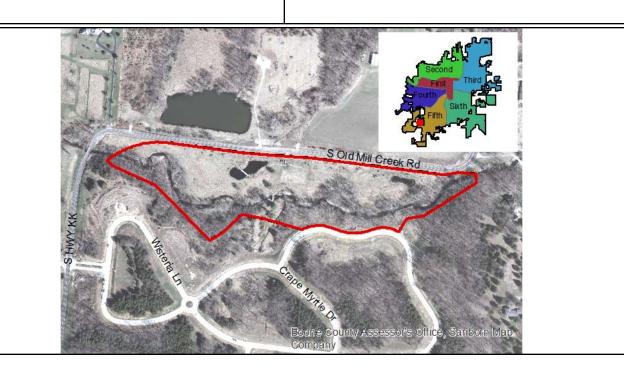
funding

Eligible Funding Sources:

Future Ballot Issue

FY	Eligible Funding Sources	Amount
2021	Unfunded	\$150,000
		\$150,000

Master Plan:



\$0

6-10 Years

Est. Project Balance: 10/01/2014

McKee St Park Improvements	Ward	Begin Design	Begin Construction
	3	2019	2020
Description: Improvements include renovations to the play field,	Eligible for Percent f	for Arts?	No
playground and safety surfacing, and construct a single table picnic shelter.	Current Funding Red	quest:	\$75,500
angle table plone shelter.	Total Appropriated:		\$0
	Total City Project Co	ost:	\$75,500

Current Status:

Unfunded. Project includes renovation of the baseball field (\$5k), replace playground (\$25k) and safety surface (\$25k), construct a new one table shelter (\$5,500) and misc park improvements (\$15k).

Factors Effecting Timing/Completion of Project:

funding

Eligible Funding Sources:

Park Sales Tax

FY	Eligible Funding Sources	Amount
2020	Unfunded	\$75,500
		\$75,500

Master Plan:

Orot	Second Third Sixth
McKee S	

6-10 Years

MLK Memorial & Battle Garden Improvements

Description:

Improvements to the MLK Memorial, Battle Garden, former wastewater office building, and addition of three single table picnic shelters and bike repair station.

Ward	Begin Design	Begin Construction
4	2022	2022
Eligible for Percent for Arts?		No
Current Funding Request:		\$121,000
Total Appropriated:		\$0
Total City Project Cost:		\$121,000
Est. Project Balance: 10/01/2014		\$0

Current Status:

Unfunded. Project includes funding for the wastewater building (\$75k), Memorial (\$15k), Landscaping (\$12k), 3 single table shelters (\$16,500), and installation of a new bike repair station (\$2,500).

Factors Effecting Timing/Completion of Project:

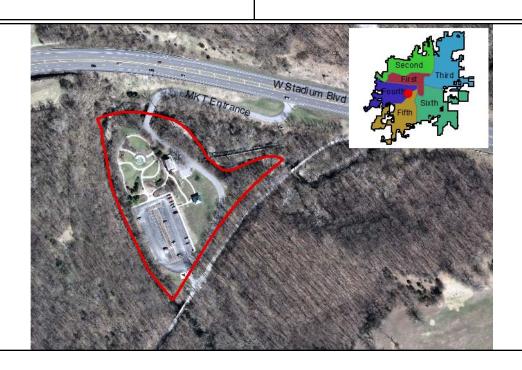
funding

Eligible Funding Sources:

Park Sales Tax

FY	Eligible Funding Sources	Amount
2022	Unfunded	\$121,000
		\$121,000

Master Plan:



Neighborhood Park Dev - Priority 2 (TBD)

Description:

As park land is acquired, funding will be needed to develop the park. Parks are usually developed in order of acquisition, unless development timing is driven by other factors. Staff anticipates several new park lands will be acquired before the end of the next ballot period.

Ward	Begin Design	Begin Construction
TBD	2019	2020
Eligible for Percent for Arts?		No
Current Funding Request:		\$150,000
Total Appropriated:		\$0
Total City Project Cost:		\$150,000
Est. Project Balance: 10/01/2014		\$0

Current Status:

Staff is pursuing land for neighborhood park acquisition.

Factors Effecting Timing/Completion of Project:

funding

Eligible Funding Sources:

Future Ballot Issue

FY	Eligible Funding Sources	Amount
2020	Unfunded	\$150,000
		\$150,000

Master Plan:



Nifong Park Improvements	Ward	Begin Design	Begin Construction
	6	2022	2022
Description: Project includes improvements to historic buildings, playgrounds, shelters, parking lot expansion, and site utility improvements for special event areas.	Eligible for Percent for Arts? Current Funding Request:		No \$779,500
	Total Appropriated:		\$0
	Total City Project Cost:		\$779,500
	Est. Project Balance: 10/01/2014		\$0

Current Status:

Unfunded. Projects are identified in 2013 master plan and include renovations to shelter, playground, parking lot expansion, historical buildings and construction of a new sign at Nifong Park.

Factors Effecting Timing/Completion of Project:

Funding and staff availability.

Eligible Funding Sources:

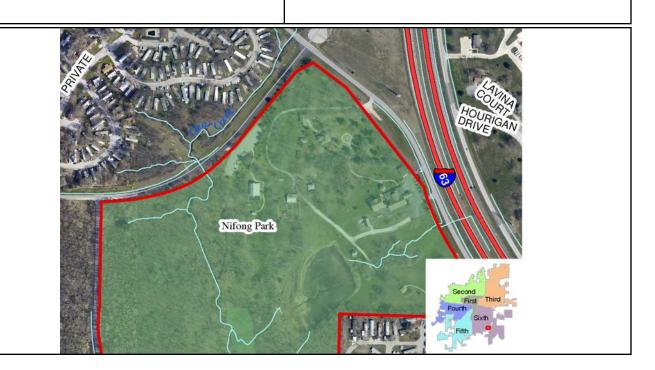
Park Sales Tax

FY Eligible Funding Sources Amount

2022 Unfunded \$779,500

\$779,500

Master Plan:



Nifong Park: Covered	Tractor	& Implement
Structure		

Description:

Improvements to the animal barn located at Nifong Park that would include the possible conversion of the old barn to a covered display for refurbished tractors & implements. Possible alternative design could include remodeling current barn and adding covered structure to the south of the barn in the location of the current animal pens.

Ward	Begin Design	Begin Construction
6	2020	2021
Eligible for Percent for Arts?		No
Current Funding Request:		\$250,000
Total Appropriated:		\$0
Total City Project Cost:		\$250,000
Est. Project Balance: 10/01/2014		\$0

Current Status:

Unfunded project. May have an individual interested in donation of historic equipment and farm implements as well as raise funds for this project.

Factors Effecting Timing/Completion of Project:

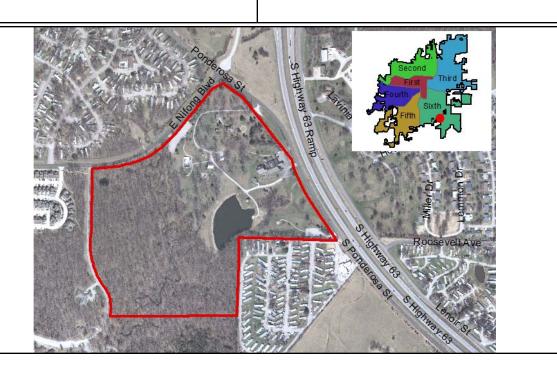
Project is unfunded at this time.

Eligible Funding Sources:

PST, future ballot issue

FY	Eligible Funding Sources	Amount
2021	Unfunded	\$250,000
		\$250,000

Master Plan:



Norma Sutherland Smith Park: Phase II	Ward	Begin Design	Begin Construction
	3	2019	2020
Description: Second phase of development to complete or	Eligible for Percent for	Arts?	No
significantly accomplish final park master plan.	Current Funding Reque	st:	\$250,000
	Total Appropriated:		\$0
	Total City Project Cost:		\$250,000
	Est. Project Balance: 10)/01/2014	\$0

Master plan currently being finalized in FY 2014 with \$250,000 funded for the first phase of development. This project will either finalize or complete a majority of the final park master plan.

Factors Effecting Timing/Completion of Project:

Project is unfunded at this time.

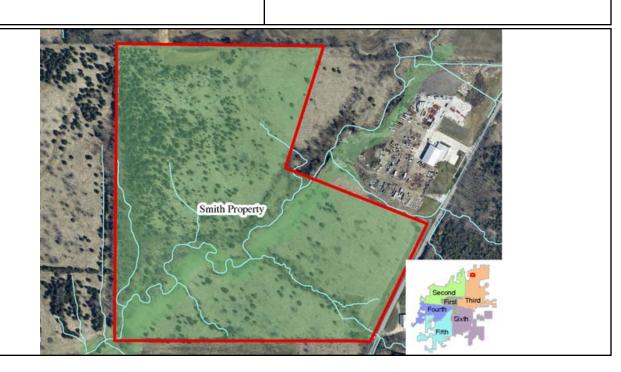
Eligible Funding Sources:

Future Park Sales Tax

FY	Eligible Funding Sources	Amount
2020	Unfunded	\$250,000
		\$250,000

Master Plan:

Parks, Recreation & Open Space Master Plan



Oakwood Hills Park Improvements	Ward	Begin Design	Begin Construction
	5	2021	2021
Description: Renovation of park including playground and safety	Eligible for Percent f	or Arts?	No
surfacing, fitness equipment, bridges, trails and	Current Funding Red	quest:	\$144,000
construction of a new small picnic shelter.	Total Appropriated:		\$0
	Total City Project Co	st:	\$144,000
	Est. Project Balance	: 10/01/2014	\$0

Unfunded. Projects include replace playground (\$25k) and safety surfacing (\$25k), fitness equipment (\$15k), bridge repairs/replacement (\$15k), convert gravel trails to concrete (\$24k) and construct a new small shelter (\$40k).

Factors Effecting Timing/Completion of Project:

funding

Eligible Funding Sources:

Park Sales Tax

FY	Eligible Funding Sources	Amount
2021	Unfunded	\$144,000
		\$144,000

Master Plan:

	Second Third Fifth Sixth	
	J. Roya d. C.	
La Rail Dr	Burnwood D	

Playground Equip Replacement	Ward	Begin Design	Begin Construction
	Citywide	2022	2023
Description: Replace 10-15+ year old playground equipment in the park system to meet current safety codes.	Eligible for Percent for A Current Funding Reques		No \$500,000
	Total Appropriated:		\$0
	Total City Project Cost:		\$500,000
	Est. Project Balance: 10/	01/2014	\$0

Unfunded. Playgrounds installed in the late 90's do not meet codes and will need replacing to comply. During replacement, department may want to consider alternate surfacing materials, such as ADA approved poured-in-place rubber or tile mats. This project may be phased.

Factors Effecting Timing/Completion of Project:

Project is unfunded at this time.

Eligible Funding Sources:

future ballot Park Sales Tax

FY	Eligible Funding Sources	Amount
2023	Unfunded	\$500,000
		\$500,000

Master Plan:

VV 763 So con dy Ward Ward Ward Ward	
740. FOUNT IN THE TOTAL TH	Third Ward Table 163 Sirth Ward AC

		_
ൗ	ൗ	7
c,	/	-/
•		

Proctor Park Improvements Begin **Begin** Ward Construction Design 2022 2022 **Description:** Eligible for Percent for Arts? No Improvements to Proctor Park including shelter replacement, playground and constructing a bridge **Current Funding Request:** \$105,000 connection to Bear Creek Trail **Total Appropriated:** \$0 **Total City Project Cost:** \$105,000 Est. Project Balance: 10/01/2014 \$0

Current Status:

Unfunded. Concept only. Project would replace the old shelter (\$40,000) that was destroyed by flooding and replace playground (\$25,000) with new equipment and synthetic safety surface (\$25,000) and misc. park improvements (\$15,000).

Factors Effecting Timing/Completion of Project:

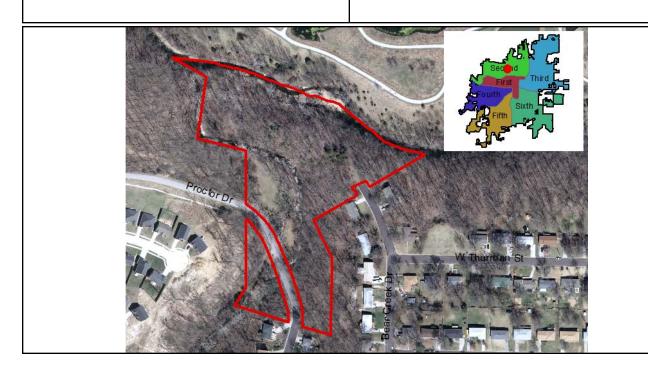
Project is unfunded at this time.

Eligible Funding Sources:

Park Sales Tax

FY Eligible Funding Sources Amount
2022 Unfunded \$105,000
\$105,000

Master Plan:



Racquetball Courts: Outdoor	Ward	Begin Design	Begin Construction
	TBD	2023	2023
Description: Construction of 4-6 outdoor racquetball courts at a	Eligible for Percent for A	rts?	No
location to be determined.	Current Funding Reques	t:	\$45,000
	Total Appropriated:		\$0
	Total City Project Cost:		\$45,000
	Est. Project Balance: 10/	01/2014	\$0

Unfunded. Concept. Construction of 4-6 outdoor concrete racquetball courts at a location to be determined.

Factors Effecting Timing/Completion of Project:

funding

Eligible Funding Sources:

Park Sales Tax

F	Y Eligible I	Funding Sources	Amount
20	23 Unfunded		\$45,000
			\$45,000

Master Plan:



Rock Bridge Park Improvements	Ward	Begin Design	Begin Construction
	5	2021	2021
Description: Project includes renovation of the shelter, playground, and play field.	Eligible for Percent for A		No \$115,000
	Total Appropriated:		\$0
	Total City Project Cost:		\$115,000
	Est. Project Balance: 10	/01/2014	\$0

Unfunded. Concept. Project includes shelter replacement (\$40,000), renovate playground (\$25,000), add synthetic surface to playground (\$25,000), improvements to play field and backstop (\$10,000) and misc park improvements (\$15,000).

Factors Effecting Timing/Completion of Project:

funding

Eligible Funding Sources:

Park Sales Tax

FY	Eligible Funding Sources	Amount
2021	Unfunded	\$115,000
		\$115,000

Master Plan:

	Second Third Third Sixth
Sierra Madrie	Age land
	M A Rambra DI

Rock Quarry Park: Building Improvements	Ward	Begin Design	Begin Construction
	6	2021	2022
Description: Funding for improvements to the 50+ year old house	Eligible for Percent for Arts?		No
and out buildings and parking lot expansion.	Current Funding Re	quest:	\$375,000
	Total Appropriated:		\$0
	Total City Project Cost:		\$375,000
	Est. Project Balance	e: 10/01/2014	\$0

Concept. Proposed improvements to the Rock Quarry Home (\$225,000), garage (\$85,000), parking lot expansion (\$50,000) and misc improvements (\$15,000).

Factors Effecting Timing/Completion of Project:

Project is unfunded at this time.

Eligible Funding Sources:

Park Sales Tax

FY	Eligible Funding Sources	Amount
2022	Unfunded	\$375,000
		\$375,000

Master Plan:

GRIVI Rock Quarry Parks	Second Third Fourth Sixth

Rothwell Park Improvements	Ward	Begin Design	Begin Construction
	4	2022	2022
Description: Proposed project is to renovate the existing trails and	Eligible for Percent for Arts?		No
replace the playground safety surfacing with an all	1		\$95,000
weather synthetic product.	Total Appropriated:		\$0
	Total City Project Co	st:	\$95,000
	Est. Project Balance:	10/01/2014	\$0

Unfunded.Concept. Project will replace the existing asphalt and gravel trail with concrete (\$55k), replace playground safety surfacing with synthetic material (\$25k) and misc park improvements (\$15k).

Factors Effecting Timing/Completion of Project:

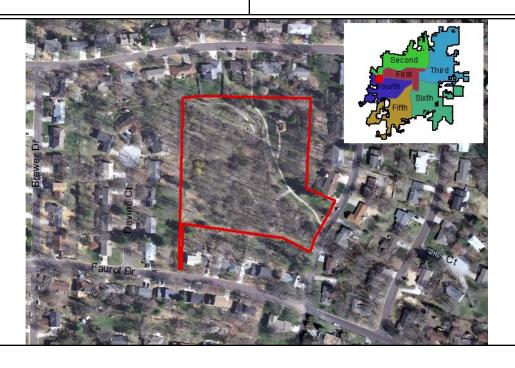
funding

Eligible Funding Sources:

Possible funding source is future renewal of Park Sales Tax

Master Plan:

FY	Eligible Funding Sources	Amount	
2022 Unfunded		\$95,000	
		\$95.000	



Shepard Park Improvements	Ward	Begin Design	Begin Construction
	6	2023	2024
Description: Project includes renovations to the restroom,	Eligible for Percent		No
playground, playground safety surface and misc. park improvements.	Current Funding Re Total Appropriated:	•	\$80,000 \$0
	Total City Project Cost:		\$80,000
	Est. Project Balance	e: 10/01/2014	\$0

Unfunded.Concept. Project includes renovations to the restroom (\$15k), playground (\$25k), synthetic playground surface (\$25k) and misc improvements (\$15k).

Factors Effecting Timing/Completion of Project:

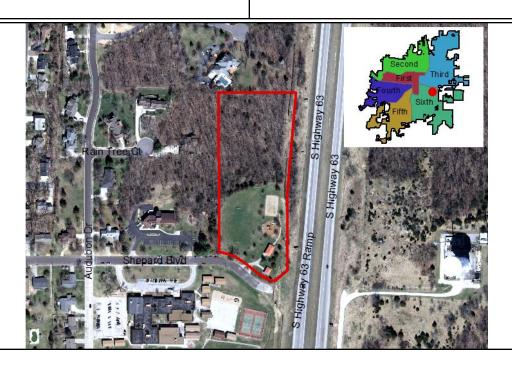
funding

Eligible Funding Sources:

Possible funding source is future renewal of Park Sales Tax

Master Plan:

FY	Eligible Funding Sources	Amount
2024	Unfunded	\$80,000
		\$80.000



\$0

Est. Project Balance: 10/01/2014

Smiley Lane Park Improvements	Ward	Begin Design	Begin Construction
	2	2021	2022
Description: Proposed project to replace playground safety surface with a synthetic product, convert gravel trail to concrete and miscellaneous park improvements.	Eligible for Percent Current Funding Re	equest:	No \$45,000
	Total Appropriated:		\$0
	Total City Project C	ost:	\$45,000

Current Status:

Unfunded. Concept. Project will replace playground safety surface with a synthetic product (\$25k), convert gravel trail to concrete (\$15k) and miscellaneous park improvements (\$5k).

Factors Effecting Timing/Completion of Project:

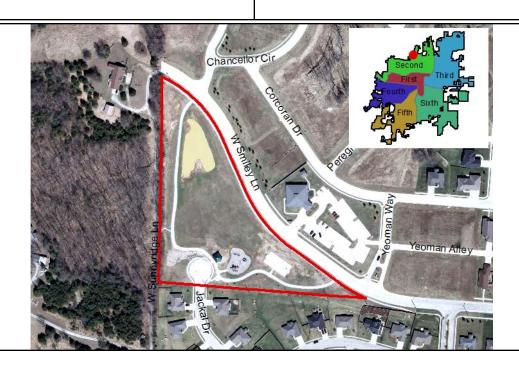
funding

Eligible Funding Sources:

Possible funding source is future renewal of Park Sales Tax

Master Plan:

FY	Eligible Funding Sources	Amount	
2022 Unfunded		\$45,000	
		\$45.000	



6-10 Years

Smithton Park Improvements	Ward	Begin Design	Begin Construction
	1	2024	2024
Description: Improvements to the existing facilities at Smithton	Eligible for Percent for	or Arts?	No
Neighborhood Park including the backstop,	Current Funding Req	uest:	\$98,000
playground, playground safety surface and trail.	Total Appropriated:		\$0
	Total City Project Cos	st:	\$98,000
	Est. Project Balance:	10/01/2014	\$0

Current Status:

Unfunded. Concept. Improvements to the backstop and field (\$10k), playground (\$25k), synthetic playground safety surface (\$25k), paving the gravel trail (\$23k) and misc park improvements (\$15k).

Factors Effecting Timing/Completion of Project:

funding

Eligible Funding Sources:

Possible funding source is future renewal of Park Sales Tax

Master Plan:

FY	Eligible Funding Sources	Amount
2024	Unfunded	\$98,000
		\$98.000



Stephens Lake Park: Botanical Garden
Imprv

Description:

This projects includes the development of botanical garden portion of the park including tree, flower and shrub collections, informal nature trails, a wetland demonstration area and prairie restoration area.

Ward	Begin Design	Begin Construction
3	2022	2022
Eligible for Percent for A	No	
Current Funding Request:		\$140,000
Total Appropriated:	\$0	
Total City Project Cost:	\$140,000	
Est. Project Balance: 10/01/2014		\$0

Current Status:

Unfunded. This projects includes the development of informal garden nature trails (\$10k), fruit tree collection (\$20k), wetland demonstration area (\$50k), shrub and perennial collection (\$20k), prairie restoration area (\$20k) and ornamental tree collection (\$20k).

Factors Effecting Timing/Completion of Project:

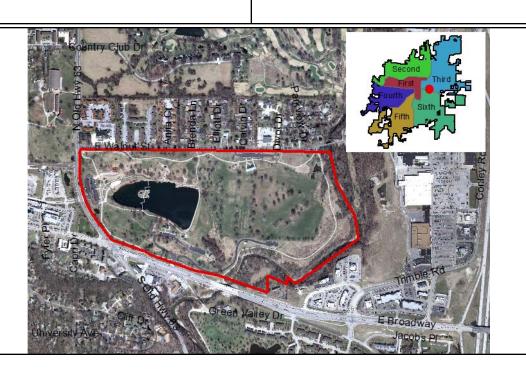
funding

Eligible Funding Sources:

Park Sales Tax

FY	Eligible Funding Sources	Amount
2022	Unfunded	\$140,000
		\$140,000

Master Plan:



Stephens Lake Park: E. Walnut
Development

Description:

Project will construct a large shelter, playground, restroom and 120 car parking lot north of lake with entry off of East Walnut Street.

Ward	Begin Design	Begin Construction
3	2020	2021
Eligible for Percent for A	No	
Current Funding Request:		\$450,000
Total Appropriated:		\$0
Total City Project Cost:		\$450,000
Est. Project Balance: 10/01/2014		\$0

Current Status:

Unfunded. Project will construct a 120 space parking lot (\$125k), large shelter (\$125k), restroom (\$150k) and playground (\$50k) off of East Walnut.

Factors Effecting Timing/Completion of Project:

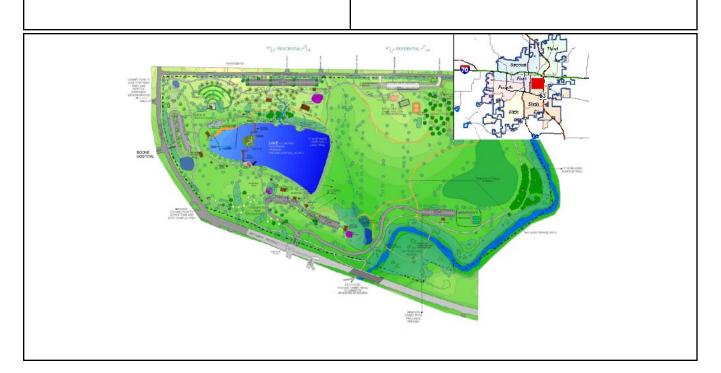
Project is unfunded at this time.

Eligible Funding Sources:

Future renewal of Park Sales Tax

FY	Eligible Funding Sources	Amount
2021	Unfunded	\$450,000
		\$450,000

Master Plan:



Stephens Lake Park: Lake & Sprayground Improvemnt

Description:

This project includes improvements to the sprayground and a new medium shelter, beach changing room, and misc improvements. Shelter to be located off of Old 63 lot & may be used for special events such as Art in the Park.

Ward	Begin Design	Begin Construction
3	2022	2023
Eligible for Percent for A	No	
Current Funding Request:		\$190,000
Total Appropriated:	\$0	
Total City Project Cost:		\$190,000
Est. Project Balance: 10/01/2014		\$0

Current Status:

Unfunded. This project includes improvements to the sprayground (\$70k), a new medium shelter (\$80k), beach changing room (\$25k), and misc improvements (\$15k).

Factors Effecting Timing/Completion of Project:

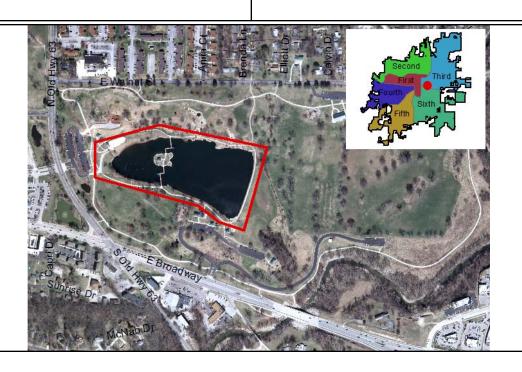
funding

Eligible Funding Sources:

Park Sales Tax

FY	Eligible Funding Sources	Amount
2023	Unfunded	\$190,000
		\$190,000

Master Plan:



Stephens Lake Park: Playground Improvements	Ward	Begin Design	Begin Construction
impro remense	3	2022	2022
Description: Replacing existing mulch playground safety surface	Eligible for Percent for Arts?		No
with a synthetic safety surface.	Current Funding Request:		\$150,000
	Total Appropriated:		\$0
	Total City Project Cost:		\$150,000
	Est. Project Balance: 10/01/2014		\$0

Unfunded. Replace existing mulch playground safety surface with a synthetic safety surface at Stephens Lake Park playground.

Factors Effecting Timing/Completion of Project:

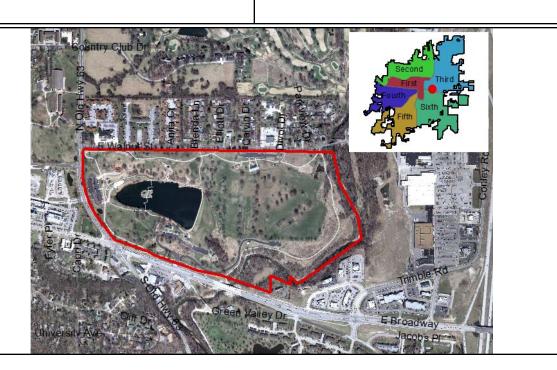
funding

Eligible Funding Sources:

Park Sales Tax

FY	Eligible Funding Sources	Amount
2022	Unfunded	\$150,000
		\$150,000

Master Plan:



Stephens Lake Park: Southeast Trailhead Improvemnt

Description:

This area serves as a trailhead for the Hinkson Trail and connects to the Hominy Creek Trail. Proposed improvements to the southeast section of the park includes a new restroom, parking lot expansion, drinking fountain, and maintenance area.

Ward	Begin Design	Begin Construction
3	2022	2022
Eligible for Percent for A	No	
Current Funding Request:		\$175,000
Total Appropriated:	\$0	
Total City Project Cost:		\$175,000
Est. Project Balance: 10/01/2014		\$0

Current Status:

Unfunded. Concept. May become a higher priority as the Hinkson Creek Trail is constructed to the north of Stephens Lake Park.

Factors Effecting Timing/Completion of Project:

funding

Eligible Funding Sources:

Possible funding source is future renewal of Park Sales Tax

Master Plan:

FY	Eligible Funding Sources	Amount
2022	Unfunded	\$175,000
		\$175,000



6-10 Years

Strawn Rd Property Phase II

Description:

Master plan process is still underway. Pending final master plan, this project could include road construction, additional parking, shelter, playground and completion of practice soccer fields.

Ward	Begin Design	Begin Construction
4	2020	2021
Eligible for Percent for A	No	
Current Funding Request:		\$250,000
Total Appropriated:		\$0
Total City Project Cost:	\$250,000	
Est. Project Balance: 10	\$0	

Current Status:

Phase I improvements currently in the planning process and phase II improvements will be based on completed master plan for the park property.

Factors Effecting Timing/Completion of Project:

funding

Eligible Funding Sources:

Future renewal of Park Sales Tax

FY	Eligible Funding Sources	Amount
2021	Unfunded	\$250,000
		\$250,000

Master Plan:

Second Third Fourth Sixth
The state of the s

\$0

Est. Project Balance: 10/01/2014

Synthetic Turf - Athletic Field	Ward	Begin Design	Begin Construction
	TBD	2019	2020
Description: Installation of synthetic turf on one athletic field in order to host games, tournaments and events without	Eligible for Percent fo		No \$800,000
fear of cancellation due to inclement weather. Location to be determined through public input and	Total Appropriated:		\$0
location needs.	Total City Project Cos	st:	\$800,000

Current Status:

Unfunded project to install synthetic turf on one athletic field in order to host large tournaments and events without fear of cancellation due to inclement weather. Potential location to be determined based on public input and need for field. Synthetic turf field would be used for soccer, football, lacrosse and other sports as needed.

Factors Effecting Timing/Completion of Project:

Project is unfunded at this time

Eligible Funding Sources:

Future ballot issue, donations, grants, RSR

FY	Eligible Funding Sources	Amount
2020	Unfunded	\$800,000
		\$800,000

Master Plan:

	NAT.		
		- No.	4
			_

Tennis Courts: Enclose 4 cts with	Air
Structure	

Description:

Project includes the construction of an air structure over a 4-court complex. Project location is to be determined pending analysis of which courts will work best.

Ward	Begin Design	Begin Construction
TBD	2021	2022
Eligible for Percent for A	No	
Current Funding Request:		\$400,000
Total Appropriated:		\$0
Total City Project Cost:		\$400,000
Est. Project Balance: 10/01/2014		\$0

Current Status:

Unfunded. Potential locations include Cosmo-Bethel or Cosmo Rec Area tennis courts.

Factors Effecting Timing/Completion of Project:

funding

Eligible Funding Sources:

Park Sales Tax, Donations

	FY	Eligible Funding Sources	Amount
2022		Unfunded	\$400,000
			\$400,000

Master Plan:



Twin Lakes Rec Area: Aquatic Facility-Pool	Ward	Begin Design	Begin Construction
	4	2019	2020
Description: Construct a 25 meter swimming pool at Little Mates	Eligible for Percent for Arts?		No
Cove in the Twin Lakes Recreation Area.	Current Funding Request:		\$1,500,000
	Total Appropriated:		\$0
	Total City Project Cos	st:	\$1,500,000
	Est. Project Balance:	10/01/2014	\$0

Unfunded. Concept. Public input indicated a desire for a chlorinated swimming pool to replace the closed lake swimming area.

Factors Effecting Timing/Completion of Project:

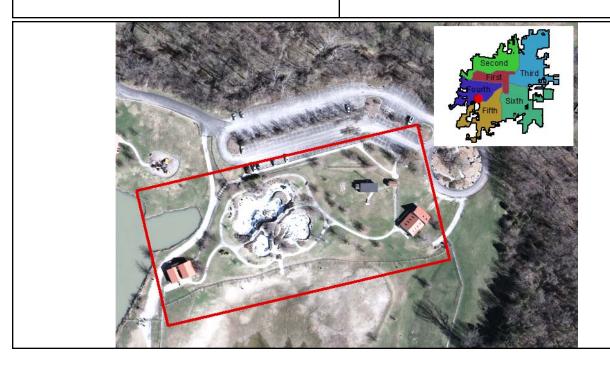
funding

Eligible Funding Sources:

Possible renewal of Park Sales Tax, Rec Services User Fee funds

Master Plan:

FY Eligible Funding Sources		Amount
2020	Unfunded	\$1,500,000
		\$1,500,000



6-10 Years

Twin Lakes Rec Area: Lake & Misc Par	k
Improvements	

Description:

Improvements to the large lake, playground, playfield, parking lot and addition of a deep well.

Ward	Begin Design	Begin Construction
4	2021	2022
Eligible for Percent for A	No	
Current Funding Request:		\$411,500
Total Appropriated:		\$0
Total City Project Cost:		\$411,500
Est. Project Balance: 10/01/2014		\$0

Current Status:

Unfunded. Concept plan includes lake improvements (\$150k), deep well (\$100k), develop playfield (\$10k), synthetic playground surface (\$50k), new single table shelters (\$16,500), 30 parking spaces (\$70k) and misc park improvements (\$15k).

Factors Effecting Timing/Completion of Project:

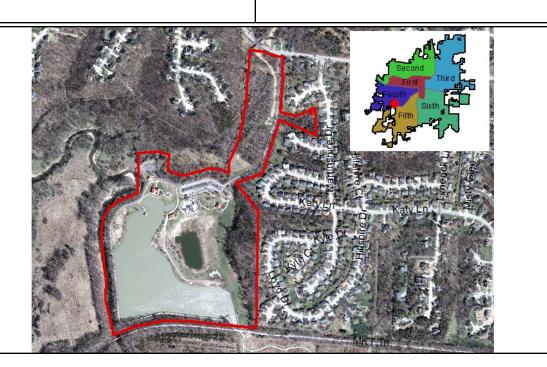
funding

Eligible Funding Sources:

Park Sales Tax

FY	Eligible Funding Sources	Amount
2022	Unfunded	\$411,500
		\$411.500

Master Plan:



\$0

Est. Project Balance: 10/01/2014

Valleyview Park Improvements	Ward	Begin Design	Begin Construction
	2	2023	2023
Description: Proposed improvements include new playground safety surface, replacing gravel trail with concrete, addition of outdoor fitness equipment and misc park	Eligible for Percent Current Funding Re		No \$130,000
improvements.	Total Appropriated:	:	\$0
	Total City Project C	ost:	\$130,000

Current Status:

Unfunded. Concept.

Factors Effecting Timing/Completion of Project:

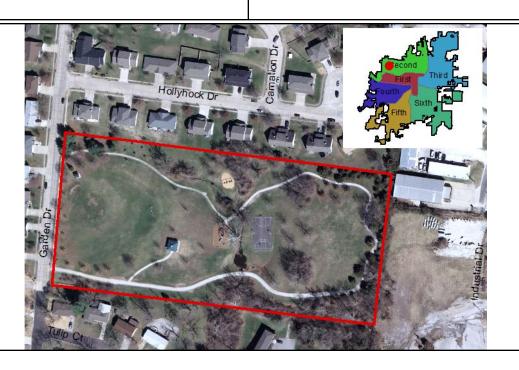
funding

Eligible Funding Sources:

Possible funding source is future renewal of Park Sales Tax

Master Plan:

FY	Eligible Funding Sources	Amount
2023	Unfunded	\$130,000
		\$130,000



Waters-Moss Develop Phase II: Waters	&
Jones Bldgs	

Description:

Second phase development includes renovating the former Waters & Jones homes, the large white storage building and misc. park improvements.

Ward	Begin Design	Begin Construction
6	2019	2020
Eligible for Percent for A	No	
Current Funding Request:		\$250,000
Total Appropriated:		\$0
Total City Project Cost:		\$250,000
Est. Project Balance: 10/01/2014		\$0

Current Status:

Unfunded. Second phase development of the Waters-Moss Property includes renovating the former Waters home, Jones home, the large white storage building and misc park improvements.

Factors Effecting Timing/Completion of Project:

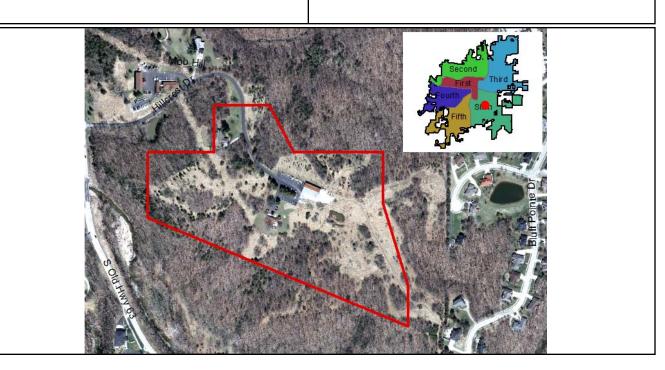
funding

Eligible Funding Sources:

Future ballot issue, Park Sales Tax

FY	Eligible Funding Sources	Amount
2020	Unfunded	\$250,000
		\$250,000

Master Plan:



Westwinds Park Improvements Begin **Begin** Ward Construction Design 2022 2021 **Description: Eligible for Percent for Arts?** No Improvements include renovation of playground and safety surfacing material and converting existing **Current Funding Request:** \$75,000 gravel trail to concrete. **Total Appropriated:** \$0 **Total City Project Cost:** \$75,000 Est. Project Balance: 10/01/2014 \$0

Current Status:

Unfunded. Concept. Project includes improvements to the playground, replacing existing playground surfacing with synthetic product, converting the existing gravel trail to concrete and misc improvements such as signs, fencing and shelter.

Factors Effecting Timing/Completion of Project:

Detail Project Pages

funding

Eligible Funding Sources:

Possible funding source is future renewal of Park Sales Tax

Master Plan:

FY	Eligible Funding Sources	Amount
2022	Unfunded	\$75,000
		\$75.000



Worley St Park Improvement	Ward	Begin Design	Begin Construction
	1	2020	2020
Description: Worley Street Park improvements to the playground,	Eligible for Percent fo	r Arts?	No
playground surfacing, fencing, lighting and entry.	Current Funding Request:		\$65,000
	Total Appropriated:		\$0
	Total City Project Cos	t:	\$65,000
	Est. Project Balance:	10/01/2014	\$0

Concept plan.

Factors Effecting Timing/Completion of Project:

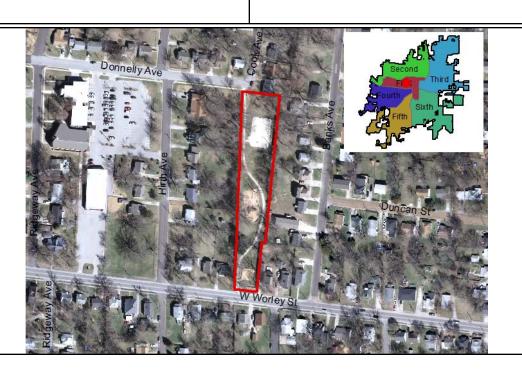
funding

Eligible Funding Sources:

Future renewal of Park Sales Tax

FY	Eligible Funding Sources	Amount
2020	Unfunded	\$65,000
		\$65,000

Master Plan:



6-10 Years

Bear Cr Trail renovation-Creasy to Skatepk

Description:

Hard surface of trail due to washout areas and regrading to lessen slopes of the big hill on BCT connecting Cosmo Skate Park to Creasy Springs trailhead. Part of Twin Lakes Vanderveen bikeway. (see C00353)

Ward	Begin Design	Begin Construction
2	2022	2022
Eligible for Percent for A	No	
Current Funding Request	\$1,075,000	
Total Appropriated:	\$0	
Total City Project Cost:		\$1,075,000
Est. Project Balance: 10/01/2014		\$0

Current Status:

Unfunded. Project was proposed for non-motorized grant (GNM) funding and is now a proposed unfunded trail project. Trail study was funded by GNM.

Factors Effecting Timing/Completion of Project:

Unfunded - possible ballot issue.

Eligible Funding Sources:

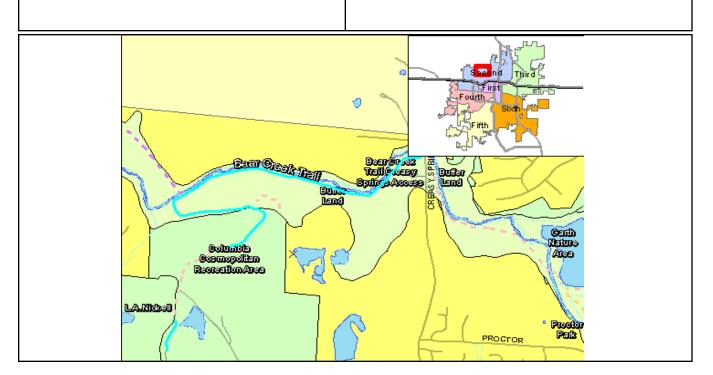
Parks Sales Tax

 FY
 Eligible Funding Sources
 Amount

 2022
 Unfunded
 \$1,075,000

 \$1,075,000
 \$1,075,000

Master Plan:



6-10 Years

Bear Creek Trail: CCRA to Blackfoot Rd.

Description:

A trail connecting from the Bear Creek Trail in the northwest part of Cosmo Park along the Bear Creek up to Blackfoot Rd. This is approximately 0.5 miles and involves one bridge over Bear Creek.

Ward	Begin Design	Begin Construction
2	2023	2023
Eligible for Percent for A	No	
Current Funding Request:		\$500,000
Total Appropriated:		\$0
Total City Project Cost:	\$500,000	
Est. Project Balance: 10/01/2014		\$0

Current Status:

Unfunded proposed trail project

Factors Effecting Timing/Completion of Project:

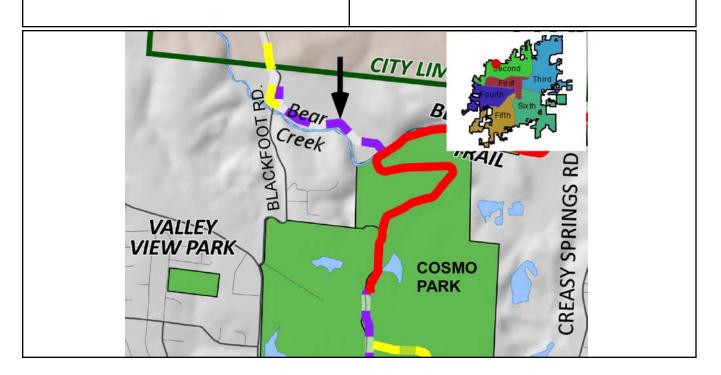
funding

Eligible Funding Sources:

Park Sales Tax

FY	Eligible Funding Sources	Amount
2023	Unfunded	\$500,000
		\$500,000

Master Plan:



Bear Creek Trail: Lange to Fairgrounds	Ward	Begin Design	Begin Construction
	2,3	2023	2023
Description: Connecting Lange School to Fairgrounds/Atkins Tract.	Eligible for Percent for	Arts?	No
	Current Funding Request:		\$2,600,000
	Total Appropriated:		\$0
	Total City Project Cost:		\$2,600,000
	Est. Project Balance: 10)/01/2014	\$0

Current Status:

Unfunded. Staff is reviewing plats as they are submitted in order to secure easements when available.

Factors Effecting Timing/Completion of Project:

Unfunded - possible ballot issue.

Eligible Funding Sources:

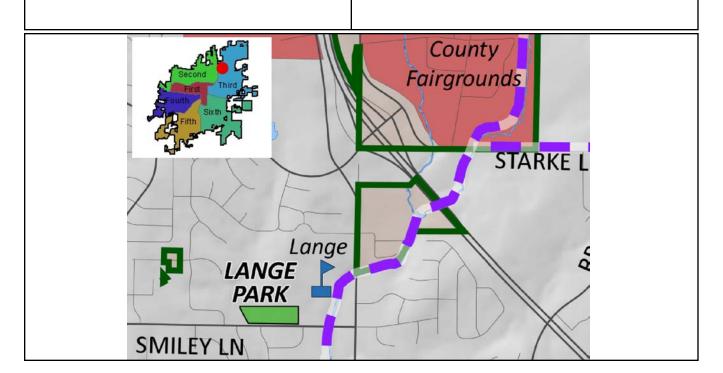
Park Sales Tax, Grant

 FY
 Eligible Funding Sources
 Amount

 2023
 Unfunded
 \$2,600,000

 \$2,600,000
 \$2,600,000

Master Plan:



COLT RR Trail ph 1: Columbia College to
Vandiver

Description:

1.5 miles of trail along Colt railroad connecting Columbia College area to Vandiver Rd along Colt RR ROW. Detailed cost estimates have not been created. Bridges over Business Loop 70 and I-70 may be very expensive.

Ward	Begin Design	Begin Construction
3	2023	2024
Eligible for Percent for A	No	
Current Funding Request:		\$3,000,000
Total Appropriated:		\$0
Total City Project Cost:	\$3,000,000	
Est. Project Balance: 10/01/2014		\$0

Current Status:

Proposed unfunded trail

Factors Effecting Timing/Completion of Project:

Funding

Eligible Funding Sources:

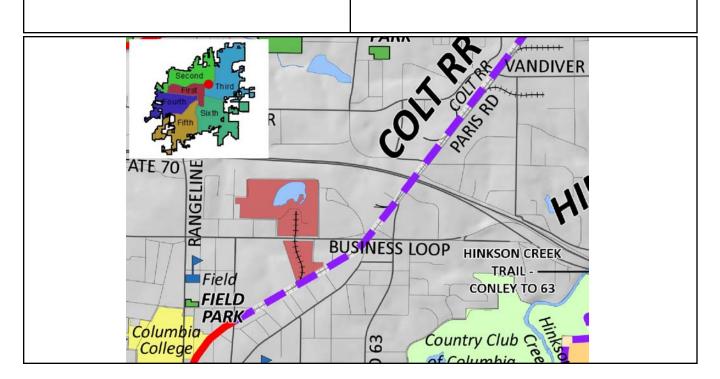
Future ballot issue, grant, federal funds

 FY
 Eligible Funding Sources
 Amount

 2024
 Unfunded
 \$3,000,000

 \$3,000,000
 \$3,000,000

Master Plan:



Cosmo Park Bear Creek Boardwalk Renovation	Ward	Begin Design	Begin Construction
	2	2022	2023
Description: Replace wooden boardwalk on Bear Creek Nature Trail in Columbia Cosmopolitan Recreation Area (CCRA)	Eligible for Percent for Arts? Current Funding Request:		No \$125,000
	Total Appropriated:		\$0
	Total City Project Co	ost:	\$125,000
	Est. Project Balance	: 10/01/2014	\$0

Unfunded. The wooden boardwalk is approx 20 yrs old and repairs are not sufficient.

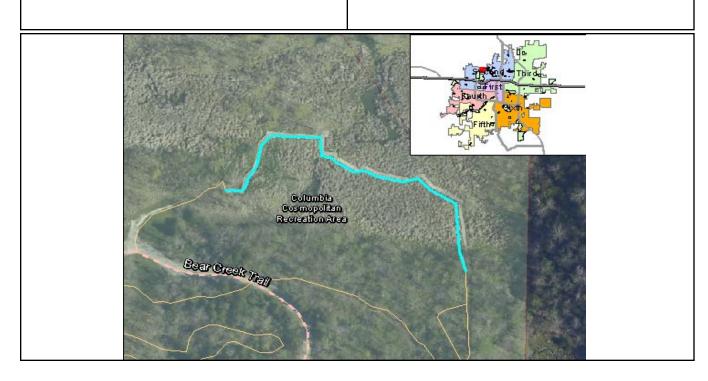
Factors Effecting Timing/Completion of Project:

Funding and cost of replacement products.

Eligible Funding Sources:	FY	Eligible Funding Sources		
	Park Sales Tax	2023	Unfunded	

\$125,000 \$125,000

Master Plan:



448

Cow Branch: Providence to Auburn Hlls	Ward	Begin Design	Begin Construction
	2	2022	2023
Description: Cow Branch Trail from Providence Road to Auburn	Eligible for Percent for Arts?		No
Hills Park. Project includes 1.4 miles of concrete trail,	Current Funding Req	uest:	\$1,820,000
1 bridge, 3 on-grade crossings.	Total Appropriated:		\$0
	Total City Project Cos	st:	\$1,820,000
	Est. Project Balance:	10/01/2014	\$0

Current Status:

Unfunded - Project was proposed for non-motorized grant funding as an acquisition project and is now a possible unfunded trail project with acquisition built into the cost of the trail.

Factors Effecting Timing/Completion of Project:

Unfunded - possible ballot issue. Successful acquisition of ROW.

Eligible Funding Sources:

Unfunded - possible ballot issue

 FY
 Eligible Funding Sources
 Amount

 2022
 Unfunded
 \$1,820,000

 \$1,820,000
 \$1,820,000

Master Plan:



Hinkson Cr Trail: Old 63 to East Campus Connector	Ward	Begin Design	Begin Construction
Commission	6	2022	2022
Description: Project replaces the former Rock Hill Park Connector.	Eligible for Percent for Arts? Current Funding Request:		No \$1,740,000
	Total Appropriated:		\$0
	Total City Project Cost:		\$1,740,000
	Est. Project Balance: 10/0	1/2014	\$0

Unfunded. This project may be replaced with PW project 1766 (GNM: Shepard to Rollins) depending on the route chosen in their funded Getabout project. Design and cost estimate being done by Getabout. Costs based on trail winding down steep hill, 7/10 mile with switch backs, may require the purchase of 37 acres which could add to project cost.

Factors Effecting Timing/Completion of Project:

funding

Eligible Funding Sources:

Future Ballot Issue

FY Eligible Funding Sources		Amount
2022	Unfunded	\$1,740,000
		\$1,740,000

Master Plan:



Hinkson Creek Trail: Step	hens to Vandiver
Pedway	

Description:

Trail from Stephens Lake Park to the existing pedway along Vandiver Rd. Est length: 2.5 miles. At least one bridge will be required.

Ward	Begin Design	Begin Construction
3	2023	2023
Eligible for Percent for A	No	
Current Funding Request:		\$2,700,000
Total Appropriated:		\$0
Total City Project Cost:	\$2,700,000	
Est. Project Balance: 10/01/2014		\$0

Current Status:

Unfunded proposed trail.

Factors Effecting Timing/Completion of Project:

funding

Eligible Funding Sources:

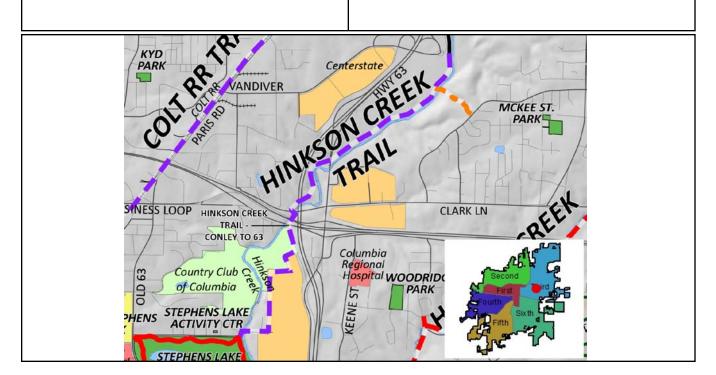
Future ballot issue, Park Sales Tax

 FY
 Eligible Funding Sources
 Amount

 2023
 Unfunded
 \$2,700,000

 \$2,700,000
 \$2,700,000

Master Plan:



Hinkson Creek Trail:	Vandiver pedway to
Colt RR	

Description:

A connector trail from the Hinkson Creek Trail to the Colt RR trail. Approx. 0.8 miles. Follows US Hwy 63 road Right-Of-Way. Includes an on-grade crossing or ped. bridge over Route B. Cost est. may be much higher if ped. bridge over Route B included.

Ward	Begin Design	Begin Construction
3	2024	2024
Eligible for Percent for Arts?		No
Current Funding Request:		\$1,300,000
Total Appropriated:		\$0
Total City Project Cost:		\$1,300,000
Est. Project Balance: 10	\$0	

Current Status:

Proposed unfunded trail

Factors Effecting Timing/Completion of Project:

funding

Eligible Funding Sources:

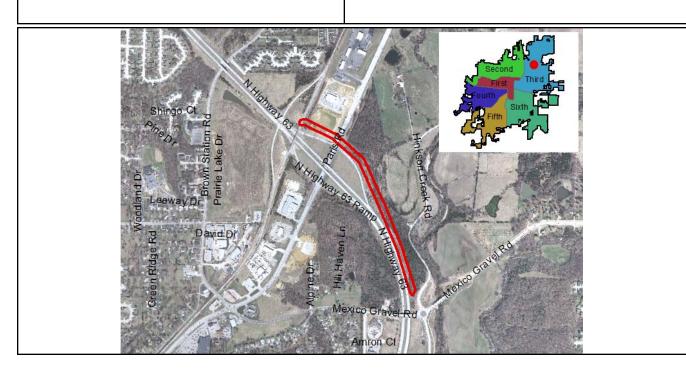
Park Sales Tax

 FY
 Eligible Funding Sources
 Amount

 2024
 Unfunded
 \$1,300,000

 \$1,300,000
 \$1,300,000

Master Plan:



Hominy Creek Trail: Old 63 to Green Valley

Description:

A trail connecting the Hinkson Creek Trail at Old 63 to the Hominy Creek Trail at Green Valley Drive. One bridge may be required. Trail distance is 0.8 miles.

Ward	Begin Design	Begin Construction
6	2022	2023
Eligible for Percent for Arts?		No
Current Funding Request:		\$800,000
Total Appropriated:		\$0
Total City Project Cost:		\$800,000
Est. Project Balance: 10/01/2014		\$0

Current Status:

Proposed unfunded trail

Factors Effecting Timing/Completion of Project:

funding

Eligible Funding Sources:

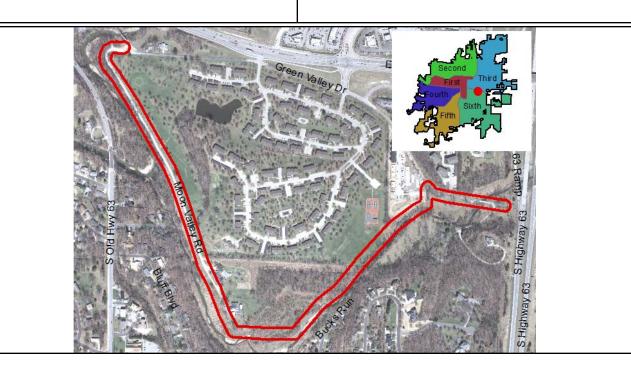
Park Sales Tax

 FY
 Eligible Funding Sources
 Amount

 2022
 Unfunded
 \$800,000

 \$800,000
 \$800,000

Master Plan:



MKT Bridge Replacement: #10	Ward	Begin Design	Begin Construction
	4 & 5	2022	2022
Description: Replace wooden bridge #10 on the MKT Trail. This is	Eligible for Percent for	Arts?	No
one of the four bridges prioritized for replacement as	Current Funding Reque	st:	\$320,000
recommended by the bridge engineering study completed in May 2013	Total Appropriated:		\$0
	Total City Project Cost:		\$320,000
	Est. Project Balance: 10)/01/2014	\$0

Current Status:

An engineering study was completed in May 2013 to assess the condition of the bridges on the MKT Trail. Four of the bridges were found to have deteriorating substructures, restricting their load limits. This project will replace one (bridge #10) of the four bridges identified for replacement. The other three bridges (#2, 7, & 8) will be set up as a separate project.

Factors Effecting Timing/Completion of Project:

funding

Eligible Funding Sources:

Future Ballot Issue

FY	Eligible Funding Sources	Amount
2022	Unfunded	\$320,000
		\$320,000

Master Plan:



6-10 Years

MKT Providence Rd boardwalk replacement

Description:

Replacement of the wood boardwalk near the intersection of Providence Rd and Stewart Rd. Before the MKT Trail went below Providence Rd this was the on-grade route for the trail.

Ward	Begin Design	Begin Construction
1	2020	2021
Eligible for Percent for Arts?		No
Current Funding Request:		\$200,000
Total Appropriated:		\$0
Total City Project Cost:		\$200,000
Est. Project Balance: 10/01/2014		\$0

Current Status:

Unfunded project

Factors Effecting Timing/Completion of Project:

funding

Eligible Funding Sources:

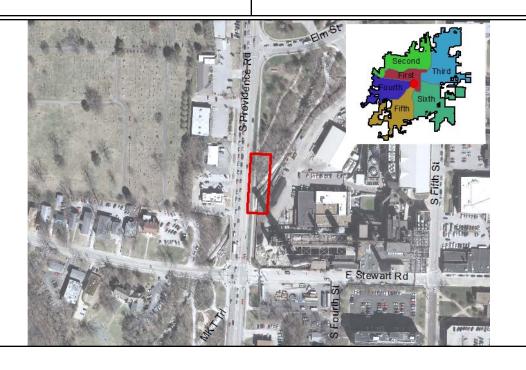
Park Sales Tax

 FY
 Eligible Funding Sources
 Amount

 2021
 Unfunded
 \$200,000

 \$200,000
 \$200,000

Master Plan:



MKT Trail: New Restroom at Flat Branch Park

Description:

This project will construct a restroom with storage space at Flat Branch Phase I which serves as the downtown trailhead for the MKT Trail.

Ward	Begin Design	Begin Construction
1	2022	2022
Eligible for Percent for Arts?		No
Current Funding Request:		\$200,000
Total Appropriated:		\$0
Total City Project Cost:		\$200,000
Est. Project Balance: 10/01/2014		\$0

Current Status:

Unfunded. The original plan for Flat Branch Phase I included a restroom. It was eliminated from the plan due to lack of funding

Factors Effecting Timing/Completion of Project:

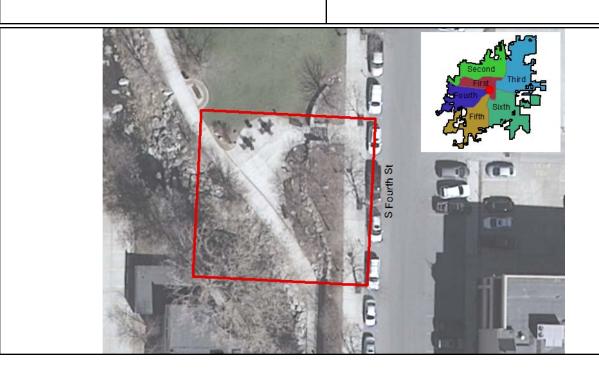
funding

Eligible Funding Sources:

Park Sales Tax

FY	Eligible Funding Sources	Amount
2022	Unfunded	\$200,000
		\$200,000

Master Plan:



N Fork Grindstone Trail: Confluence t	o
Eastport Pk	

Description:

Trail connecting from the confluence of the north and south forks of the Grindstone Creek to Eastport Park. Estimated length 2.7 miles.

Ward	Begin Design	Begin Construction
6,3 2021		2022
Eligible for Percent for Arts?		No
Current Funding Request:		\$2,700,000
Total Appropriated:		\$0
Total City Project Cost:		\$2,700,000
Est. Project Balance: 10/01/2014		\$0

Current Status:

Unfunded trail

Factors Effecting Timing/Completion of Project:

Funding.

Eligible Funding Sources:

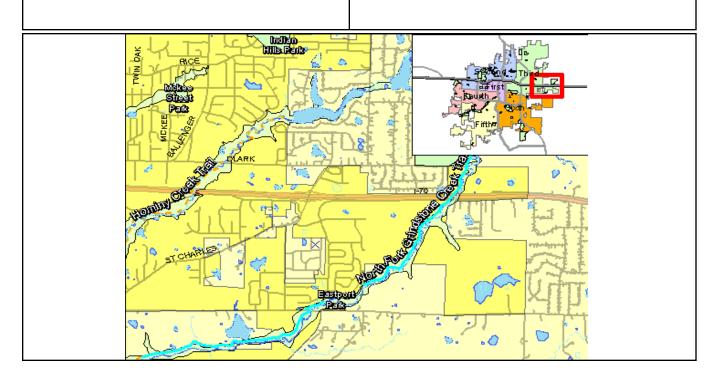
Park Sales Tax, Grant

 FY
 Eligible Funding Sources
 Amount

 2022
 Unfunded
 \$2,700,000

 \$2,700,000
 \$2,700,000

Master Plan:



Perche Creek Trail	oh 3: Broadway to	I-70
--------------------	-------------------	------

Description:

A trail along Perche creek from the future Broadway bridge over Perche Creek to I-70. This section is approx. 1.4 miles long and has at least 2 major bridges over Perche Creek.

Ward	Begin Design	Begin Construction
2,4	2023	2023
Eligible for Percent for Arts?		No
Current Funding Request:		\$2,600,000
Total Appropriated:		\$0
Total City Project Cost:		\$2,600,000
Est. Project Balance: 10/01/2014		\$0

Current Status:

proposed unfunded trail

Factors Effecting Timing/Completion of Project:

funding

Eligible Funding Sources:

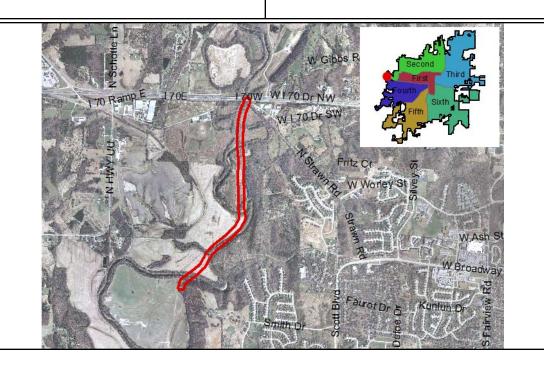
Park Sales Tax

 FY
 Eligible Funding Sources
 Amount

 2023
 Unfunded
 \$2,600,000

 \$2,600,000
 \$2,600,000

Master Plan:



Perche Crk Trail Ph 2: Gillespie to	5
Broadway	

Description:

Connecting the Perche Creek Trail from Gillespie Bridge Road to the future Broadway bridge over Perche Creek. Approx. 1.5 miles and two major bridges.

Ward	Begin Design	Begin Construction
4	2023	2023
Eligible for Percent for Arts?		No
Current Funding Request:		\$2,800,000
Total Appropriated:		\$0
Total City Project Cost:		\$2,800,000
Est. Project Balance: 10/01/2014		\$0

Current Status:

Proposed unfunded trail.

Factors Effecting Timing/Completion of Project:

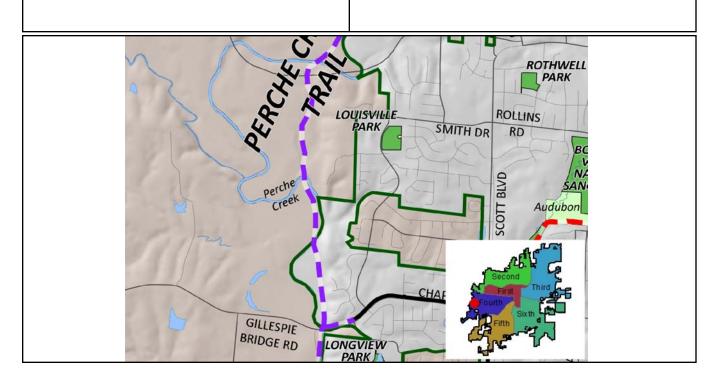
funding

Eligible Funding Sources:

Future Ballot Issue

FY	Eligible Funding Sources	Amount
2023	Unfunded	\$2,800,000
		\$2,800,000

Master Plan:



Trail restroom: location TBD	Ward	Begin Design	Begin Construction
	TBD	2024	2024
Description: Trail side restroom along newly developed trails.	Eligible for Percent for Arts?		No
Likely Hominy Trail, but TBD.	Current Funding Request:		\$100,000
	Total Appropriated:		\$0
	Total City Project Cost:		\$100,000
	Est. Project Balance: 10/	01/2014	\$0

Unfunded. Many new trails are being developed throughout the city. As citizens begin using the trails, there will be a need for additional restrooms. Locations to be determined.

Factors Effecting Timing/Completion of Project:

funding

Eligible Funding Sources:

Future Ballot Issue

FY	Eligible Funding Sources	Amount
2024	Unfunded	\$100,000
		\$100,000

Master Plan:



Parks and Recreation 10+ Year Projects

	Project Name	Ward
Р	arks Projects	
1	Armory Sports Center Improvements - Gym [ID: 298]	1
2	Community Gardens & Greenhouse [ID: 1686]	TBD
3	Cosmo-Bethel: Trail, Shelter & Lake Improvements [ID: 1684]	5
4	LAN Golf Course Tee Improvements [ID: 324]	2
5	LOW Golf Course Tee Improvements [ID: 323]	Outside city limits
6	Philips/Gans: Ice Skating Facility - Indoor [ID: 303]	TBD
7	Philips/Gans: Ice Skating Facility - Outdoor [ID: 304]	TBD
8	Philips/Gans: Park Development Phase III [ID: 1823]	6
9	Recreation Center [ID: 1270]	City Wide
10	Snythetic Turf-Athletic Fields-Special Event [ID: 1186]	TBD
11	Stephens Lake Park: Amphitheater Phase II Imprv [ID: 1649]	3
12	Twin Lakes Rec Area: Sprayground & Slide [ID: 1634]	4
G	reenbelt/Trails	
13	Bear Cr Tr-Proctor Dr Connection C00389 [ID: 1107]	2
14	Bear Cr Trail: BoCo Fair to Norma Smith Park [ID: 1293]	3
15	Bear Crk Trail North: Atkins to Oakland Church Rd [ID: 1286]	3
16	Blue Ridge Connector phase 2 [ID: 1700]	2
17	Bonne Femme Trail ph 1: RBSP to High Pt. Lane [ID: 1709]	5
18	Bonne Femme Trail ph 2: High Pt to Woodie Proctor [ID: 1710]	5
19	Bonne Femme Trail ph 3: Woodie Proctor-Katy Trail [ID: 1711]	5
20	Clear Creek Trail ph 2: Rock Quarry Rd. to RBSP [ID: 1650]	6
21	Clear Crk Trail ph 1: Nifong pk. to Rock Quarry Rd [ID: 1289]	6
22	Co. House Tr Ph. 2 East:Stadium-Cowan [ID: 431]	4
23	Co. House Trail ph. 2 West: Stadium to Rollins Rd. [ID: 1704]	4
24	COLT RR phase 4: Brown Sta Park to Heller Rd. [ID: 1701]	3
25	COLT RR Trail Ph 2: Vandiver to Hwy 63 [ID: 1297]	3
26	COLT RR Trail ph 3: Hwy 63 to Brown Sta. Park [ID: 1653]	3
27	Cosmo-Bethel Connector:Bethel Pk to S. Prov. Trail [ID: 1703]	5
28	Cow Branch/Bear Cr: Blackfoot to Providence Rd [ID: 434]	2
29	Gans Creek Trail ph 1: GCRA to Rolling Hills Rd [ID: 1288]	6
30	Gans Creek Trail ph 2: Rolling Hills Rd to Olivet [ID: 1708]	6
31	Harmony Cr Trail: Smithton Connector [ID: 436]	2
32	Harmony Creek Trail: Strawn Road to CCRA [ID: 1272]	1,2
33	Hinkson Cr Trail NE: Mexico Grvl to Rogers Rd [ID: 1287]	3
34	Hinkson Creek Connector to Rice Rd. [ID: 1707]	3
35	Hominy Brnch Trail Ph 3:Clark Ln-Rice Rd [ID: 386]	3
36	Hominy Creek Trail: Molly Ln to Mexico Gravel [ID: 1705]	3
37	Hominy to Battle HS Connector: Molly Ln to Battle [ID: 1706]	3
38	Mill Creek Trail ph 1: MKT to Scott Blvd. [ID: 1291]	5
39 40	Mill Creek Trail ph 2: Scott Blvd to Co KK [ID: 1712]	5
40	Mill Creek Trail ph 3: Co Rd KK to Nifong [ID: 1713]	5 3
41	North Fork of Grindstone Connector to Olivet Rd. [ID: 1295]	
42 43	North Fork of Grindstone: Eastport to Battle HS [ID: 1702] Parkside Drive Connector (Cosmo Park) [ID: 1699]	3 2
43 44	Perche Cr Trail Ph 4: Blackfoot Rd. to Route E [ID: 451]	2
44 45	Perche Creek Trail ph 5: Route E to I-70 [ID: 1665]	2
45 46	Philips Lake Connector: Nifong to GCRA [ID: 1300]	6
47	Proctor Park Connector to Bear Creek Trail [ID: 1715]	2
48	Rock Bridge SP North Tr: GCRA to RB Elem [ID: 1290]	6
49	S. Fork Grindstone Cr: Confluence-Rolling Hills Rd [ID: 435]	6
.0		v

Parks and Recreation 10+ Year Projects

Project Name		Ward
G	reenbelt/Trails	
50	Seven Oaks Connector: Rolling Rck to Seven Oaks [ID: 1294]	6
51	Starke Lane Connector [ID: 1662]	3
52	Thornbrook Connector to Mill Creek Trail [ID: 1714]	5

52 Projects

Public Safety Capital Projects

Planning

Long term capital planning for Public Safety needs include capital projects for fire stations, major fire equipment, police facilities, Joint Communications Operations Center facility, and an Emergency Operations Center (EOC) facility.

Columbia Fire Department utilizes a fire station location master plan and a vehicle replacement master plan to assist in identifying capital improvement projects. Projects are identified and selected using a cost-benefit analysis. Consideration in the analysis is given to, but not limited to, concerns such as response times, loss prevention, current response trends, and apparatus requirements. Staff presents cost – benefit analysis reports to Mayor and Council for policy decisions and direction. The proposed replacement schedule will allow the City to get closer to its ultimate goal of having major apparatus on a replacement schedule that includes 8 years on the front line and 4 years in reserve.

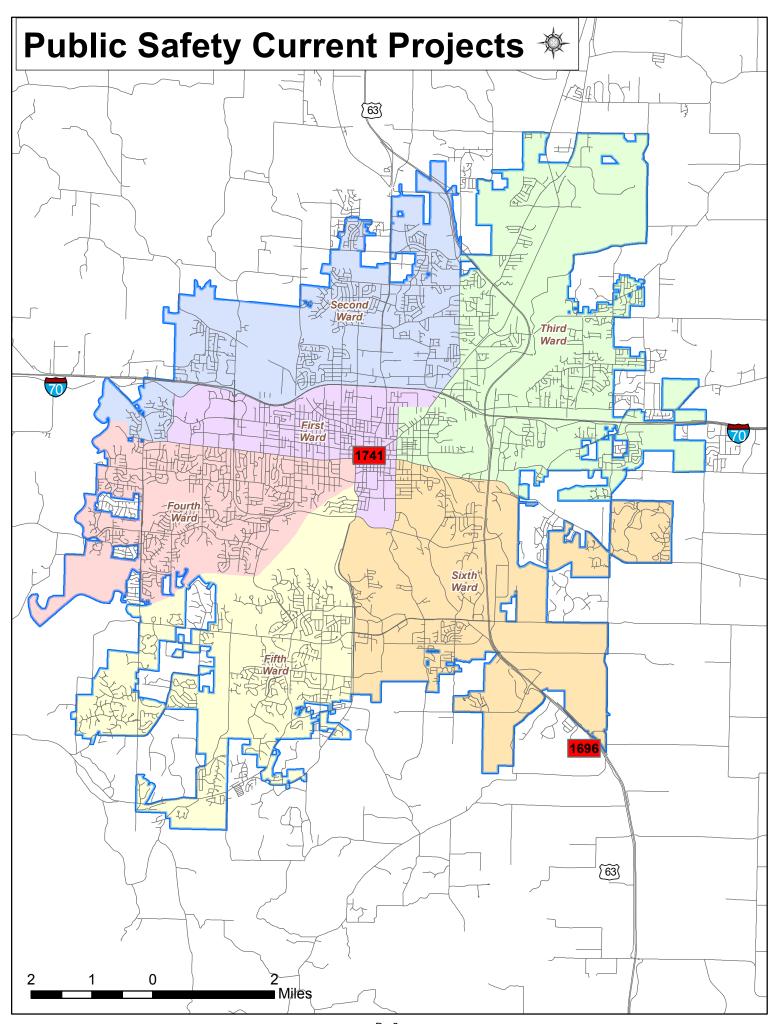
Since most of the vehicles and equipment in the Police Department is included in the annual operating budget, the primary long term capital need is for facilities. Recently the city hired a consultant to do a needs assessment for the current and future police facilities. During that process, it was determined that there is a significant need for larger and improved police facilities. Facilities have been included in the 1-2 year, 3-5 year and 6-10 year plan.

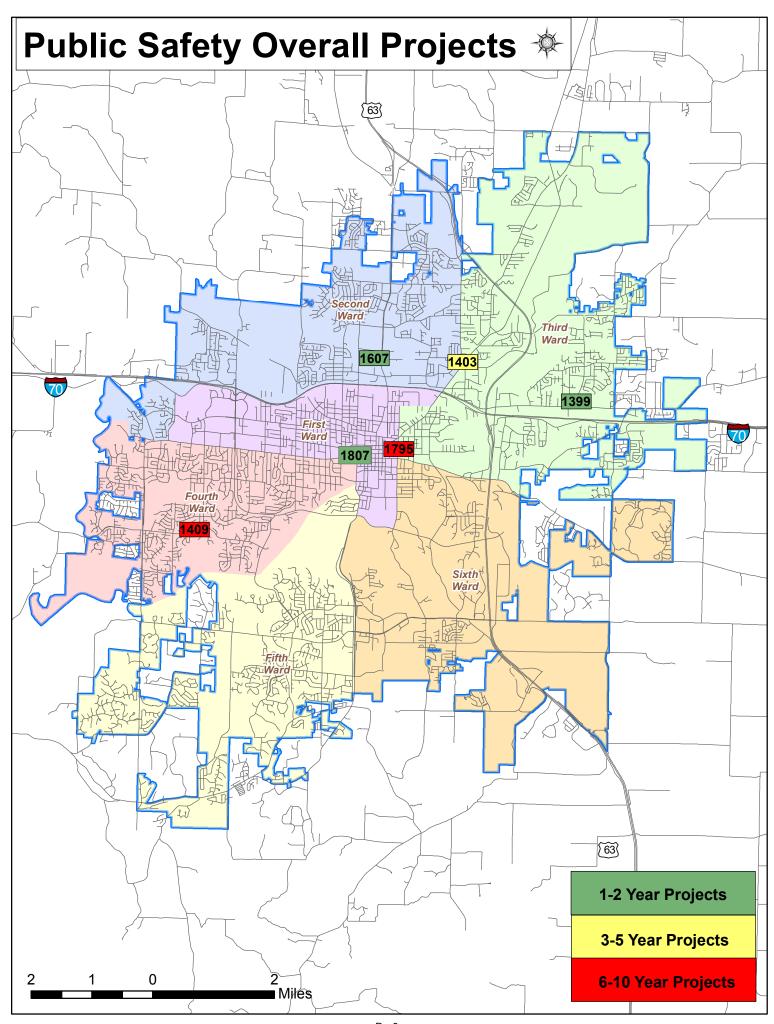
Public Safety Joint Communications was established in 1977 and combines dispatching for the public safety agencies in Boone County, including fire, police and emergency services (ambulances). All 9-1-1 calls in Boone County are answered by trained Emergency Telecommunicators as well as non-emergency calls coming into the Operations Center. In April 2013, citizens of Boone County and the City of Columbia passed a % cent sales tax that would help fund the construction of a new PSJC facility as well as future operating and capital expenses. The new tax will begin to pay for the total operating costs of the operation beginning January 1, 2014. The City of Columbia and Boone County are working toward a full transition of the PSJC operations to the County effective January, 2015 or whenever the new facility has been completed. Future capital projects will be included in the County's budget.

Funding

The city utilizes primarily local funding sources to meet its capital improvement needs for public safety; however grant funds are utilized whenever possible.

Sales taxes from the Capital Improvement Sales Tax make up a substantial amount of funding for the public safety. In 1991, 1995, 1999 and 2005, Columbia voters extended the ¼ Cent Capital Improvement Sales Tax ballot issues that included listings of specific projects to be funded with this tax. The current tax expires in December 2015. A limited amount of funding is provided by the allocation of the city's general sales tax to capital needs. Currently 4.1% of the general sales tax is allocated to the capital plan. This amount has varied over the years as operational needs continue to grow.





	Public Safety CIP Projects						
	Project Name	Status	Ward	Begin Construc- tion	Total Appro- priated	Funding Still Needed	Unfunded/ Future Ballot Amount
	Annual						
	PSJC						
1	Additional Outdoor Warning Sirens C00464 [ID: 1301] Police/Fire ProQA Priority Dispatch System C00425 [ID: 509]	On-going On-going	Citywide	2009	\$30,000 \$130,000		
	Fire						
3	Fire Apparatus Equipment C00195 [ID: 490]	On-going	Citywide	2007	\$480,906		
	3 Projects				\$640,906	\$0	\$0
	Project Name	Status	Ward	Begin Construc- tion	Total Project Cost	Funding Still Needed	Unfunded/ Future Ballot Amount
	Current						
	Current						
	Police						
1 2 3	CPD Property Room Upgrade-C00567 [ID: 1741] CPD Training Center Renovations-C00566 [ID: 1696] Records Management System C00498 [ID: 1307]	Proposed Proposed Preliminary Design	1 Outside City	2014 2014 2014	\$70,377 \$75,000 \$2,500,000	\$750,000	
	Fire						
4 5 6 7	Fire Station Sites C40173 [ID: 482] Rpl. 2001 Pumper (12 Years Old) C00529 [ID: 478] Rpl. 2002 Pumper (13 Years Old)-C00564 [ID: 480] Rpl. Rescue Squad 2003-C00565 [ID: 481]	Proposed Ready to Close Final Design Bid	Citywide Citywide Citywide Citywide	2013 2014 2014	\$2,014,000 \$868,000 \$912,000 \$630,000	\$1,007,000	\$600,000
	7 Projects				\$7,069,377	\$1,757,000	\$600,000
	1-2 Years						
1	Police 24 hour Info-Center/2nd Flr Renovation [ID: 1807]	Proposed	1	2016	\$125,000	\$125,000	
	Police Precinct/Substation - (Mun Serv Center N) [ID: 1336]	Preliminary Design	TBD		\$4,000,000	\$4,000,000	\$4,000,000
	Fire						
3 4 5 6	ADA Compliance - Fire Facilities C00482 [ID: 1425] Replace 2001 Quint (15 years old) [ID: 1398] Replace Front Line Pumper - C00582 [ID: 1860] Replace/Remodel Fire Station 5 [ID: 1399]	Proposed Proposed Proposed Proposed	3		\$35,500 \$900,000 \$775,000 \$2,500,000	\$35,500 \$900,000 \$299,000 \$2,500,000	\$35,500 \$900,000 \$299,000 \$2,500,000 \$900,000
7 8	Rpl. 2001 Quint (15 Years Old) [ID: 501] Training Academy Repairs [ID: 1607]	Proposed Proposed	2	2016 2016	\$900,000 \$500,000	\$900,000 \$500,000	\$500,000
	8 Projects				\$9,735,500	\$9,259,500	\$9,134,500
	0.57						
4	3-5 Years	Duamas		0040	# 000 000	# 000 000	<u> </u>
1 2	Replace 1996 Bomb Squad [ID: 1405] Replace 1999 Foam Truck [ID: 1401]	Proposed Proposed		2019 2017	\$800,000 \$600,000	\$800,000 \$600,000	\$800,000 \$600,000
3 4	Replace 2003 Quint (13 years old) [ID: 1400] Replace 2004 Quint (14 years old) [ID: 1402]	Proposed Proposed		2017 2018	\$950,000 \$1,000,000	\$950,000 \$1,000,000	\$950,000 \$1,000,000
5	Replace/Remodel Fire Station 4 [ID: 1403]	Proposed		2018	\$2,500,000	\$2,500,000	\$2,500,000
6	Rpl. 2001 Ladder Truck (16 Years Old) [ID: 500]	Proposed		2019	\$1,300,000	\$1,300,000	\$1,300,000

Public Safety CIP Projects						
Project Name	Status	Ward	Begin Construc- tion	Total Project Cost	Funding Still Needed	Unfunded/ Future Ballo Amount
6-10 Years						

	6-10 Years						
	Police						
1	Police Headquarters Building [ID: 1192]	Proposed	1	2020	\$3,000,000	\$3,000,000	\$3,000,000
	Fire						
2	Remodel Admin. & Meeting/Conf. Room [ID: 1795]	Proposed	1	2020	\$1,500,000	\$1,500,000	\$1,500,000
3	Replace 2006 Quint (14 years old) [ID: 1407]	Proposed		2020	\$1,100,000	\$1,100,000	\$1,100,000
4	Replace 2006 Quint (15 years old) [ID: 1408]	Proposed		2021	\$1,150,000	\$1,150,000	\$1,150,000
5	Replace 2009 Quint (10 years old) [ID: 1404]	Proposed		2024	\$1,250,000	\$1,250,000	\$1,250,000
6	Replace 2009 Quint (11 years old) [ID: 1406]	Proposed		2023	\$1,200,000	\$1,200,000	\$1,200,000
7	Replace 2010 Quint [ID: 1801]	Proposed		2024	\$1,153,000	\$1,153,000	\$1,153,000
8	Replace/Remodel Fire Station 6 [ID: 1409]	Proposed	4	2022	\$3,000,000	\$3,000,000	\$3,000,000
	8 Projects				\$13,353,000	\$13,353,000	\$13,353,000
	32 Total Projects				\$37,948,783	\$31,519,500	\$30,237,500

24 hour Info-Center/2nd FIr Renovation	

Description:

Create a 24 hour Info-Center: Renovate PSJC space

Ward	Begin Design	Begin Construction
1	2015	2016
Eligible for Percent for A	rts?	No
Current Funding Request:		\$125,000
Total Appropriated:		\$0
Total City Project Cost:		\$125,000
Est. Project Balance: 10/	01/2014	\$0

Current Status:

10/1/14: Unfunded at this time. Info-Center will be required at the point when PSJC moves to their new building. Budget is just an estimate, need architect to get more solid numbers.


Factors Effecting Timing/Completion of Project:

funding

Eligible Funding Sources:

Gen Fd/PI

FY	Eligible Funding Sources	Amount
2016	Gen Fd/PI	\$125,000
		\$125.000



Police Precinct/Substation - (Mun Serv
Center N)

Description:

Construction of 2nd Facility in NE Columbia.

(This number does NOT include land cost)

Ward	Begin Design	Begin Construction
TBD	2016	2016
Eligible for Percent for A	Arts?	No
Current Funding Reques	st:	\$4,000,000
Total Appropriated:		\$0
Total City Project Cost:		\$4,000,000
Est. Project Balance: 10	/01/2014	\$0

Current Status:

10/1/14:Project remains unfunded at this time. Budget numbers updated for inflation per needs assessment study timeline recommendations.

Factors Effecting Timing/Completion of Project:

funding

Eligible Funding Sources:

Future Ballot

FY	Eligible Funding Sources	Amount
2016	Future Ballot	\$4,000,000
		\$4,000,000



\$0

Est. Project Balance: 10/01/2014

ADA Compliance - Fire Facilities C00482		Begin Design	Begin Construction	
		2015	2016	
Description: Bring Fire Stations 4,5,6 and Fire Training Classroom	Eligible for Percent for Arts?		No	
up to ADA compliance. May need to move funds to operations if costs are less than \$5,000 per item.	Current Funding Request:		\$35,500	
operations if costs are less than \$5,000 per item.	Total Appropriated:		\$0	
	Total City Project Cost:		\$35,500	

Current Status:

10/1/14: Have completed minor tasks including new parking stripes and signage; adjusting pressure on door openers. Bathroom remodeling projects will need CIP funding.

Factors Effecting Timing/Completion of Project:

Eligible Funding Sources:	FY	Eligible Funding Sources	Amount
	2016	Unfunded	\$35,500
			\$35,500
Master Plan:			



Replace 2001 Quint (15 years old)	Ward	Begin Design	Begin Construction
		2015	2016
Description: Replace 2001 Quint (13 years old)	Eligible for Percent for Ar Current Funding Request		No \$900,000
	Total Appropriated:		\$0
	Total City Project Cost:		\$900,000
	Est. Project Balance: 10/0	1/2014	\$0

10/1/14: Future project. Funding needed.

Factors Effecting Timing/Completion of Project:

funding

Eliaible	Funding	Sources:
----------	----------------	----------

Future Ballot

FY	Eligible Funding Sources	Amount
2016	Future Ballot	\$900,000
		\$900,000



Replace Front Line Pumper - C00582	Ward	Begin Design	Begin Construction
		2015	2016
Description: Replacement of Quint 4 Fire	Eligible for Percent for Ar	ts?	No
	Current Funding Request	:	\$299,000
	Total Appropriated:		\$476,000
	Total City Project Cost:		\$775,000
	Est. Project Balance: 10/0	1/2014	\$476,000

Insurance Reimbursement \$476,000 Remainder unfunded

Factors Effecting Timing/Completion of Project:

Eligible Funding Sources:

Insurance Reimbursement - \$476,000

M	as	ter	PI	lan	

FY	Eligible Funding Sources	Amount
2015	Insurance Reimb	\$476,000
2016	Unfunded	\$299,000
		\$775,000



Replace/Remodel Fire Station 5	Ward	Begin Design	Begin Construction
	3	2015	2016
Description: Replace Fire Station 5	Eligible for Percent for A		Yes \$2,500,000
	Total Appropriated:		\$0
	Total City Project Cost:		\$2,500,000
	Est. Project Balance: 10	/01/2014	\$0

10/1/14: Future project. Funding needed.

Factors Effecting Timing/Completion of Project:

funding

Eligible Funding Sources:

Future Ballot

FY	Eligible Funding Sources	Amount
2016	Unfunded	\$2,500,000
		\$2,500,000



Rpl. 2001 Quint (15 Years Old)	Ward	Begin Design	Begin Construction
		2015	2016
Description: Rpl. 2001 Quintr (15 Years Old)	Eligible for Percent for Ar Current Funding Request		No \$900,000
	Total Appropriated:		\$0
	Total City Project Cost:		\$900,000
	Est. Project Balance: 10/0	1/2014	\$0

10/1/14. Future project. Funding needed.

Factors Effecting Timing/Completion of Project:

funding

Eligible Funding S	ources:
--------------------	---------

Future Ballot

FY	Eligible Funding Sources	Amount
2016	Future Ballot	\$900,000
		\$900,000



Training Academy Repairs	Ward	Begin Design	Begin Construction
	2	2016	2016
Description: Burning Building - Rehab & Repair Drill Tower - Evaluate and Rehab	Eligible for Percent f		No \$500,000
Tarmac - Resurfaced Academy Building - Remodel/Replace	Total Appropriated:	•	\$0
,	Total City Project Co	ost:	\$500,000
	Est. Project Balance	Est. Project Balance: 10/01/2014	

10/1/14- Concept, no detailed planning. Funding needed.

Factors Effecting Timing/Completion of Project:

funding

Eligible Funding Sources:

Future Ballot

FY	Eligible Funding Sources	Amount
2016	Future Ballot	\$500,000
		\$500,000



Replace 1996 Bomb Squad	Ward	Begin Design	Begin Construction
		2018	2019
Description: Replace 1996 Bomb Squad	Eligible for Percent for Ar Current Funding Request		No \$800,000
	Total Appropriated:		\$0
	Total City Project Cost:		\$800,000
	Est. Project Balance: 10/0	1/2014	\$0

Future project

Factors Effecting Timing/Completion of Project:

funding

Eligible Funding S	ources:
--------------------	---------

Future Ballot

FY	Eligible Funding Sources	Amount
2018	Unfunded	\$800,000
		\$800,000



Replace 1999 Foam Truck	Ward	Begin Design	Begin Construction
		2016	2017
Description: Replace 1999 Foam Truck	Eligible for Percent for Ar		No
	Current Funding Request	:	\$600,000
	Total Appropriated:		\$0
	Total City Project Cost:		\$600,000
	Est. Project Balance: 10/0	1/2014	\$0

Future project

Factors Effecting Timing/Completion of Project:

funding

Eligible	Funding	Sources:

Future Ballot

FY Eligible Funding Sources Amount
2017 Unfunded \$600,000
\$600,000

3-5 Years



Replace 2003 Quint (13 years old)	Ward	Begin Design	Begin Construction
		2016	2017
Description: Replace 2003 Quint (13 years old)	Eligible for Percent for Ar		No topo coo
	Total Appropriated:	•	\$950,000 \$0
	Total City Project Cost:		\$950,000
	Est. Project Balance: 10/0	1/2014	\$0

Future project

Factors Effecting Timing/Completion of Project:

funding

Eliaible	Funding	Sources:
----------	----------------	----------

Future Ballot

FY Eligible Funding Sources Amount
2017 Future Ballot \$950,000
\$950,000



Replace 2004 Quint (14 years old)	Ward	Begin Design	Begin Construction
		2017	2018
Description: Replace 2004 Quint (14 years old)	Eligible for Percent for Ar		No \$1,000,000
	Total Appropriated:		\$0
	Total City Project Cost:		\$1,000,000
	Est. Project Balance: 10/0	1/2014	\$0

Future project

Factors Effecting Timing/Completion of Project:

funding

Eligible Funding Sources:

Future Ballot

 FY
 Eligible Funding Sources
 Amount

 2018
 Future Ballot
 \$1,000,000

 \$1,000,000
 \$1,000,000



Replace/Remodel Fire Station 4	Ward	Begin Design	Begin Construction
		2016	2018
Description: Replace Fire Station 4	Eligible for Percent for Ar Current Funding Request		Yes \$2,500,000
	Total Appropriated:		\$0
	Total City Project Cost:		\$2,500,000
	Est. Project Balance: 10/0	1/2014	\$0

Future project

Factors Effecting Timing/Completion of Project:

funding

Eligible Funding Sources:

Future Ballot

FY	Eligible Funding Sources	Amount
2018	Unfunded	\$2,500,000
		\$2,500,000



Rpl. 2001 Ladder Truck (16 Years Old)	Ward	Begin Design	Begin Construction
		2018	2019
Description: Rpl. 2001 Ladder Truck (16 Years Old)	Eligible for Percent for Ar Current Funding Request		No \$1,300,000
	Total Appropriated:		\$0
	Total City Project Cost:		\$1,300,000
	Est. Project Balance: 10/0	1/2014	\$0

Future project

Factors Effecting Timing/Completion of Project:

funding

Eligible Funding Sources:

future Ballot

FY	Eligible Funding Sources	Amount
2019	Future Ballot	\$1,300,000
		\$1,300,000



Police Headquarters Building	Ward	Begin Design	Begin Construction
	1	2020	2020
Description: Construction/Renovation of downtown Police	Eligible for Percent for A	arts?	No
Headquarters (at site of current Police Building)	Current Funding Request:		\$3,000,000
	Total Appropriated:		\$0
	Total City Project Cost:		\$3,000,000
	Est. Project Balance: 10/	01/2014	\$0

2/6/14: Per April 2013 ballot results - PSJC will not need to be included in this project. Project remains unfunded at this time. Budget numbers updated for inflation per needs assessment study timeline recommendations. Need decision on renovation vs complete rebuild, as budget numbers will change significantly. The budget provided here is for the renovation not complete rebuild.

Factors Effecting Timing/Completion of Project:

Eligible Funding Sources:	FY	Eligible Funding Sources	Amount
	2020	Unfunded	\$3,000,000
			\$3,000,000
Master Plan:			



Remodel Admin. & Meeting/Conf. Room	Ward	Begin Design	Begin Construction
	1	2020	2020
Description: Remodel Admin. & Meeting/Conf. Room	Eligible for Percent for Arts? Current Funding Request:		No \$1,500,000
	Total Appropriated:		\$0
	Total City Project Cost:		\$1,500,000
	Est. Project Balance: 10/0	01/2014	\$0

Future project

Factors Effecting Timing/Completion of Project:

funding

Eligible Fun	dina S	Sour	ces:
--------------	--------	------	------

Future Ballot

FY	Eligible Funding Sources	Amount
2020	Unfunded	\$1,500,000
		\$1,500,000



Replace 2006 Quint (14 years old)	Ward	Begin Design	Begin Construction
		2019	2020
Description: Replace 2006 Quint (14 years old)	Eligible for Percent for Ar Current Funding Request		No \$1,100,000
	Total Appropriated:		\$0
	Total City Project Cost:		\$1,100,000
	Est. Project Balance: 10/0	1/2014	\$0

Future project

Factors Effecting Timing/Completion of Project:

funding

Eligible Funding S	ources:
--------------------	---------

Future ballot

FY	Eligible Funding Sources	Amount
2020	Future Ballot	\$1,100,000
		\$1,100,000



Replace 2006 Quint (15 years old)	Ward	Begin Design	Begin Construction
		2020	2021
Description: Replace 2006 Quint (15 years old)	Eligible for Percent for Ar Current Funding Request		No \$1,150,000
	Total Appropriated:		\$0
	Total City Project Cost:		\$1,150,000
	Est. Project Balance: 10/0	1/2014	\$0

Unfunded

Factors Effecting Timing/Completion of Project:

Eligible Funding Sources:

Future ballot

FY Eligible Funding Sources Amount

2021 Future Ballot \$1,150,000
\$1,150,000



Replace 2009 Quint (10 years old)	Ward	Begin Design	Begin Construction
		2023	2024
Description: Replace 2009 Quint (10 years old)	Eligible for Percent for Ar Current Funding Request		No \$1,250,000
	Total Appropriated:		\$0
	Total City Project Cost:		\$1,250,000
	Est. Project Balance: 10/0	1/2014	\$0

10-24-13: Future unfunded project

Factors Effecting Timing/Completion of Project:

funding

Eligible Funding S	ources:
--------------------	---------

future ballot

FY	Eligible Funding Sources	Amount
2024	Future Ballot	\$1,250,000
		\$1,250,000



Replace 2009 Quint (11 years old)	Ward	Begin Design	Begin Construction
		2022	2023
Description: Replace 2009 Quint (11 years old)	Eligible for Percent for Arts? Current Funding Request:		No \$1,200,000
	Total Appropriated:		\$0
	Total City Project Cost:		\$1,200,000
	Est. Project Balance: 10/0	1/2014	\$0

Future project

Factors Effecting Timing/Completion of Project:

funding

Eligible Funding Sources:

Future ballot

FY	Eligible Funding Sources	Amount
2023	Unfunded	\$1,200,000
		\$1,200,000



Replace 2010 Quint	Ward	Begin Design	Begin Construction
		2023	2024
Description: Replace 2010 Quint	Eligible for Percent for Arts? Current Funding Request:		No \$1,153,000
	Total Appropriated:		\$0
	Total City Project Cost:		\$1,153,000
	Est. Project Balance: 10/0	1/2014	\$0

Future project

Factors Effecting Timing/Completion of Project:

funding

Eligible Funding Sources:

Future Ballot

FY	Eligible Funding Sources	Amount
2024	Unfunded	\$1,153,000
		\$1,153,000



Replace/Remodel Fire Station 6	Ward	Begin Design	Begin Construction
	4	2021	2022
Description: Replace Fire Station 6	Eligible for Percent for Arts? Current Funding Request:		Yes \$3,000,000
	Total Appropriated:		\$0
	Total City Project Cost:		\$3,000,000
	Est. Project Balance: 10/0	1/2014	\$0

Future project

Factors Effecting Timing/Completion of Project:

funding

Eligible Funding Sources:

Future ballot

FY	Eligible Funding Sources	Amount
2022	Unfunded	\$3,000,000
		\$3,000,000



Public Safety 10+ Year Projects

Project Name Ward

Police

1 Police Precinct/Substation - (Mun Serv Center S) [ID: 1727]

Fire

2 Additional Fire Station #10 (Mun Serv Center S) [ID: 475] Unknown

Citywide

- 3 Additional Fire Station #11 [ID: 1799]
- 4 Additional Pumper for New Station [ID: 476]
- 5 New Quint for additional station [ID: 1800]
- 6 Replace 1993 Bus [ID: 1411]
- 7 Replace 2003 Ladder Truck (19 years old) [ID: 1412]
- 8 Replace 2008 Air Truck (15 years old) [ID: 1413]
- 9 Replace 2009 Quint (13 years old) [ID: 1410]
- 10 Replace 2009 Squad [ID: 1414]
- 11 Replace 2011 HazMat Squad (14 years old) [ID: 1415]
- 12 Replace 2012 Ladder [ID: 1804]
- 12 Projects

General Government Capital Projects

Planning

Long term capital planning for General Government needs includes capital projects for public facilities and other community-related capital projects the City chooses to support.

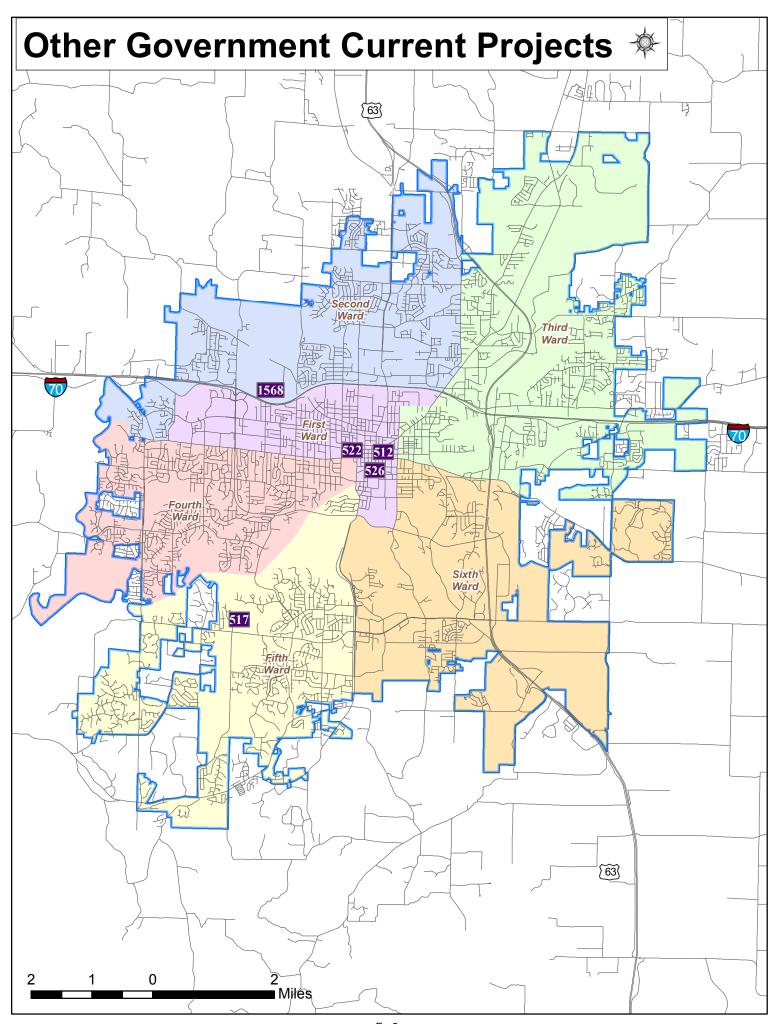
Examples include community-based capital projects in the City's central business area. The City has worked closely with Special Business District and other groups to provide funding for improvements to the central business area of the City.

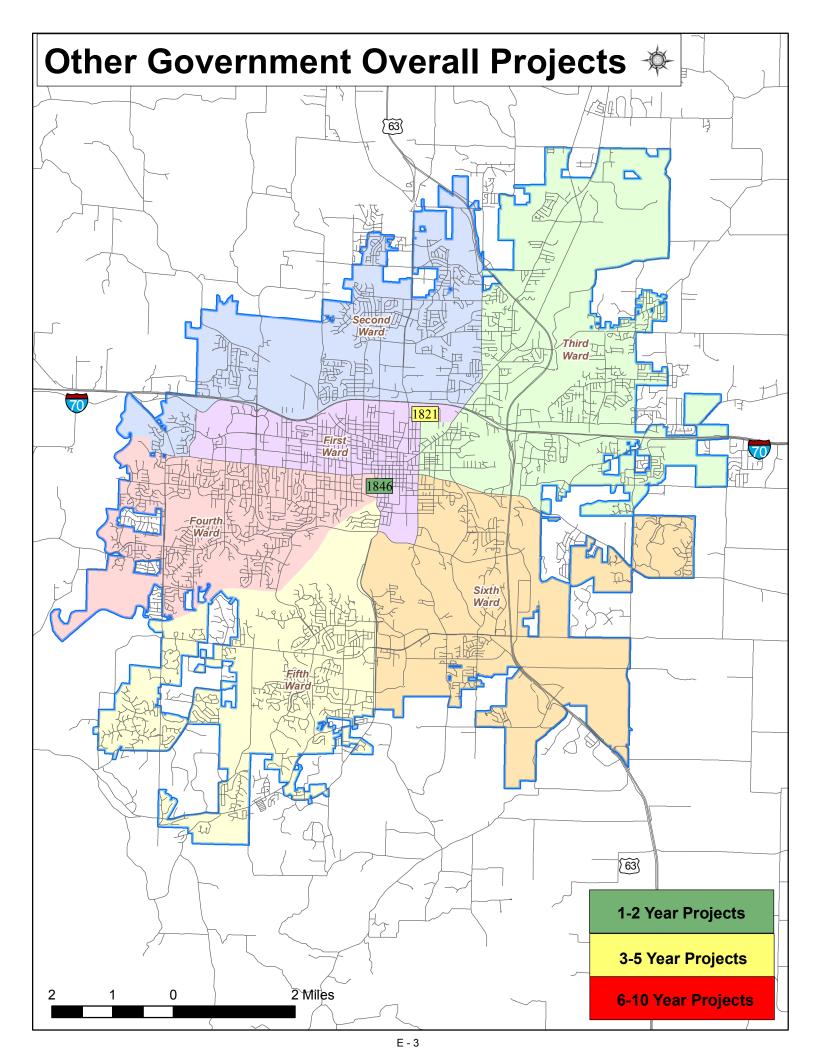
Capital contingency funds are also budgeted in this section.

Funding

The City primarily uses local funding sources to meet its capital improvement needs for General Government projects. However grant funds are utilized whenever possible.

A limited amount of funding is provided by allocating 4.1% of the City's 1% General Revenue sales tax to capital needs. This allocation percentage has varied over the years as operational needs continue to grow. Also, the City continues to transfer \$700,000 annually from General Fund property taxes to support public building projects until the special obligation bond is fully paid.





Other General Government Cli	P Pro	iects
------------------------------	-------	-------

	Project Name	Status	Ward	Begin Construc tion	Total - Appro- priated	Funding Still Needed	Unfunded/ Future Ballot Amount
	Annual						
	Adopt A Spot C00100 [ID: 7] Annual - Contingency C40138 [ID: 518] Annual - Downtown Special Projects C00140 [ID: 519] Grissum Fuel Site upgrades C72001 [ID: 527] Pub Bldgs Major Maintenance/Renovation C00021 [ID: 514]	On-going On-going On-going On-going On-going	Citywide 1	2009 2008	\$97,500 \$1,053,296 \$516,261 \$536,060 \$1,038,539	\$100,000 \$100,000	\$80,000
	5 Projects				\$3,241,656	\$200,000	\$80,000
	Project Name	Status	Ward	Begin Construc	Total - Project Cost	Funding Still Needed	Unfunded/ Future Ballot Amount
	Current						
1 2 3	Blind Boone Home C00123 [ID: 522] Disabilities Commission Projects [ID: 1730] Disaster Recovery Facility C00538 [ID: 1736]	Preliminary Design Proposed Proposed	1	2010 2013 2014	\$800,875 \$42,000 \$240,000	\$110,000	
	Eighth St. Plan Avenue of the Columns C00126 [ID: 526] Enterprise Resource Group Software COFERS- C00476 [ID: 138 Land Grissum Expansion - C00369 [ID: 1148]	Proposed	1	2012 2012 2008	\$2,633,348 \$8,830,519 \$39,532	\$785,900	
7 8 9 10	Municipal Office Space Expansion C00099 [ID: 512] Preliminary Project Studies C40140 [ID: 535] Replace P&R Fleet Maintenance Building C72002 [ID: 1568] Satellite Ops - Location in SW Columbia C00077 [ID: 517]	Construction Preliminary Design Construction Proposed	1	2013 2009 2012 2012	\$24,277,429 \$117,158 \$1,028,437 \$155,000		
	Site: New Day/Room @ the Inn [ID: 1729] Transfer to GF for COFFERS Project Manager C00476 [ID: 156]	Proposed 7] Proposed		2013 2013	\$126,741 \$463,825	\$343,164	
	12 Projects				\$38,754,864	\$1,239,064	\$0
	1-2 Years						
1	Proximity Locks - C00599 [ID: 1858] Walton Building Capital Improvements C00587 [ID: 1846]	Proposed Proposed	1	2015 2015	\$150,000 \$120,000	\$80,000	
	2 Projects				\$270,000	\$80,000	\$0
	3-5 Years						
1	Grissum Building Renovations [ID: 1821]	Proposed		2018	\$5,500,000	\$5,500,000	\$5,500,000
	1 Projects				\$5,500,000	\$5,500,000	\$5,500,000
	20 Total Projects			;	\$47,766,520	\$7,019,064	\$5,580,000

Proximity Locks - C00599	Ward	Begin Design	Begin Construction
	1	2015	2015
Description: Upgrade the current proximity locks	Eligible for Percent for A	Arts?	No
opgrade the editerit preximity locks	Current Funding Reques	st:	\$0
	Total Appropriated:		\$150,000
	Total City Project Cost:		\$150,000
	Est. Project Balance: 10	/01/2014	\$150,000
Current Status: 10/1/14: Proposed			
Factors Effecting Timing/Completion of Project:			
Eligible Funding Sources:	FY Eligible Funding	Sources	Amount
Gen Fd/PI	2015 Gen Fd/PI		\$150,000 \$150,000
Master Plan:			\$130,000

Walton Building Capital Improvements C00587

Description:

Major capital improvements at the Walton Building including parking lot replacement and roof replacement

Ward	Begin Design	Begin Construction
	2015	2015
Eligible for Percent for A	rts?	No
Current Funding Reques	st:	\$80,000
Total Appropriated:		\$40,000
Total City Project Cost:		\$120,000
Est. Project Balance: 10/	01/2014	\$40,000

Current Status:

10/1/14: Proposed project with funding in place for parking lot replacement. Future year funding for major capital improvements such as roof replacement, etc.

Factors Effecting Timing/Completion of Project:

Eligible Funding Sources:	FY	Eligible Funding Sources	Amount
CVB funds	2015	CVB	\$40,000
	2016	CVB	\$30,000
	2017	CVB	\$30,000
Master Plan:	2018	CVB	\$20,000
Master Flam.			\$120,000



Grissum Building Renovations	Ward	Begin Design	Begin Construction
		2016	2018
Description: Renovate the Grissum Building. 2016 - Study 2017 - Design	Eligible for Percent for Ar Current Funding Request		No \$5,500,000
2018 - Construction	Total Appropriated:		\$0
	Total City Project Cost:		\$5,500,000
	Est. Project Balance: 10/0	1/2014	\$0

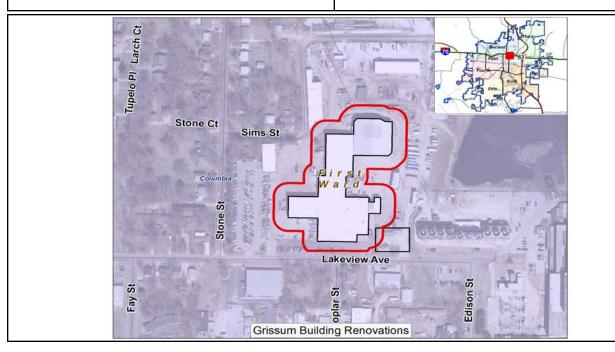
Current Status:

10/1/14: Proposed project

Factors Effecting Timing/Completion of Project:

Funding, Weather

Eligible Funding Sources:	FY	Eligible Funding Sources	Amount
Future Ballot	2016	Future FY 2015 Ballot	\$500,000
	2017	Future FY 2015 Ballot	\$500,000
	2018	Future FY 2015 Ballot	\$4,500,000
Master Plan:			\$5,500,000



This Page Intentionally Left Blank

Electric Capital Projects

Planning

The Capital Improvements Plan (CIP) Budget is updated annually. The CIP is a multi-year plan for capital expansion and replacement of aging facilities and infrastructure. As part of CIP preparation, the electric system is evaluated for adequacy and replacement requirements. The engineering staff of the electric utility develops recommendations for the CIP after consultation with the electric distribution and electric production staff. These recommendations then go through a review process that includes the Director of Water & Light, the City Manager, the Columbia Water & Light Advisory Board (a citizen advisory board), and finally the Columbia City Council.

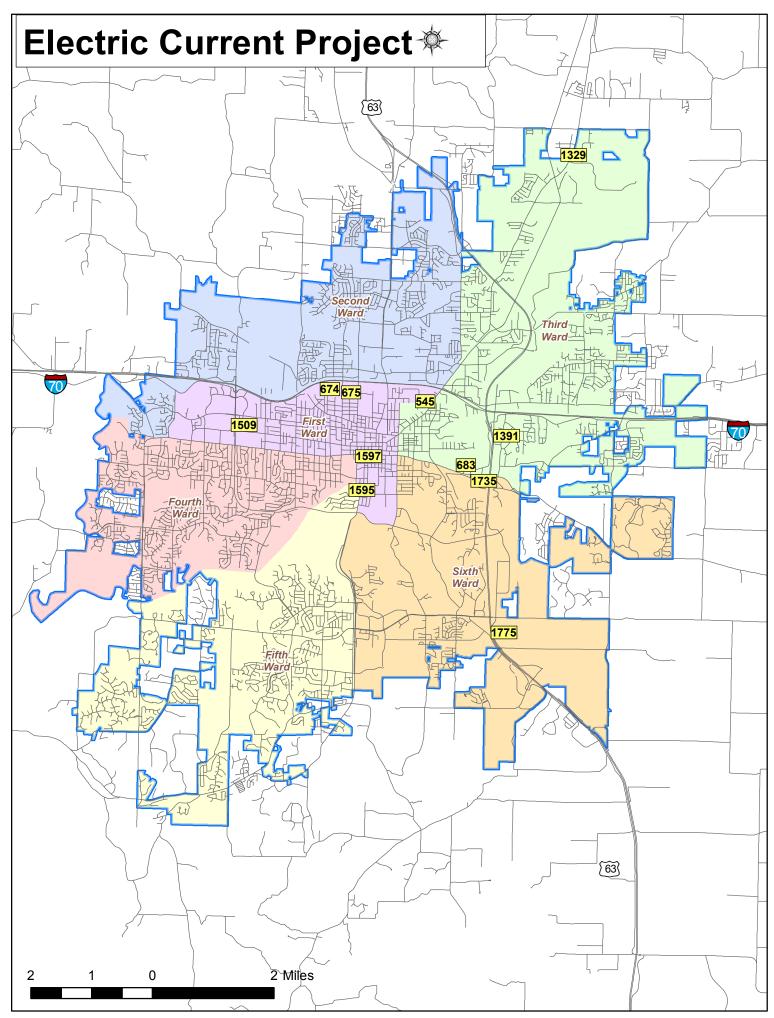
Various evaluation tools are utilized to make the recommendations outlined in the annual CIP. This includes evaluation of circuit loading after system peak; evaluation of customer growth patterns; communication with inter-connected systems; and, evaluation of the need to upgrade lower voltage lines and/or replace older lines due to a history of faults.

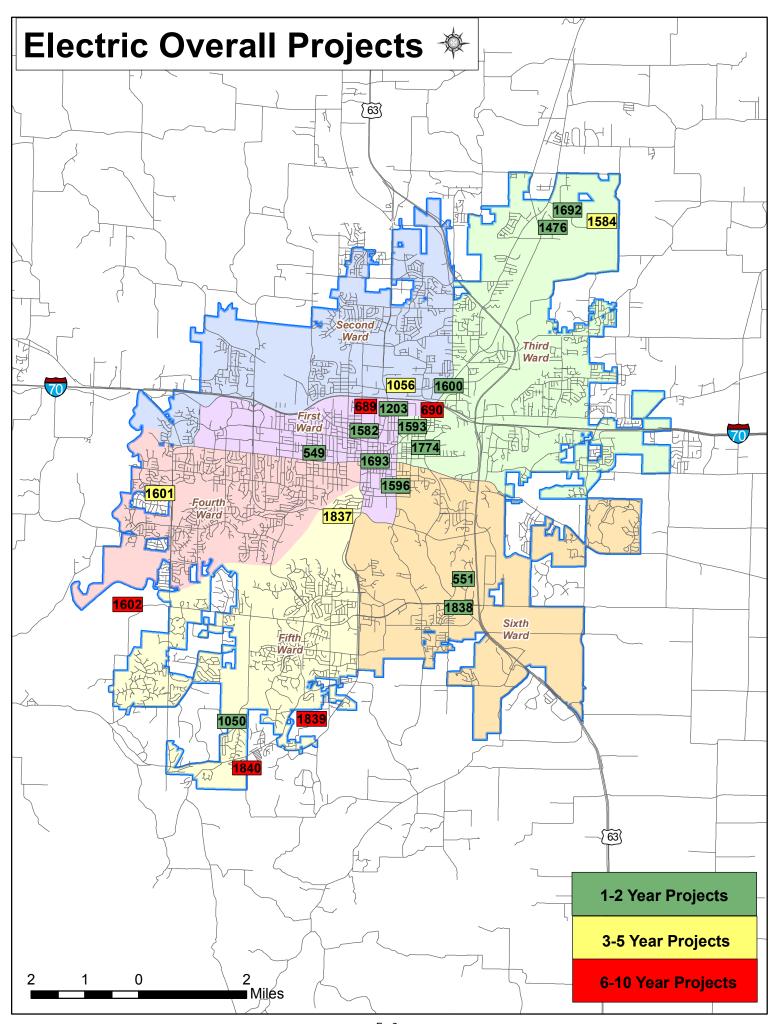
In addition, an active preventive maintenance program is in place that can identify problem areas that may require inclusion in the CIP. This includes:

- 1.) Formal monthly inspections of electric substations.
- 2.) Periodic oil testing of distribution transformers and other major equipment.
- 3.) Infra-red scans of electric substations every six months.
- 4.) Infra-red scans of transformers at large industrial customers annually.
- 5.) Eleven tree-trimming crews to maintain clearances on overhead lines.

Funding

Funding for the electric CIP program is a combination of revenue bonds and enterprise revenue. This will vary based on the size and timing of projects. The last multi-year revenue bond was passed by voters in 2006, and all funds were appropriated to projects in FY 2006 through FY 2010. A revenue bond was approved by voters in April 2011 for the purchase of the remaining 75% interest in the Columbia Energy Center. A new multi-year revenue bond is planned for April 2015. The majority of CIP funding requirements for FY 2015 are associated with the bond proposal and will depend on the outcome of the election. Funding for several annual projects will come from enterprise revenue.





Electric CIP Projects

	Project Name	Status	Ward	Begin Constru tion	Total c- Appro- priated	Funding Still Needed	Unfunded/ Future Ballot Amount
	Annual						
1 2	69 Kv System Relay Upgrade - EL0145 [ID: 984] Annual Bond Contingency - EL0009 [ID: 557]	On-going On-going	4,5,6	2014	\$763,815 \$9,552	\$1,500,000	\$6,300,000
3 4 5	Annual Commercial Expansion - EL0117 [ID: 556] Annual Distrib. Transformers & Capacitors-EL0021 [ID: 559] Annual Ent Rev Contingency - EL0003 [ID: 1359]	On-going On-going On-going	Citywide Citywide		\$10,240,000 \$18,710,081 \$1,430,884	\$600,000	\$6,600,000
6 7 8	Annual Fiber Optic Cable - EL0082 [ID: 560] Annual Load Management - EL0049 [ID: 561] Annual New Electric Connections - EL0053 [ID: 563]	On-going On-going On-going	Citywide Citywide Citywide		\$2,829,166 \$2,152,298 \$15,192,298	\$150,000	\$830,000
11	Annual Relocation of Distribution Lines EL0199 [ID: 1847] Annual Replace Circuit Breakers - EL0153 [ID: 1109] Annual Replacement of Existing Overhead - EL0118 [ID: 651]	On-going On-going On-going	System-Wide		\$350,000 \$1,000,000 \$4,553,000	\$250,000 \$350,000	\$800,000 \$1,000,000 \$3,450,000
13 14	Annual Replacement of Existing UG System EL0107 [ID: 562] Annual Residential Expansion - EL0116 [ID: 564] Annual Street Light Additions - EL0052 [ID: 565] Annual Substation Feeder Additions - EL0115 [ID: 566]	On-going On-going On-going On-going	Citywide Citywide Citywide Citywide		\$1,730,000 \$5,560,000 \$4,218,651 \$7,421,400	\$200,000 \$200,000 \$1,350,000	\$1,200,000 \$1,200,000 \$9,350,000
16 17 18	Annual Transmission System Replacement - EL0101 [ID: 567] Annual Underground Conversion - EL0027 [ID: 555] Mercury Vapor Streetlight Replacement - EL0182 [ID: 1599]	On-going On-going On-going	Citywide Citywide	2018	\$3,120,000 \$11,361,478 \$100,000	\$250,000 \$100,000	\$1,500,000 \$1,600,000 \$400,000
20	Metering Substation Distribution Feeders - EL0197 [ID: 1844] Replace Switchgear at Substations - EL0189 [ID: 1773] Substation Transformer Replacement - EL0192 [ID: 1776]	On-going On-going On-going	System	2014 2017	\$225,000 \$0 \$600,000	\$350,000 \$300,000	\$700,000 \$1,200,000
	21 Projects				\$91,567,623	\$5,600,000	\$36,130,000
				Begin Constru	Total c- Project	Funding Still	Unfunded/ Future Ballot
	Project Name	Status	Ward	tion	Cost	Needed	Amount
	Project Name Current	Status	Ward	tion	Cost	Needed	Amount
	Current 5th St. Undergrounding-Rollins to Turner - EL0178 [ID: 1595] BLoop 70 - Phase 4 Undrgrndg Garth-Prov - EL0127 [ID: 675] Business Loop 70 - Phase 3 Undergrounding - EL0126 [ID: 674] Distr. Center/Yard - Consoldtn & Expnsn EL0106 [ID: 545] Downtown Streetlights - EL0180 [ID: 1597] E.Broadway-Hinkson Creek-Brickton Dr.SLA EL0134 [ID: 683] Extend Grindstone Feeder 222 - EL0191 [ID: 1775] Extend Rebel Hill Feeder 212 - EL0188 [ID: 1735]	Construction Final Design Construction Bid Construction Construction Construction Construction Preliminary Design Construction Construction Construction Construction	Ward 1 1 1 1, 4, & 6 3 & 6 6 1, 3 & 6 1 3 3	2014 2014 2014 2014 2014 2012 2014 2014	\$800,000 \$870,000 \$706,648 \$1,000,000 \$500,000 \$800,000 \$1,400,000 \$800,000 \$500,000 \$70,000	Needed \$400,000	\$200,000
2 3 4 5 6 7 8 9	Current 5th St. Undergrounding-Rollins to Turner - EL0178 [ID: 1595] BLoop 70 - Phase 4 Undrgrndg Garth-Prov - EL0127 [ID: 675] Business Loop 70 - Phase 3 Undergrounding - EL0126 [ID: 674] Distr. Center/Yard - Consoldtn & Expnsn EL0106 [ID: 545] Downtown Streetlights - EL0180 [ID: 1597] E.Broadway-Hinkson Creek-Brickton Dr.SLA EL0134 [ID: 683] Extend Grindstone Feeder 222 - EL0191 [ID: 1775] Extend Rebel Hill Feeder 212 - EL0188 [ID: 1735] Photovoltaic Installations - EL0172 [ID: 1509] Reconductor 69kV line - Bolstad - Switzler-EL0163 [ID: 1329]	Construction Final Design Construction Bid Construction Construction Construction Construction Construction Preliminary Design Construction	1 1 1 1, 4, & 6 3 & 6 6 1, 3 & 6 1	2014 2014 2014 2014 2014 2012 2014 2014	\$800,000 \$870,000 \$706,648 \$1,000,000 \$500,000 \$180,000 \$800,000 \$1,400,000 \$800,000 \$500,000		
2 3 4 5 6 7 8 9	Current 5th St. Undergrounding-Rollins to Turner - EL0178 [ID: 1595] BLoop 70 - Phase 4 Undrgrndg Garth-Prov - EL0127 [ID: 675] Business Loop 70 - Phase 3 Undergrounding - EL0126 [ID: 674] Distr. Center/Yard - Consoldtn & Expnsn EL0106 [ID: 545] Downtown Streetlights - EL0180 [ID: 1597] E.Broadway-Hinkson Creek-Brickton Dr.SLA EL0134 [ID: 683] Extend Grindstone Feeder 222 - EL0191 [ID: 1775] Extend Rebel Hill Feeder 212 - EL0188 [ID: 1735] Photovoltaic Installations - EL0172 [ID: 1509] Reconductor 69kV line - Bolstad - Switzler-EL0163 [ID: 1329] Replace UG electric, Keene & Lansing - EL0168 [ID: 1391]	Construction Final Design Construction Bid Construction Construction Construction Construction Construction Preliminary Design Construction	1 1 1 1, 4, & 6 3 & 6 6 1, 3 & 6 1	2014 2014 2014 2014 2014 2012 2014 2014	\$800,000 \$870,000 \$706,648 \$1,000,000 \$500,000 \$180,000 \$800,000 \$800,000 \$500,000 \$70,000	\$400,000	\$200,000
2 3 4 5 6 7 8 9	Current 5th St. Undergrounding-Rollins to Turner - EL0178 [ID: 1595] BLoop 70 - Phase 4 Undrgrndg Garth-Prov - EL0127 [ID: 675] Business Loop 70 - Phase 3 Undergrounding - EL0126 [ID: 674] Distr. Center/Yard - Consoldtn & Expnsn EL0106 [ID: 545] Downtown Streetlights - EL0180 [ID: 1597] E.Broadway-Hinkson Creek-Brickton Dr.SLA EL0134 [ID: 683] Extend Grindstone Feeder 222 - EL0191 [ID: 1775] Extend Rebel Hill Feeder 212 - EL0188 [ID: 1735] Photovoltaic Installations - EL0172 [ID: 1509] Reconductor 69kV line - Bolstad - Switzler-EL0163 [ID: 1329] Replace UG electric, Keene & Lansing - EL0168 [ID: 1391] 11 Projects 1-2 Years Boiler 8 Upgrades - EL0183 [ID: 1600] Broadway Undergrounding - EL0120 [ID: 549] Build New Lab - Power Plant - EL0174 [ID: 1582]	Construction Final Design Construction Bid Construction Construction Construction Construction Construction Preliminary Design Construction	1 1 1 1, 4, & 6 3 & 6 6 1, 3 & 6 1	2014 2014 2014 2014 2012 2014 2014 2014	\$800,000 \$870,000 \$706,648 \$1,000,000 \$500,000 \$180,000 \$800,000 \$1,400,000 \$500,000 \$7,626,648 \$2,500,000 \$1,400,000 \$1,400,000 \$2,500,000	\$400,000	\$200,000 \$200,000 \$1,500,000
2 3 4 5 6 7 8 9 10 11 1 2 3 4 5 6 7	Current 5th St. Undergrounding-Rollins to Turner - EL0178 [ID: 1595] BLoop 70 - Phase 4 Undrgrndg Garth-Prov - EL0127 [ID: 675] Business Loop 70 - Phase 3 Undergrounding - EL0126 [ID: 674] Distr. Center/Yard - Consoldtn & Expnsn EL0106 [ID: 545] Downtown Streetlights - EL0180 [ID: 1597] E.Broadway-Hinkson Creek-Brickton Dr.SLA EL0134 [ID: 683] Extend Grindstone Feeder 222 - EL0191 [ID: 1775] Extend Rebel Hill Feeder 212 - EL0188 [ID: 1735] Photovoltaic Installations - EL0172 [ID: 1509] Reconductor 69kV line - Bolstad - Switzler-EL0163 [ID: 1329] Replace UG electric, Keene & Lansing - EL0168 [ID: 1391] 11 Projects 1-2 Years Boiler 8 Upgrades - EL0183 [ID: 1600] Broadway Undergrounding - EL0120 [ID: 549] Build New Lab - Power Plant - EL0174 [ID: 1582] CEC - Distributed Control Systems - EL0186 [ID: 1692] College Undergrounding-Univ to Bouchelle - EL0179 [ID: 1596] EMS Upgrade - EL0187 [ID: 1693] Mill Creek Sub Transmisn Connect to 2 Subs-EL0148 [ID: 1050]	Construction Final Design Construction Bid Construction Construction Construction Construction Preliminary Design Construction Construction Final Design Proposed Final Design Proposed Proposed Preliminary Design	1 1 1 1, 4, & 6 3 & 6 6 1, 3 & 6 1 3 3 3	2014 2014 2014 2014 2012 2014 2014 2014	\$800,000 \$870,000 \$706,648 \$1,000,000 \$500,000 \$180,000 \$800,000 \$1,400,000 \$70,000 \$7,626,648 \$2,500,000 \$1,400,000 \$2,500,000 \$1,850,000 \$1,850,000 \$22,325,000	\$400,000 \$400,000 \$1,500,000 \$400,000 \$850,000 \$20,000,000	\$200,000 \$200,000 \$1,500,000 \$400,000 \$850,000 \$20,000,000
2 3 4 5 6 7 8 9 10 11 1 2 3 4 5 6 7 8 9 10	Current 5th St. Undergrounding-Rollins to Turner - EL0178 [ID: 1595] BLoop 70 - Phase 4 Undrgrndg Garth-Prov - EL0127 [ID: 675] Business Loop 70 - Phase 3 Undergrounding - EL0126 [ID: 674] Distr. Center/Yard - Consoldtn & Expnsn EL0106 [ID: 545] Downtown Streetlights - EL0180 [ID: 1597] E.Broadway-Hinkson Creek-Brickton Dr.SLA EL0134 [ID: 683] Extend Grindstone Feeder 222 - EL0191 [ID: 1775] Extend Rebel Hill Feeder 212 - EL0188 [ID: 1735] Photovoltaic Installations - EL0172 [ID: 1509] Reconductor 69kV line - Bolstad - Switzler-EL0163 [ID: 1329] Replace UG electric, Keene & Lansing - EL0168 [ID: 1391] 11 Projects 1-2 Years Boiler 8 Upgrades - EL0183 [ID: 1600] Broadway Undergrounding - EL0120 [ID: 549] Build New Lab - Power Plant - EL0174 [ID: 1582] CEC - Distributed Control Systems - EL0186 [ID: 1692] College Undergrounding-Univ to Bouchelle - EL0179 [ID: 1596] EMS Upgrade - EL0187 [ID: 1693] Mill Creek Sub Transmisn Connect to 2 Subs-EL0148 [ID: 1050]	Construction Final Design Construction Bid Construction Construction Construction Preliminary Design Construction Construction Construction Final Design Proposed Final Design Proposed Proposed Proposed	1 1 1 1,4,&6 3&6 6 1,3&6 1 3 3	2014 2014 2014 2014 2012 2014 2014 2014	\$800,000 \$870,000 \$706,648 \$1,000,000 \$500,000 \$180,000 \$800,000 \$500,000 \$70,000 \$7,626,648 \$2,500,000 \$1,400,000 \$2,500,000 \$2,500,000 \$1,850,000	\$400,000 \$400,000 \$1,500,000 \$400,000 \$850,000	\$200,000 \$200,000 \$1,500,000 \$400,000 \$850,000

Electric CIP Projects

	Project Name	Status	Ward	Begin Constru tion	Total c- Project Cost	Funding Still Needed	Unfunded/ Future Ballot Amount
	1-2 Years						
13	Warehouse & Enclosed Equipment Parking - EL0176 [ID: 1593]	Preliminary Design	3	2016	\$4,800,000	\$4,400,000	\$4,400,000
	13 Projects				\$47,846,901	\$34,990,000	\$34,990,000
	3-5 Years						
1 2 3 4 5	Extend Hinkson Creek Substation Feeders - EL0193 [ID: 1837] Landfill Gas Generator #4 - EL0175 [ID: 1584] Perche T3 Transformer - EL0184 [ID: 1601] Power Plant Substation Upgrades - EL0151 [ID: 1056] UG Distribution Lines in Trans Corridor - EL0198 [ID: 1845] 5 Projects	Proposed Proposed Proposed Proposed Proposed	5 3 4 1	2019 2017 2017 2019 2017	\$10,000,000 \$2,000,000 \$1,600,000 \$1,500,000 \$5,000,000	\$10,000,000 \$1,600,000 \$1,000,000 \$1,500,000 \$5,000,000 \$19,100,000	\$10,000,000 \$1,600,000 \$1,000,000 \$1,500,000 \$5,000,000
	6-10 Years						
1 2 3 4 5	Brushwood Lake Road Loop Closure - EL0185 [ID: 1602] Business Loop 70 - Phase 5 Undergrounding - EL0140 [ID: 689] Business Loop 70 - Phase 6 Undergrounding - EL0141 [ID: 690] McBaine Substation Upgrades - EL0196 [ID: 1840] Mill Creek & McBaine Interconnection - EL0195 [ID: 1839]	Proposed Proposed Proposed Proposed Proposed	5 & Outside City 1 & 3 1 & 3	2020 2021 2022 2021 2021	\$750,000 \$2,450,000 \$1,500,000 \$2,500,000 \$10,000,000	\$750,000 \$2,450,000 \$1,500,000 \$2,500,000 \$10,000,000	\$750,000 \$2,450,000 \$1,500,000 \$2,500,000 \$10,000,000
	5 Projects				\$17,200,000	\$17,200,000	\$17,200,000
	55 Total Projects			\$	184,341,172	\$77,290,000	\$107,620,000

Boiler 8 Upgrades - EL0183

Description:

Project to upgrade boiler number 8 at the Columbia Power Plant to comply with increased environmental regulation.

Ward	Begin Design	Begin Construction
1	2014	2015
Eligible for Percent for A	No	
Current Funding Reques	st:	\$1,500,000
Total Appropriated:		\$1,000,000
Total City Project Cost:	\$2,500,000	
Est. Project Balance: 10	/01/2014	\$635,000

Current Status:

9-16-2014: Air permitting work underway. Design work for upgrades to Boiler 8 underway.

Factors Effecting Timing/Completion of Project:

funding

Eligible Funding Sources:

future ballot

FY	Eligible Funding Sources	Amount
2015	Future Ballot	\$1,500,000
		\$1,500,000



Broadway Undergrounding - EL0120

Description:

Conversion of overhead electric distribution line to undergound, including underground of secondary services, phone and cable from Garth to West on West Broadway, in conjunction with W. Broadway rehabilitation.

Ward	Begin Design	Begin Construction
1	2016	2016
Eligible for Percent for A	No	
Current Funding Reques	\$0	
Total Appropriated:		\$1,400,000
Total City Project Cost:	\$1,400,000	
Est. Project Balance: 10/	01/2014	\$550,000

1-2 Years

Current Status:

CW&L will begin work to relocate its facilities after Public Works issues final plans for construction and new utility easements have been acquired.

Factors Effecting Timing/Completion of Project:

Timing of road work on Broadway in conjunction with this project.

Eligible Funding Sources:

Bond Funds 2006

FY	Eligible Funding Sources	Amount
----	--------------------------	--------



Build New Lab - Power Plant - EL0174

Description:

Construct new lab at the Power Plant that would provide testing services for both the Power Plant and Water Department. Funding is split between water and electric.

Ward	Begin Design	Begin Construction
1	2014	2015
Eligible for Percent for Arts?		No
Current Funding Request:		\$0
Total Appropriated:		\$280,000
Total City Project Cost:		\$280,000
Est. Project Balance: 10/01/2014		\$260,000

Current Status:

9-16-2014 - Contract for architectural services being developed. Required mechanical changes in final design.

Factors Effecting Timing/Completion of Project:

Eligible Funding Sources:

Enterprise Revenue

FY	Eligible Funding Sources	Amount
----	--------------------------	--------



CEC - Distributed	Control Systems -
EL0186	

Description:

Project to upgrade control systems at Columbia Energy Center

Ward	Begin Design	Begin Construction
3	2014	2015
Eligible for Percent for Arts?		No
Current Funding Request:		\$1,500,000
Total Appropriated:		\$1,000,000
Total City Project Cost:		\$2,500,000
Est. Project Balance: 10/01/2014		\$980,500

Current Status:

9-16-2014 - Final specifications delivered by consulting engineer. Interested parties meeting scheduled for 9/18. Public hearing to be scheduled.

Factors Effecting Timing/Completion of Project:

funding

Eligible Funding Sources:

Enterprise Revenues

FY	Eligible Funding Sources	Amount
2015	Future Ballot	\$1,500,000
		\$1,500,000



College Undergrounding-Univ to Bouchelle - EL0179

Description:

Project to underground section of College Avenue. Funds transfer from Annual Undergrounding Project so no appropriation necessary.

Ward	Begin Design	Begin Construction
1 & 6	2014	2015
Eligible for Percent for Arts?		No
Current Funding Request:		\$400,000
Total Appropriated:		\$0
Total City Project Cost:		\$400,000
Est. Project Balance: 10/01/2014		\$0

Current Status:

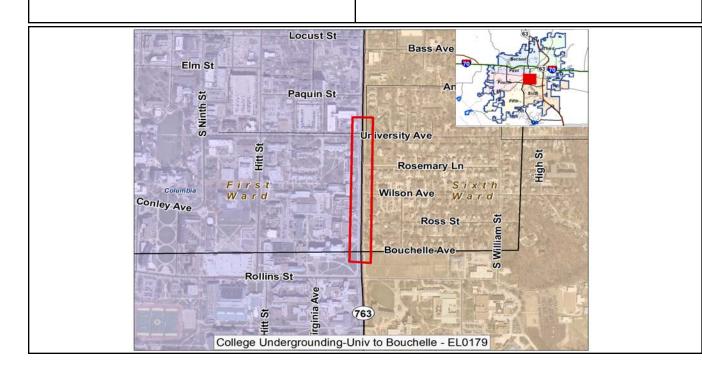
9/30/14 Wendy Lister spoke with Bill Toalson today. He no longer believes that Beta Theta Pi will be able to mobilize & motivate the property owners on College Avenue to donate the easements for the electric undergrounding project. If undergrounding the College Avenue line is still a priority, the City will need to acquire the easements.

Factors Effecting Timing/Completion of Project:

Eligible Funding Sources:

Future ballot

FY	Eligible Funding Sources	Amount
2015	Future Ballot	\$400,000
		\$400,000



EMS Upgrade - EL0187

Description:

Energy Management System (EMS) is a suite of energy management software tools used to monitor, control, and optimize the performance of generation and transmission systems. This project will update the current system used by the electric utility.

Ward	Begin Design	Begin Construction
1	2014	2015
Eligible for Percent for Arts?		No
Current Funding Request:		\$850,000
Total Appropriated:		\$1,000,000
Total City Project Cost:		\$1,850,000
Est. Project Balance: 10/01/2014		\$852,601

Current Status:

10-13-2014 Demonstrations from prospective vendors scheduled for the early part of November.


Factors Effecting Timing/Completion of Project:

funding

Eligible Funding Sources:

Enterprise Revenue or Future ballot

FY	Eligible Funding Sources	Amount
2015	Future Ballot	\$850,000
		\$850.000



Mill Creek Sub Transmisn Connect to 2 Subs-EL0148

Description:

Project to build transmission lines for the interconnection of the proposed Mill Creek Substation with Grindstone & Perche Substations

Ward	Begin Design	Begin Construction
5 & outside	2011	2015
Eligible for Percent for Arts?		No
Current Funding Request:		\$20,000,000
Total Appropriated:		\$2,325,000
Total City Project Cost:		\$22,325,000
Est. Project Balance: 10/01/2014		\$12,887

Current Status:

10-13-2014 - Under contract with SEGA for engineering services. Engineering expected to last through November of 2015.

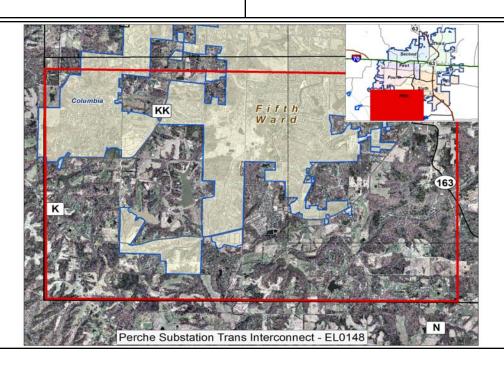
Factors Effecting Timing/Completion of Project:

Funding, Easements, Regulatory Pressure

Eligible Funding Sources:

Enterprise Revenue; Future Ballot

FY	Eligible Funding Sources	Amount
2015	Future Ballot	\$5,000,000
2016	Future Ballot	\$5,000,000
2017	Future Ballot	\$10,000,000
		\$20,000,000



New South Side 161/13.8 Kv Substation - EL0121

Description:

Add a new 161/13.8 Kv substation on the south side of Columbia to better distribute the load at the existing substations due to current and new growth.

Ward	Begin Design	Begin Construction
5 or 6	2014	2016
Eligible for Percent for Arts?		No
Current Funding Request:		\$5,000,000
Total Appropriated:		\$2,100,000
Total City Project Cost:		\$7,100,000
Est. Project Balance: 10/01/2014		\$599,820

Current Status:

10-13-14 Detailed design in progress.

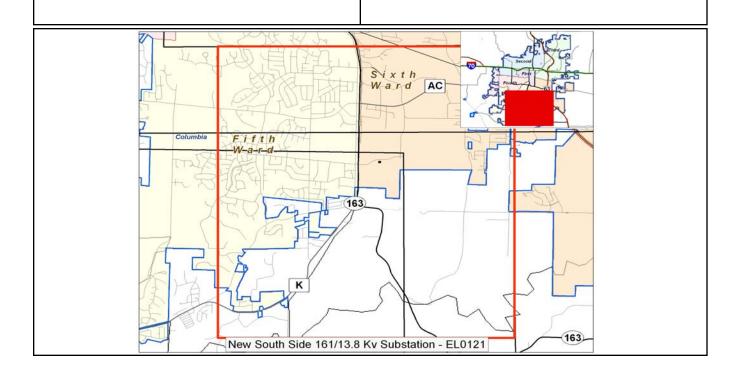
Factors Effecting Timing/Completion of Project:

Funding, property purchase, weather

Eligible Funding Sources:

2006 bond issue

FY	Eligible Funding Sources	Amount
2015	Future Ballot	\$5,000,000
		\$5,000,000



Detail Project Pages

1-2 Years

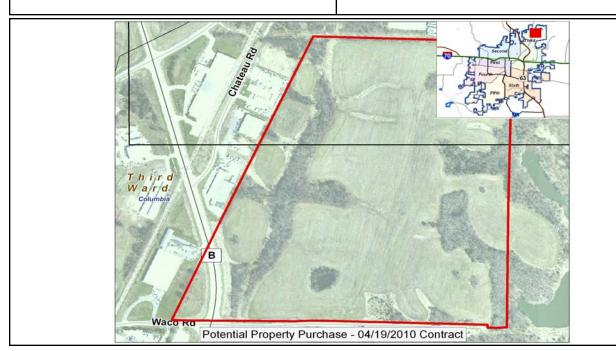
Potential Property Purchase - EL0170	Ward	Begin Design	Begin Construction
	3		2015
Description: Purchase of "Tract B" located on Waco Road.	Eligible for Percent for Art		No \$0
	Total Appropriated:		\$3,142,108
	Total City Project Cost:		\$3,142,108
	Est. Project Balance: 10/0	1/2014	\$3,001,776

Current Status:

10-13-2014 Fully funded purchase anticipated June of 2015.

Factors Effecting Timing/Completion of Project:

Eligible Funding Sources:	FY	Eligible Funding Sources	Amount
Enterprise Revenue	2015	Ent Rev	\$1,000,000
•	2015	Miscellaneous Revenues	\$142,108
			\$1,142,108
Master Plan:			



Detail Project Pages

1-2 Years

Power Plant Control Center - EL0190

Description:

This project is to update Municipal Power Plant control room as the back-up control center for the electric system.

Ward	Begin Design	Begin Construction
1	2015	2015
Eligible for Percent for Arts?		No
Current Funding Request:		\$340,000
Total Appropriated:		\$109,793
Total City Project Cost:		\$449,793
Est. Project Balance: 10/01/2014		\$76,037

Current Status:

A comprehensive evaluation to determine disposition of equipment presently in the power plant control room has begun.

Factors Effecting Timing/Completion of Project:

funding

Eligible Funding Sources:

future ballot

FY	Eligible Funding Sources	Amount
2015	Future Ballot	\$340,000
		\$340,000



Replace Measurement & Data Acquistion Sys - EL0159

Description:

Project to replace the Measurement and Data Acquisition System at the Power Plant. Common historian system for Municipal Plant and Columbia Energy Center to be procured and installed.

Ward	Begin Design	Begin Construction
3	2014	2015
Eligible for Percent for Arts?		No
Current Funding Request:		\$0
Total Appropriated:		\$100,000
Total City Project Cost:		\$100,000
Est. Project Balance: 10/01/2014		\$100,000

Current Status:

9-16-2014 - Project will be done in conjunction with CEC Controls upgrades. Final specifications delivered by consulting engineer. Interested parties meetings scheduled for 9/18.

Factors Effecting Timing/Completion of Project:

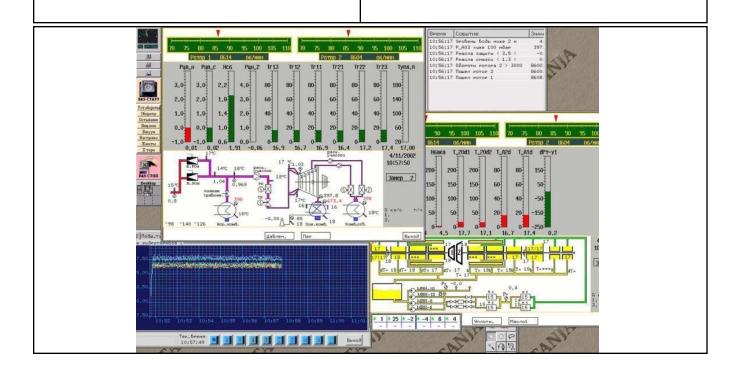
Funding, availability of software and hardware

Eligible Funding Sources:

Ent Rev

Master Plan:

FY Eligible Funding Sources Amount



Substation Upgrades-Grnstn & Perche - EL0194

Description:

This project is to address upgrades required inside substations for new transmission lines. Substations are Grindstone and Perche.

Ward	Begin Design	Begin Construction
4 & 6	2015	2016
Eligible for Percent for Arts?		No
Current Funding Request:		\$1,000,000
Total Appropriated:		\$0
Total City Project Cost:		\$1,000,000
Est. Project Balance: 10/01/2014		\$0

Current Status:

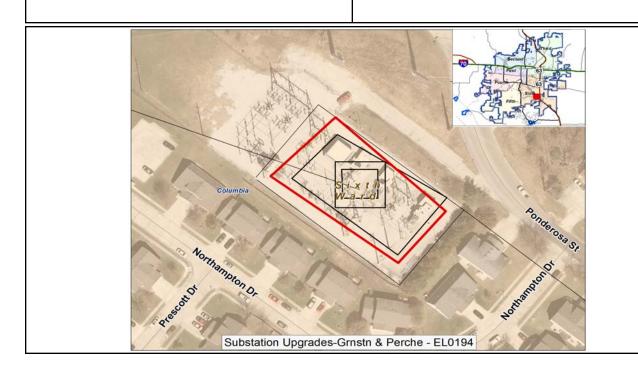
This project to be funded through electric ballot proposal. Project will cover required changes at substations that will be interconnected with new transmission line.

Factors Effecting Timing/Completion of Project:

Eligible Funding Sources:

Future ballot

FY	Eligible Funding Sources	Amount
2015	Future Ballot	\$1,000,000
		\$1,000,000



Warehouse & Enclosed Equipment Parking - EL0176

Description:

Project to construct a new storeroom building for water and electric, including enclosed storage for line trucks and other equipment. Cost would be split 20% water and 80% electric.

Ward	Begin Design	Begin Construction
3	2014	2016
Eligible for Percent for Arts?		No
Current Funding Request:		\$4,400,000
Total Appropriated:		\$400,000
Total City Project Cost:		\$4,800,000
Est. Project Balance: 10/01/2014		\$400,000

Current Status:

09-15-14 Project on hold after interview with Architects. Looking at other options to build on another site. Possibly 2 - 5 yrs out.

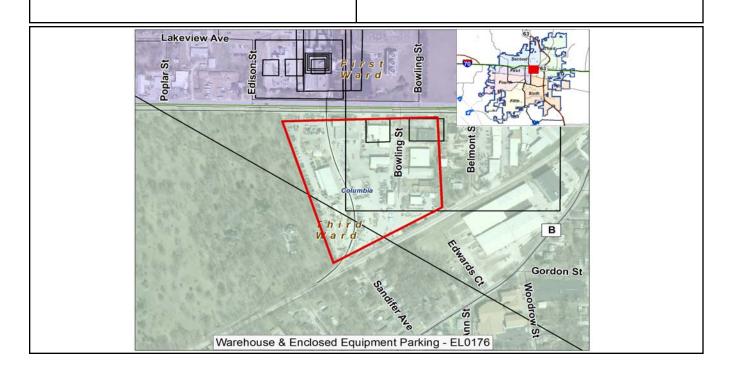
Factors Effecting Timing/Completion of Project:

funding

Eligible Funding Sources:

Enterprise Revenue & Future Ballot

FY	Eligible Funding Sources	Amount
2015	Future Ballot	\$4,400,000
		\$4,400,000



Extend Hinkson Creek Substation Feeders - EL0193

Description:

Project to extend feeders to overloaded areas as needed. Contingent on completion of new south substation. Plan for two feeders - one in 2018 and one in 2020.

Ward	Begin Design	Begin Construction
5	2018	2019
Eligible for Percent for Arts?		No
Current Funding Request:		\$10,000,000
Total Appropriated:		\$0
Total City Project Cost:		\$10,000,000
Est. Project Balance: 10/01/2014		\$0

Current Status:

Proposed for FY18. Initial phase to be funded from electric ballot proposal.

Factors Effecting Timing/Completion of Project:

Eligible Funding Sources:

Future ballot

FY	Eligible Funding Sources	Amount
2018	Future Ballot	\$5,000,000
2020	Future Ballot	\$5,000,000
		\$10,000,000



Landfill Gas Generator #4 - EL0175	Ward	Begin Design	Begin Construction
	3	2017	2017
Description: Project to install last generator in space available at Landfill Gas Generation site.	Eligible for Percent for Arts? Current Funding Request:		No \$1,600,000
	Total Appropriated:		\$400,000
	Total City Project Cos	st:	\$2,000,000
	Est. Project Balance:	10/01/2014	\$388,500

Current Status:

10/1/14 - Future project when sufficient landfill gas is available. Currently projected for FY 2017.

Factors Effecting Timing/Completion of Project:

funding and sufficient landfill gas

Eligible Funding Sources:

Enterprise Revenue & Future Ballot

FY	Eligible Funding Sources	Amount	
2017 Future Ballot		\$1,600,000	
		\$1,600,000	



Perche T3 Transformer - EL0184	Ward	Begin Design	Begin Construction
	4	2016	2017
Description: Project to install additional transformer at Perche	Eligible for Percent	for Arts?	No
Creek Substation to reduce overloading.	Current Funding Request:		\$1,000,000
	Total Appropriated:		\$600,000
	Total City Project Cost:		\$1,600,000
	Est. Project Balance: 10/01/2014		\$600,000

Current Status:

10/1/2014 - Design for Perche Creek substation expansion due to Mill Creek interconnection will accommodate an extra transformer. Distribution load need in the area will determine timing of installation.

Factors Effecting Timing/Completion of Project:

funding

Eligible Funding Sources:

Enterprise Revenues & Future Ballot

	FY Eligible Funding Sources 2017 Future Ballot		Amount
			\$1,000,000
			\$1,000,000



Power Plant Substation Upgrades - EL0151

Description:

Project to address transmission and distribution requirements based on potential retirement of solid fuel units at Municipal Power Plant

Ward	Begin Design	Begin Construction
1	2018	2019
Eligible for Percent for A	Yes	
Current Funding Request:		\$1,500,000
Total Appropriated:		\$0
Total City Project Cost:		\$1,500,000
Est. Project Balance: 10/01/2014		\$0

Current Status:

10/1/14 Combining EL0151 and EL0152(161 Trans-Power Plant line) into one project. Future decision regarding solid fuel units at Municipal Power Plant will determine design requirements.

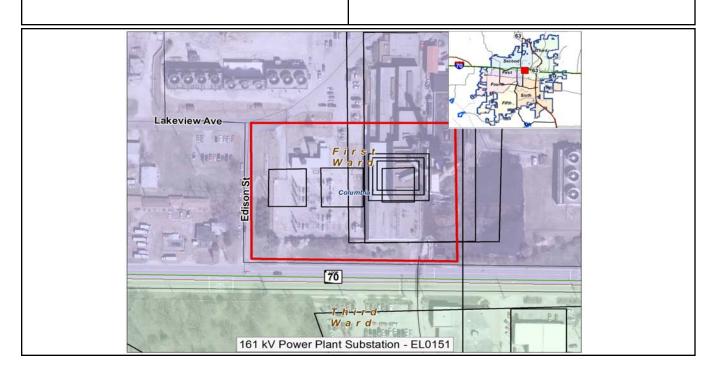
Factors Effecting Timing/Completion of Project:

Funding

Eligible Funding Sources:

Enterprise Revenue, Future Bond Issue

FY	Eligible Funding Sources	Amount
2015 Future Ballot		\$1,500,000
		\$1,500,000



UG Distribution Lines in Trans Corridor - EL0198	Begin Ward Design	Begin Construction
	2016	2017
Description: This project is to underground distribution lines in	Eligible for Percent for Arts?	No
conjunction with the transmission project EL0148.	Current Funding Request:	\$5,000,000
	Total Appropriated:	\$0
	Total City Project Cost:	\$5,000,000
	Est. Project Balance: 10/01/2014	\$0
Current Status: Funding from electric ballot proposal.		
Factors Effecting Timing/Completion of Project:		
Eligible Funding Sources:	FY Eligible Funding Sources	Amount
Future ballot	2016 Future Ballot 2017 Future Ballot	\$2,500,000 \$2,500,000
		\$5,000,000
Master Plan:		
	ı	

Brushwood Lake Road Loop Closure - EL0185

Description:

Project to extend three phase 13.8KV electric line on Brushwood Lake Road to provide a loop feed to part of the South West service territory.

Ward	Begin Design	Begin Construction
5 & Outside City	2020	2020
Eligible for Percent for A	No	
Current Funding Reques	\$750,000	
Total Appropriated:	\$0	
Total City Project Cost:	\$750,000	
Est. Project Balance: 10	\$0	

Current Status:

This is a project that could be done in the future depending on the ability to get necessary easements.

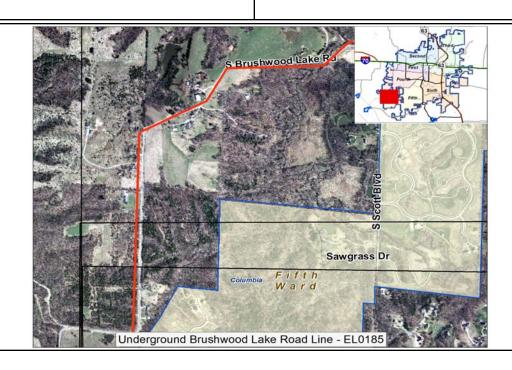
Factors Effecting Timing/Completion of Project:

funding and completion of Scott Blvd Phase 2 project

Eligible Funding Sources:

Future Ballot

FY	Eligible Funding Sources	Amount
2020 Unfunded		\$750,000
		\$750,000



Business Loop 70 - Phase 5
Undergrounding - EL0140

Description:

Business Loop 70 project to convert 3,600 feet of overhead line to underground between Providence Rd and College Ave.

Ward	Begin Design	Begin Construction
1 & 3	2020	2021
Eligible for Percent for A	No	
Current Funding Request:		\$2,450,000
Total Appropriated:		\$0
Total City Project Cost:	\$2,450,000	
Est. Project Balance: 10/01/2014		\$0

Current Status:

10/1/14 Funding targeted for FY 2020

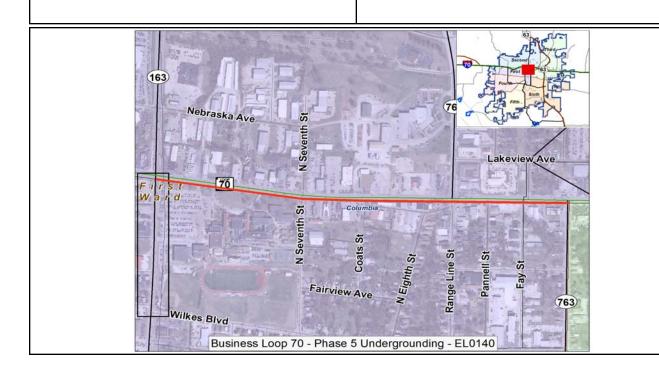
Factors Effecting Timing/Completion of Project:

Funding, easements, weather, coordination with other utilities (phone, cable)

Eligible Funding Sources:

Enterprise revenue, Future Ballot

FY	Eligible Funding Sources	Amount
2020	Unfunded	\$2,450,000
		\$2 450 000



Business Loop 70 - Phase 6
Undergrounding - EL0141

Description:

Business Loop 70 project to convert overhead line to underground, between College Ave and Power Plant.

Ward	Begin Design	Begin Construction
1 & 3	2021	2022
Eligible for Percent for Arts?		No
Current Funding Request:		\$1,500,000
Total Appropriated:		\$0
Total City Project Cost:		\$1,500,000
Est. Project Balance: 10/01/2014		\$0

Current Status:

Unfunded

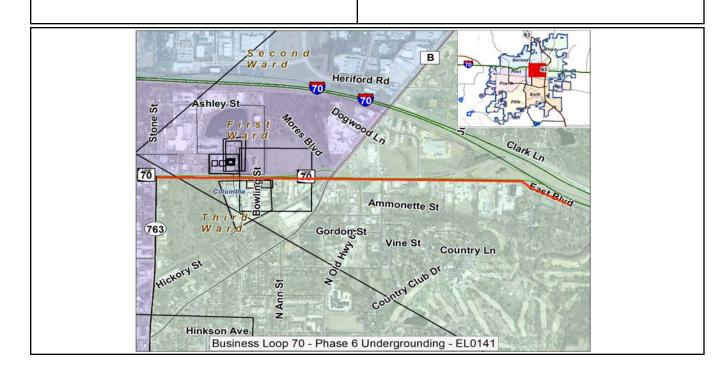
Factors Effecting Timing/Completion of Project:

Funding, easements, weather

Eligible Funding Sources:

Enterprise revenue, Future Ballot

FY	Eligible Funding Sources	Amount
2021	Unfunded	\$1,500,000
		\$1,500,000



McBaine Substation Upgrades - EL0196	Begin Ward Design	Begin Construction
Description: Project to upgrade McBaine Substation to allow	2021 Eligible for Percent for Arts?	2021 No
connection of transmission line from Mill Creek Substation	Current Funding Request: Total Appropriated:	\$2,500,000 \$0
	Total City Project Cost:	\$2,500,000
	Est. Project Balance: 10/01/2014	\$0

Current Status:

Unfunded - planned for FY21

Factors Effecting Timing/Completion of Project:

Eligible Funding Sources:

Enterprise Revenue, Future Ballot

FY	Eligible Funding Sources	Amount
2021	Unfunded	\$2,500,000
		\$2,500,000



Mill Creek & McBaine Interconnection - EL0195

Description:

Third leg of the transmission interconnection project for Mill Creek Substation. This project will connect Mill Creek with McBaine Substation

Ward	Begin Design	Begin Construction
	2021	2021
Eligible for Percent for A	No	
Current Funding Request:		\$10,000,000
Total Appropriated:		\$0
Total City Project Cost:		\$10,000,000
Est. Project Balance: 10/01/2014		\$0

Current Status:

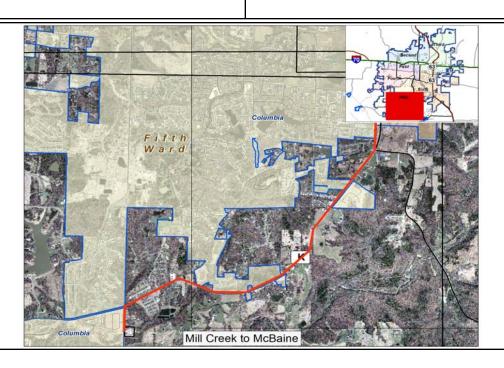
Unfunded. Last section of transmission project. Currently planned for FY21.

Factors Effecting Timing/Completion of Project:

Eligible Funding Sources:

Enterprise Revenue, Future Ballot

FY	Eligible Funding Sources	Amount
2021	Unfunded	\$10,000,000
		\$10,000,000



Water Capital Projects

Planning

The Capital Improvements Plan (CIP) Budget is updated annually. The CIP is a multi-year plan for capital expansion and the replacement of aging facilities and infrastructure. As part of preparing the CIP, the water system is evaluated for adequacy and replacement requirements. The engineering staff of the water utility develops recommendations for the CIP after consultation with the water distribution and water production staff. These recommendations then go through a review process that includes the Director of Water & Light, the City Manager, the Columbia Water & Light Advisory Board (a citizen advisory board), and finally the Columbia City Council.

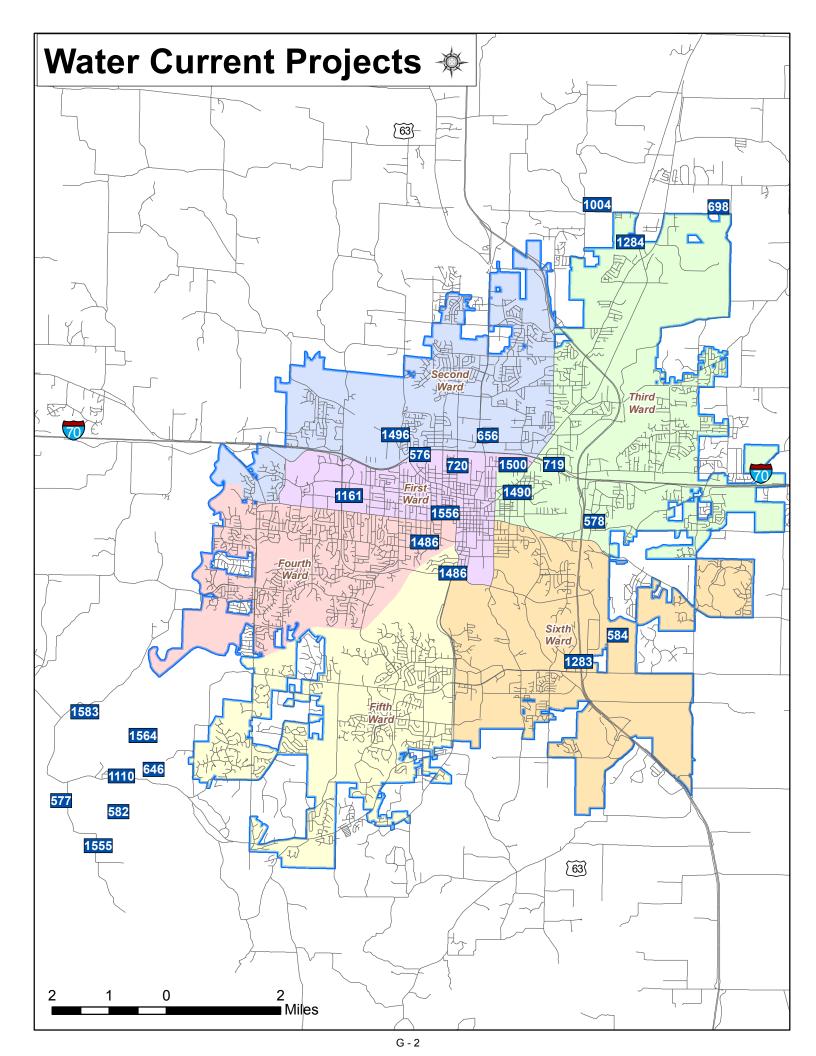
Various evaluation tools are utilized to make the recommendations outlined in the annual CIP. These includes evaluation of fire flows and system pressure; evaluation of customer growth patterns; communication with inter-connected systems; and, the evaluation of the need to upgrade smaller size lines and/or replace older lines due to a history of breaks.

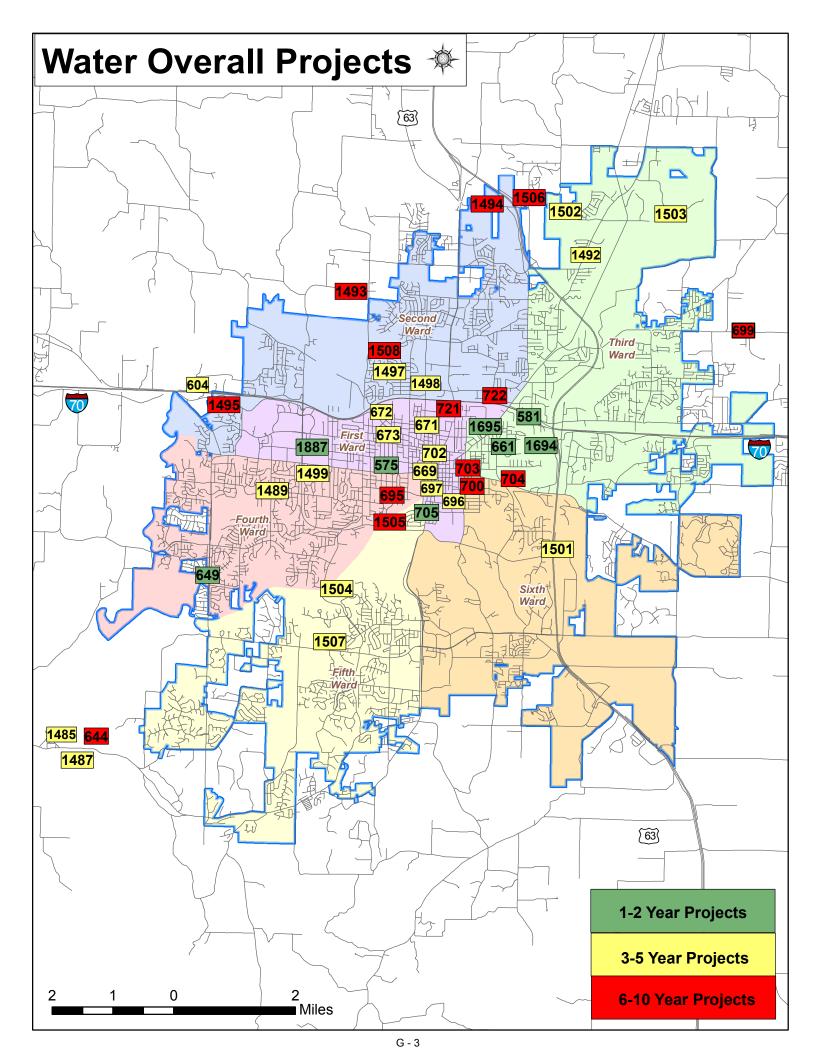
In addition, an active preventive maintenance program is in place that can identify problem areas that may require inclusion in the CIP. This program includes:

- 1.) Formal monthly inspections of pump stations and storage facilities.
- 2.) Annual flushing and testing of distribution systems.
- 3.) Sampling and monitoring of supply wells.
- 4.) Cooperation and compliance with State operated agencies such as the Department of Natural Resources

Funding

Funding for the water CIP program is a combination of revenue bonds and enterprise revenue. In general, an attempt is made to balance funding between these two sources, with more reliance on bond funding when projects that last a long period of time are undertaken. Staff has evaluated the capital plan to place a higher emphasis on main replacements and upgrades during the next several years. A ballot issue was approved by voters in 2009. Those revenue bonds will provided funding of numerous identified projects through FY14. Enterprise revenue and prior year appropriations will provide funding for CIP projects in FY15. Another water bond proposal is not planned until 2016.





Water CIP Projects

	Drainet Name	Status	Mord	Begin Construc	• • •	Funding Still	Unfunded/ Future Ballot
	Project Name	Status	Ward	tion	priated	Needed	Amount
	Annual						
1 2 3 4 5 6	Annual Close Loops - WT0123 [ID: 586] Annual Contingency - WT0009 [ID: 718] Annual Differential Payments - WT0143 [ID: 642] Annual Fire Hydrants & Valve Replacements - WT0127 [ID: 587] Annual Main Relctn for Streets & Highways - WT0125 [ID: 589] Annual Meter Replacement Program - WT0231 [ID: 1362]	On-going On-going On-going On-going On-going On-going	Citywide Citywide Entire System Citywide Citywide		\$2,180,755 \$1,944,748 \$500,000 \$2,115,000 \$2,822,978 \$2,400,000	\$150,000 \$100,000 \$200,000 \$250,000 \$500,000	\$500,000 \$1,900,000 \$2,000,000
7 8 9	Annual New Srvc Connections:Install/Rpl WT0128 [ID: 592] Annual Water Main Replacements - WT0130 [ID: 590] Contingency - Enterprise Revenue - WT0003 [ID: 1865]	On-going On-going On-going	Citywide Citywide		\$8,794,147 \$2,508,185 \$1,038,598	\$250,000 \$100,000	\$950,000
	9 Projects			:	\$24,304,411	\$1,550,000	\$5,350,000
	Project Name	Status	Ward	Begin Construc	Total - Project Cost	Funding Still Needed	Unfunded/ Future Ballot Amount
	Current						
11 12 13 14 15 16 17		Preliminary Design Preliminary Design Final Design Final Design Preliminary Design Preliminary Design Construction In Service Preliminary Design Construction In Service Preliminary Design	3 3 2 1 1 1 1 Outside City 3 4 3 & 6 Outside city outside City Limi Outside city 2 4 & 5	2013 2014 2013 2014 2014	\$297,000 \$340,000 \$70,000 \$810,000 \$935,000 \$105,000 \$5,321,000 \$45,000 \$44,400 \$3,137,000 \$3,265,000 \$210,000 \$120,000 \$300,000 \$3,055,000 \$950,000 \$546,000	\$0	\$0
2 3 4 5 6 7 8 9 10	1-2 Years ASR #3 - Conversion of Existing Deep Well - WT0140 [ID: 581] Backup Generators for ASR's & Pump Stations WT0150 [ID: 649] Broadway Main Replacement Garth to W Blvd - WT0141 [ID: 575] Build New Lab at Power Plant - WT0262 [ID: 1694] Construct Warehouse & Enclosed Parking - WT0263 [ID: 1695] Country Club Dr S:Old 63 E - Main Rpl WT0158 [ID: 661] Drill Alluvial Well #16 - WT0134 [ID: 577] Drill Alluvial Wells #17 and #18 - WT0138 [ID: 582] GL: Burnam/Rollins/Providence Intrsctn MR WT0184 [ID: 705] I-70 - Close Loops - WT0153 [ID: 656] Well & Pump Station Control WT0264 [ID: 1887] WTP Condition Assessment & Upgrades - WT0147 [ID: 646]		Citywide System-Wide 1 & 4 1 3 3 Citywide Citywide 1 & 5 1 & 2 System-Wide	2016 2015 2016 2015 2015 2015 2015 2015 2015 2015 2015	\$600,000 \$500,000 \$730,000 \$250,000 \$1,200,000 \$208,000 \$700,000 \$43,200 \$598,000 \$120,000 \$250,000	\$600,000	\$0
	12 Projects				\$5,549,200	\$600,000	\$0
	3-5 Years						
1	Booster Chlorination at ASR's - WT0238 [ID: 1489]	Proposed	4	2018	\$660,000	\$660,000	\$660,000

Water CIP Projects

			Begin Construc	Total - Project	Funding Still	Unfunded/ Future Ballot
Project Name	Status	Ward	tion	Cost	Needed	Amount
3-5 Years						
2 Brown Station Rd - Stark Av to Mojave Ct - WT0241 [ID: 1492]	Proposed	3	2017	\$337,875	\$337,875	\$337,875
3 Clinkscales/Manor Replacement-4,000 FT-WT0248 [ID: 1499]	Proposed	1 & 4	2018	\$861,300	\$861,300	\$861,300
4 DT: 6th St: Broadway to Elm Main Upgrade WT0177 [ID: 697]	Proposed	1	2017	\$255,000	\$255,000	\$255,000
5 DT: 7th St: Broadway to Ash Main Rpl WT0166 [ID: 669]	Proposed	1	2018	\$147,000	\$147,000	\$147,000
6 DT: Paquin Av: Hitt to College Main Upgrade WT0176 [ID: 696]	Proposed	1	2017	\$190,000	\$190,000	\$190,000
7 DT: Walnut: Providence to 6th Main Upgrade WT0181 [ID: 702]	Proposed	1	2018	\$227,500	\$227,500	\$227,500
8 Garth Main Replacement - 2,800 FT - WT0247 [ID: 1498]	Proposed	2	2017	\$840,000	\$840,000	\$540,000
9 Highway Crossings - WT0119 [ID: 604]	Proposed	2 & 3	2017	\$850,000	\$400,000	
10 Lime Softening Residual Discharge Pipe - WT0234 [ID: 1485]	Proposed	Outside City Limit	s 2017	\$1,150,000	\$1,000,000	
11 Main Adjustment-Forum Blvd Improvements-WT0253 [ID: 1504]	Proposed	4 & 5	2019	\$45,000	\$45,000	
12 Main Adjustment-Nifong Blvd Improvements-WT0256 [ID: 1507]	Proposed	5	2019	\$250,000	\$250,000	
13 NC: 4th St: Hickman-Wilkes Main Rpl WT0170 [ID: 673]	Proposed	1	2019	\$147,000	\$147,000	\$147,000
14 NC: Hickman Av: Providence-Washingtn MR WT0169 [ID: 672]	Proposed	1	2019	\$147,000	\$147,000	\$147,000
15 NC: Wilkes Blvd: Providence-Washingtn MR WT0168 [ID: 671]	Proposed	1	2018	\$140,000	\$140,000	\$140,000
16 Old Hwy 63 N & McAlester Loop Closure - WT0240 [ID: 1491]	Proposed	3	2017	\$255,000	\$255,000	\$255,000
17 Parkade Blvd Main Replacement -3,600 FT- WT0246 [ID: 1497]	Proposed	2	2019	\$856,800	\$856,800	\$556,800
18 Stadium Crossing @ Audubon - WT0250 [ID: 1501]	Proposed	6	2018	\$115,600	\$115,600	\$115,600
19 Waco Rd - Brown Station to Oakland - WT0251 [ID: 1502]	Proposed	3	2018	\$1,170,000	\$1,170,000	\$1,170,000
20 Waco Rd - Route B to Rogers - WT0252 [ID: 1503]	Proposed	3	2019	\$1,008,000	\$1,008,000	\$708,000
21 Water Treatment Plant Upgrade - Phase 1 - WT0236 [ID: 1487]	Proposed	Outside City Limit	s 2018	\$32,000,000	\$32,000,000	\$32,000,000

	6-10 Years						
1	16" Main - Barberry to Worley - 4,300 FT - WT0244 [ID: 1495]	Proposed	1 & 2	2021	\$1,400,000	\$1,400,000	\$1,400,000
2	16" Transmission Main to Prathersville Tank-WT0242 [ID: 1493]	Proposed	1 & 2	2020	\$9,500,000	\$9,500,000	\$9,100,000
3	2MG Elevated Storage - Prathersville - WT0243 [ID: 1494]	Proposed	2	2021	\$7,700,000	\$7,700,000	\$7,300,000
4	Bingham Road - Phase II - WT0254 [ID: 1505]	Proposed	5	2020	\$270,000	\$270,000	\$270,000
5	Bus Loop - Phase 5 - 3,800' Main Replace - WT0199 [ID: 721]	Proposed	1	2021	\$1,322,000	\$1,322,000	\$1,322,000
6	Bus Loop - Phase 6A - 3,200' Main Replace - WT0200 [ID: 722]	Proposed	3	2022	\$1,158,000	\$1,158,000	\$1,158,000
7	Convert Constant Speed Pumps to Variable WT0145 [ID: 644]	Proposed	System-Wide	2021	\$880,000	\$880,000	\$880,000
8	DT: Locust: 6th to 8th Main Upgrade - WT0175 [ID: 695]	Proposed	1	2021	\$118,000	\$118,000	\$118,000
9	DT: Waugh St: Locust to Paquin Main Upgrade WT0180 [ID: 700]	Proposed	1	2020	\$133,400	\$133,400	\$133,400
10	Gregory Heights District Replacement - WT0255 [ID: 1506]	Proposed	Outside City Limits	2021	\$325,000	\$325,000	\$325,000
11	Mexco Grvl Rd: Manchester-Billy Jean Mn Rpl WT0179 [ID: 699]	Proposed	Outside City	2020	\$95,000	\$95,000	\$95,000
12	2 NC: 5th St: Ash-Hickman Main Upgade WT0183 [ID: 704]	Proposed	1	2022	\$323,000	\$323,000	\$323,000
13	3 NC: Park Av: Providence-8th St Main Upg WT0182 [ID: 703]	Proposed	1	2022	\$407,000	\$407,000	\$407,000
14	Proctor Dr - Bear Creak to Creasy Springs-WT0257 [ID: 1508]	Proposed	2	2023	\$992,500	\$992,500	\$992,500
	14 Projects				\$24,623,900	\$24,623,900	\$23,823,900

\$41,653,075 \$41,053,075 \$38,458,075

14 Projects

21 Projects

75 Total Projects \$116,640,986 \$67,826,975 \$67,631,975

ASR #3 - Conversion	of Existing	Deep	Well
- WT0140			

Project to refurbish deep well as the third aquifer storage reservoir for more in-town storage.

Ward	Begin Design	Begin Construction
Citywide	2016	2016
Eligible for Percent for A	No	
Current Funding Request:		\$600,000
Total Appropriated:		\$0
Total City Project Cost:		\$600,000
Est. Project Balance: 10/01/2014		\$0

Current Status:

10/1/14 Planned for FY16

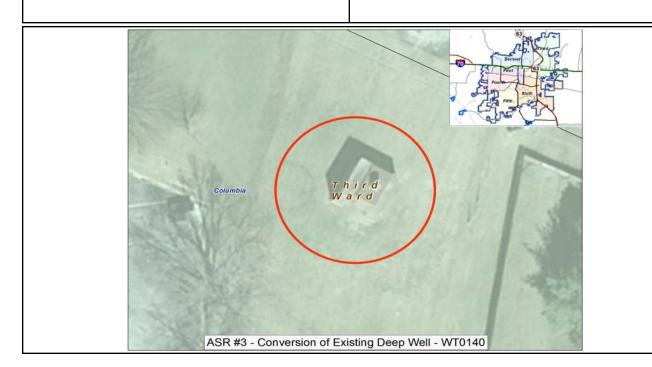
Factors Effecting Timing/Completion of Project:

Funding, bid process, DNR

Eligible Funding Sources:

Enterprise revenue, future bond issue

FY	Eligible Funding Sources	Amount
2016	Ent Rev	\$600,000
		\$600,000



Backup Generators for ASR's & Pump Stations WT0150

Description:

Generation to provide for emergency backup power for the Aquifer Storage and Recovery (ASRs) and pump stations.

Ward	Begin Design	Begin Construction
System-Wide	2014	2015
Eligible for Percent for A	No	
Current Funding Reques	\$0	
Total Appropriated:		\$500,000
Total City Project Cost:		\$500,000
Est. Project Balance: 10	/01/2014	\$500,000

Current Status:

10-13-2014 - Mobile generation preferred. Electrical feasibility of all sites still ongoing. Looking for unit that could be utilized at different locations/voltages.

Factors Effecting Timing/Completion of Project:

Availability of generators and contractors, funding

Eligible Funding Sources:

Enterprise Revenue, New Bond Issue

FY	Eligible Funding Sources	Amount
----	--------------------------	--------



Broadway Main Replacement Garth to W Blvd - WT0141

Description:

Replace existing 6" water main on West Broadway, from Garth Ave to West Blvd, with 4,000 feet of 8" water main in conjunction with the Broadway Road Project.

Ward	Begin Design	Begin Construction
1 & 4	2015	2016
Eligible for Percent for A	No	
Current Funding Request:		\$0
Total Appropriated:		\$730,000
Total City Project Cost:		\$730,000
Est. Project Balance: 10	/01/2014	\$730,000

Current Status:

Requires completion of street plans.

Factors Effecting Timing/Completion of Project:

Curb, gutter and street work will be done in conjunction with this project. Easements, weather, funding.

Eligible Funding Sources:

Enterprise revenue, 2008 bond issue

FY	Eligible Funding Sources	Amount
----	--------------------------	--------



Build New Lab at Power Plant - WT0262

Description:

Project to construct new lab at the Municipal Power Plant. Split funding with electric.

Ward	Begin Design	Begin Construction
1	2014	2015
Eligible for Percent for A	Arts?	No
Current Funding Request:		\$0
Total Appropriated:		\$250,000
Total City Project Cost:		\$250,000
Est. Project Balance: 10	/01/2014	\$250,000

Current Status:

9-16-2014 - Contract for architectural services being developed. Required mechanical changes being designed.

Factors Effecting Timing/Completion of Project:

Eligible Funding Sources:

Enterprise Revenue

FY	Eligible Funding Sources	Amount
----	--------------------------	--------



Construct Warehouse & Enclosed Parking - WT0263

Description:

Due to limited space at water and electric distribution center, this project would construct a new warehouse with enclosed parking for equipment. Funding split - 20% water and 80% electric

Ward	Begin Design	Begin Construction
3	2014	2015
Eligible for Percent for Arts?		No
Current Funding Request:		\$0
Total Appropriated:		\$1,200,000
Total City Project Cost:		\$1,200,000
Est. Project Balance: 10/01/2014		\$1,200,000

Current Status:

09-15-14 Project on hold after interview with Architects. Looking at other options to build on another site. Possibly 2 - 5 yrs out.

Factors Effecting Timing/Completion of Project:

funding

Eligible Funding Sources:

Enterprise Revenue

FY	Eligible Funding Sources	Amount
2015	Ent Rev	\$100,000
2015	PYA Ballot	\$500,000
		\$600,000



Country Club Dr S:Old 63 E - Main F	₹pl
WT0158	

Main replacement by installing approximately 2,600 feet of main on Country Club Dr.

Ward	Begin Design	Begin Construction
3	2014	2015
Eligible for Percent for Arts?		No
Current Funding Request:		\$0
Total Appropriated:		\$208,000
Total City Project Cost:		\$208,000
Est. Project Balance: 10/01/2014		\$207,894

Current Status:

9-16-2014 Project on hold pending easement acquisition

Factors Effecting Timing/Completion of Project:

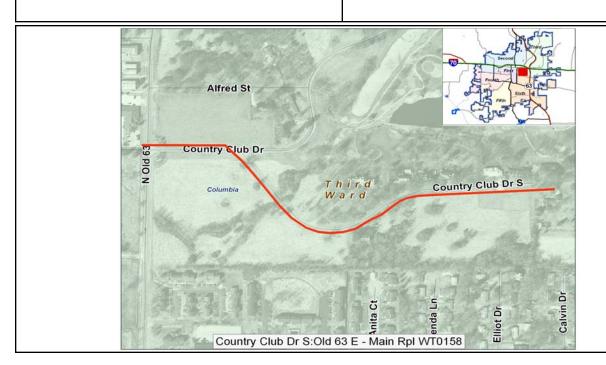
Funding, weather, easement acquisition. This project is estimated to cost \$208,000.

Eligible Funding Sources:

Enterprise revenue, 2008 bond issue

Master Plan:

FY Eligible Funding Sources Amount



Drill Alluvial Well #16 - WT0134	Ward	Begin Design	Begin Construction
	Citywide	2014	2015
Description: Drill an additional alluvial well in the McBaine	Eligible for Percent fo	r Arts?	No
Bottoms.	Current Funding Requ	ıest:	\$0
	Total Appropriated:		\$350,000
	Total City Project Cos	t:	\$350,000
	Est. Project Balance:	10/01/2014	\$330,000

Current Status:

10-16-2014 Property owner accepted our offer. Sales contract mailed 9/8/14, waiting for signed contract. Bidding for 16, 17, & 18 expected following property acquisition

Factors Effecting Timing/Completion of Project:

Funding, weather, and bid process

Eligible Funding Sources:

Enterprise revenue, new bond issue

FY	Eligible Funding Sources	Amount
----	--------------------------	--------



Drill Alluvial Wells #17 and #18 - WT0138

Description:

Project to drill two new alluvial supply wells-#17 and #18- in the McBaine Bottoms.

Ward	Begin Design	Begin Construction
Citywide	2010	2015
Eligible for Percent for Arts?		No
Current Funding Request:		\$0
Total Appropriated:		\$700,000
Total City Project Cost:		\$700,000
Est. Project Balance: 10/01/2014		\$689,015

Current Status:

10-16-2014 Property owner accepted our offer. Sales contract mailed 9/8/14, waiting for signed contract. Bidding for 16, 17, & 18 expected following property acquisition

Factors Effecting Timing/Completion of Project:

Funding, weather, bid process

Eligible Funding Sources:

Enterprise revenue, 2008 bond issue

FY	Eligible Funding Sources	Amount
----	--------------------------	--------



GL: Burnam/Rollins/Providence	Intrsctn
MR WT0184	

Project to relocate 270 feet of water main at the intersection of Burnam, Rollins and Providence in conjunction with street relocation plan.

Ward	Begin Design	Begin Construction
1 & 5 2014		2015
Eligible for Percent for Arts?		No
Current Funding Request:		\$0
Total Appropriated:		\$43,200
Total City Project Cost:		\$43,200
Est. Project Balance: 10/01/2014		\$43,200

Current Status:

Street plans required before preliminary design can begin. Must partner with concurrent road project.

Factors Effecting Timing/Completion of Project:

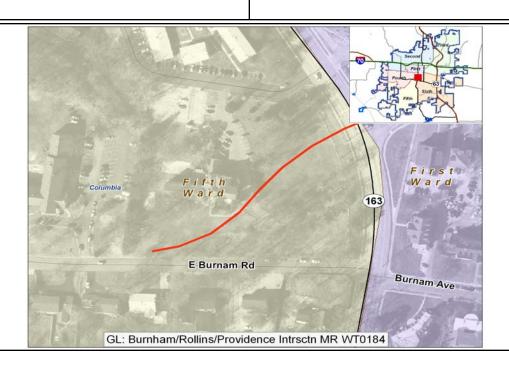
Timing of road work, easements, funding, weather

Eligible Funding Sources:

Enterprise revenue, new bond issue

Master Plan:

FY Eligible Funding Sources Amount



Close loop by installing approximately 570 feet of main across I-70.

Ward	Begin Design	Begin Construction
1 & 2	2010	2015
Eligible for Percent for Arts?		No
Current Funding Request:		\$0
Total Appropriated:		\$598,000
Total City Project Cost:		\$598,000
Est. Project Balance: 10/01/2014		\$474,402

Current Status:

9-16-2014 PIP Complete- Final Documents being prepared for bid in FY 2015.

Factors Effecting Timing/Completion of Project:

Funding, weather

Eligible Funding Sources:

Enterprise revenue, new bond issue

FY	Eligible Funding Sources	Amount
----	--------------------------	--------



Well & Pump Station Control WT0264	Ward	Begin Design	Begin Construction
		2014	2015
Description: Control upgrades for wells and pump stations.	Eligible for Percent for Ar Current Funding Request		No \$0
	Total Appropriated:		\$120,000
	Total City Project Cost:		\$120,000
	Est. Project Balance: 10/0	1/2014	\$120,000

Current Status:

Master Plan:

10-13-2014 New PLCs have been purchased and in the process of being installed. Upgrades to radio communication equipment to wells beginning.

Factors Effecting Timing/Completion of Project:

Eligible Funding Sources:	FY_	Eligible Funding Sources	Amount	



WTP Condition Assessment & Upgrades - WT0147

Description:

Initial part of this project will be a detailed assessment of the water treatment plant. This is necessary prior to expansion of capacity at the plant. Assessment phase is estimated at \$250,000.

Ward	Begin Design	Begin Construction
System-Wide	2010	2015
Eligible for Percent for Arts?		No
Current Funding Request:		\$0
Total Appropriated:		\$250,000
Total City Project Cost:		\$250,000
Est. Project Balance: 10/01/2014		\$250,000

Current Status:

9-15-2014 - Three firms shortlisted for interviews. Interviews and selection to be conducted on October 16.

Factors Effecting Timing/Completion of Project:

Funding, availability of equipment and contractors

Eligible Funding Sources:

Enterprise Revenue - New Bond Issue

FY	Eligible Funding Sources	Amount
----	--------------------------	--------



Detail Project Pages

3-5 Years

Booster Chlorination at ASR's - WT0238

Description:

Additional onsite Chlorination facilities at Deep Wells 8 and 10, allowing for full utilization of Aquifer Storage Recovery Well's available water output.

Ward	Begin Design	Begin Construction
4	2017	2018
Eligible for Percent for Arts?		No
Current Funding Request:		\$660,000
Total Appropriated:		\$0
Total City Project Cost:		\$660,000
Est. Project Balance: 10/01/2014		\$0

Current Status:

10/1/14 - Future project to add chlorination at Aquifer Storage & Recovery wells. Planned for FY18.

Factors Effecting Timing/Completion of Project:

funding

Eligible Funding Sources:

Future Ballot

FY	Eligible Funding Sources	Amount
2017	Future Ballot	\$330,000
2018	Future Ballot	\$330,000
		\$660,000



Brown Station Rd - Stark Av to Mojave Ct -	Ward	Begin Design	Begin Construction
WT0241	3	2017	2017
Description: Water Main in conjunction with roadway improvements	Eligible for Percent for Current Funding Req		No \$337,875
	Total Appropriated:		\$0
	Total City Project Cost:		\$337,875
	Est. Project Balance: 10/01/2014		\$0

Current Status:

Proposed

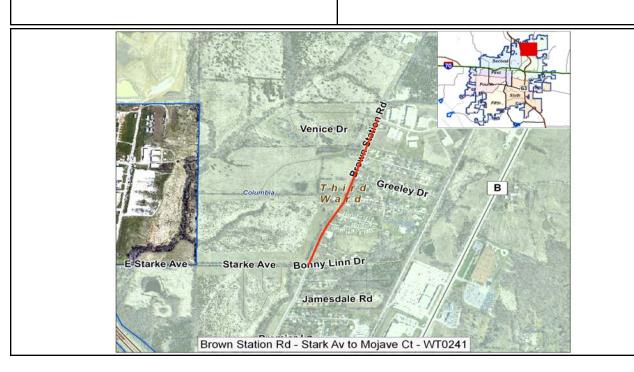
Factors Effecting Timing/Completion of Project:

funding

Eligible Fu	ındina	Sources:
-------------	--------	----------

Future Ballot

FY	Eligible Funding Sources	Amount
2017	Future Ballot	\$337,875
		\$337 875



Clinkscales/Manor Replacement-4,000 FT-WT0248

Description:

Upgrade of 1300 ft of Clinkscales Rd Water Main from 6" to 12", and 2700 ft of Manor Dr. Water Main from 6" to 8" starting from Ash St. to Rollins Rd.

Ward	Begin Design	Begin Construction
1 & 4	2018	2018
Eligible for Percent for Arts?		No
Current Funding Request:		\$861,300
Total Appropriated:		\$0
Total City Project Cost:		\$861,300
Est. Project Balance: 10/01/2014		\$0

Current Status:

Proposed

Factors Effecting Timing/Completion of Project:

funding

Eligible Funding Sources:

Future Ballot

FY	Eligible Funding Sources	Amount
2018	Future Ballot	\$861,300
		\$861,300



DT: 6th St: Broadway to	Elm Main Upgrade
WT0177	

Project to upgrade 1,150 feet of main on Sixth St from Broadway to Elm.

Ward	Begin Design	Begin Construction
1	2017	2017
Eligible for Percent for Arts?		No
Current Funding Request:		\$255,000
Total Appropriated:		\$0
Total City Project Cost:		\$255,000
Est. Project Balance: 10/01/2014		\$0

Current Status:

Proposed

Factors Effecting Timing/Completion of Project:

Funding, weather

Eligible Funding Sources:

future ballot

FY	Eligible Funding Sources	Amount
2017	Future Ballot	\$255,000
		\$255,000



DT: 7th St: Broadway to Ash Main R	pΙ
WT0166	

Main replacement by installing approximately 750 feet of main.

Ward	Begin Design	Begin Construction
1	2018	2018
Eligible for Percent for Arts?		No
Current Funding Request:		\$147,000
Total Appropriated:		\$0
Total City Project Cost:		\$147,000
Est. Project Balance: 10/01/2014		\$0

Current Status:

Proposed

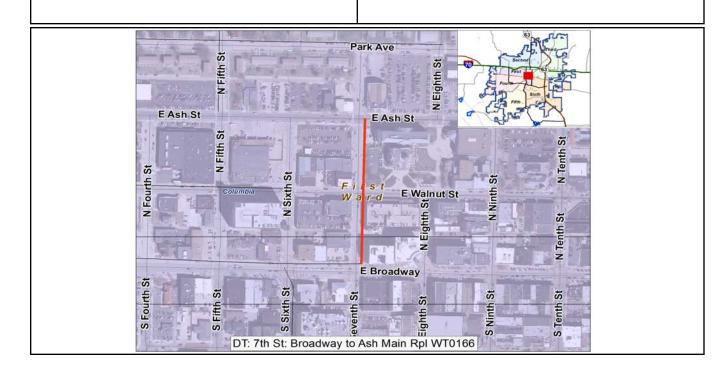
Factors Effecting Timing/Completion of Project:

Funding, weather

Eligible Funding Sources:

Enterprise revenue, new bond issue

FY	Eligible Funding Sources	Amount
2018	Future Ballot	\$147,000
		\$147,000



Detail Project Pages

696

DT: Paquin Av: Hitt to College Main Upgrade WT0176

Description:

Project to upgrade 1,000 feet of main on Paquin Ave from Hitt to College.

Ward	Begin Design	Begin Construction
1	2017	2017
Eligible for Percent for Arts?		No
Current Funding Request:		\$190,000
Total Appropriated:		\$0
Total City Project Cost:		\$190,000
Est. Project Balance: 10/01/2014		\$0

3-5 Years

Current Status:

Proposed

Factors Effecting Timing/Completion of Project:

Funding, weather

Eligible Funding Sources:

future ballot

FY	Eligible Funding Sources	Amount
2017	Future Ballot	\$190,000
		\$190,000



DT: Walnut: Providence to 6th N	⁄lain
Upgrade WT0181	

Project to upgrade 950 feet of main on Walnut from Providence to 6th St.

Ward	Begin Design	Begin Construction
1	2018	2018
Eligible for Percent for Arts?		No
Current Funding Request:		\$227,500
Total Appropriated:		\$0
Total City Project Cost:		\$227,500
Est. Project Balance: 10/01/2014		\$0

Current Status:

Proposed

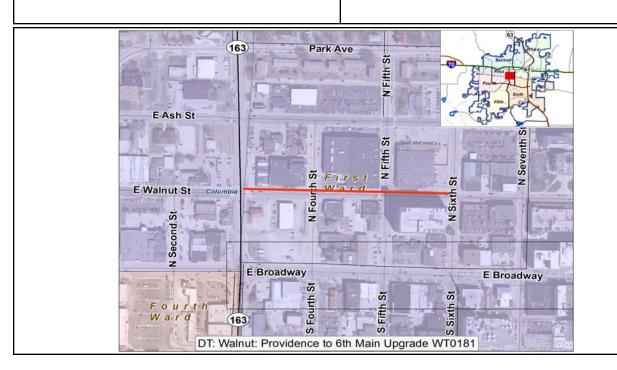
Factors Effecting Timing/Completion of Project:

Funding, weather

Eligible Funding Sources:

future ballot

l	FY	Eligible Funding Sources	Amount
ı	2018	Future Ballot	\$227,500
ı			\$227 500



Garth Main Replacement - 2,800 FT -	
WT0247	

Upgrade of 2800 ft of Garth Ave Water Main from 6" to 12" from Texas Ave to Thurman St.

Begin Ward Design		Begin Construction
2	2017	2017
Eligible for Percent for Arts?		No
Current Funding Request:		\$840,000
Total Appropriated:		\$0
Total City Project Cost:		\$840,000
Est. Project Balance: 10/01/2014		\$0

Current Status:

Proposed

Factors Effecting Timing/Completion of Project:

Eligible Funding Sources:

future ballot

FY Eligible Funding Sources

2017 Ent Rev

2017 Future Ballot

\$300,000 \$540,000 \$840,000



Highway Crossings - WT0119	Ward	Begin Design	Begin Construction
	2 & 3	2017	2017
Description: Project to install or replace large distribution mains	Eligible for Percent for Arts?		No
under major highways.	Current Funding Requ	est:	\$400,000
	Total Appropriated:		\$450,000
	Total City Project Cost	:	\$850,000
	Est. Project Balance: 1	0/01/2014	\$450,000

Current Status:

Planned for FY 2017. Possibility of completion with future proposed MoDot projects.

Factors Effecting Timing/Completion of Project:

MoDoT final plans and system requirements, funding

Eligible Funding Sources:	FY	Eligible Funding Sources	Amount
Enterprise revenue, future ballot	2015	Ent Rev	\$200,000
,	2016	Ent Rev	\$200,000
	2017	Ent Rev	\$200,000
Master Plan:			\$600,000



Lime Softening Residual Discharge Pipe - WT0234

Description:

10,000 feet of 6" main for lime softening residuals to discharge to the Missouri river.

Ward	Begin Design	Begin Construction
Outside City Limits	2016	2017
Eligible for Percent for Arts?		No
Current Funding Request:		\$1,000,000
Total Appropriated:		\$150,000
Total City Project Cost:		\$1,150,000
Est. Project Balance: 10/0	01/2014	\$49,088

Current Status:

10-13-2014 - Economic feasibility study submitted to Missouri DNR 9/17/2014. Researching legal firms to help us support this project.

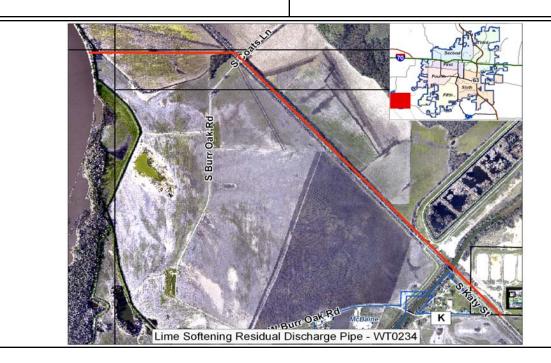
Factors Effecting Timing/Completion of Project:

funding

Eligible Funding Sources:

Enterprise Revenue

FY	Eligible Funding Sources	Amount
2017	Ent Rev	\$1,000,000
2016	PYA Ballot	\$1,000,000
		\$2,000,000



\$0

Detail

il Project Pages	3-5
------------------	-----

Main Adjustment-Forum Blvd Improvements-WT0253	Ward	Begin Design	Begin Construction
•	4 & 5	2019	2019
Description: Water Main adjustments coinciding with roadway	Eligible for Percent for Arts?		No
improvements	Current Funding Requ	uest:	\$45,000
	Total Appropriated:		\$0
	Total City Project Cos	st:	\$45,000

Current Status:

Proposed

Factors Effecting Timing/Completion of Project:

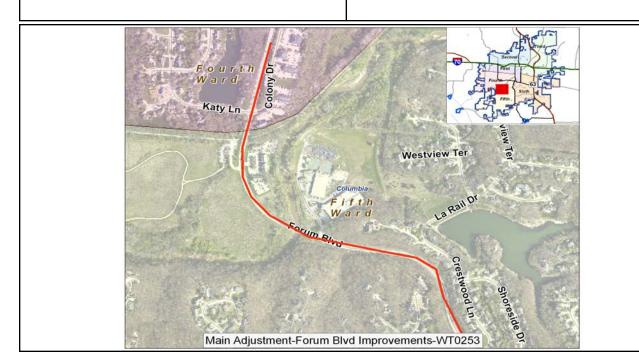
Based on road improvements on Forum Blvd. Will be funded from existing funds in WT0125 (Annual Main relocation for streets and highways)

Eliaible	Funding	Sources:
----------	---------	----------

Enterprise Revenue

FY	Eligible Funding Sources	Amount
2019	PYA - various	\$45,000
		\$45,000

Est. Project Balance: 10/01/2014



Main Adjustment-Nifong E	Blvd
Improvements-WT0256	

Main adjustments coinciding with Nifong Blvd roadway improvements from Bethel St. to Vawter School Rd.

Ward	Begin Design	Begin Construction
5	2019	2019
Eligible for Percent for Arts?		No
Current Funding Request:		\$250,000
Total Appropriated:		\$0
Total City Project Cost:		\$250,000
Est. Project Balance: 10/01/2014		\$0

Current Status:

Proposed

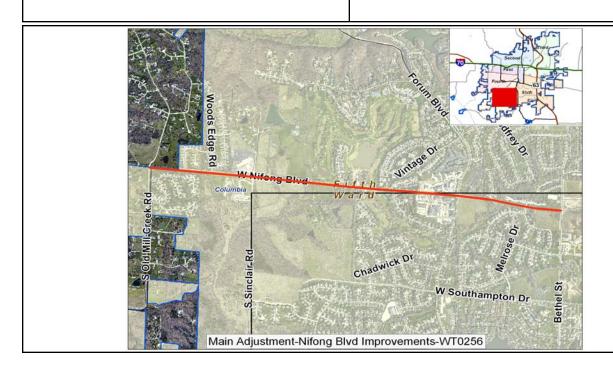
Factors Effecting Timing/Completion of Project:

Depends on road improvements for Nifong Blvd. Will be funded from existing funding in WT0125 (Annual main relocation for streets and highways)

Eligible Funding Sources:

Enterprise Revenue

FY	Eligible Funding Sources	Amount	
2019	PYA - various	\$250,000	
		\$250,000	



NC: 4th St: Hickman-Wilkes Main	Rpl
WT0170	

Main replacement by installing approximately 800 feet of main.

Ward	Begin Design	Begin Construction
1	2019	2019
Eligible for Percent for A	No	
Current Funding Request:		\$147,000
Total Appropriated:		\$0
Total City Project Cost:		\$147,000
Est. Project Balance: 10/01/2014		\$0

Current Status:

Proposed

Factors Effecting Timing/Completion of Project:

Funding, weather

Eligible Funding Sources:

future ballot

FY Eligible Funding Sources		Amount	
2019	Future Ballot	\$147,000	
		\$147,000	



NC: Hickman	Av: Providence-Washingtn
MR WT0169	

Main replacement by installing approximately 760 feet of main.

Ward	Begin Design	Begin Construction
1	2019	2019
Eligible for Percent for A	No	
Current Funding Request:		\$147,000
Total Appropriated:		\$0
Total City Project Cost:	\$147,000	
Est. Project Balance: 10	\$0	

Current Status:

Proposed

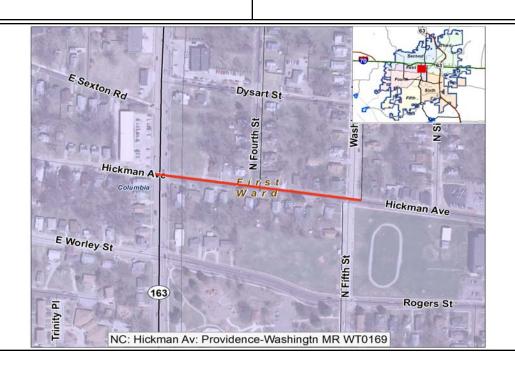
Factors Effecting Timing/Completion of Project:

Funding, weather

Eligible Funding Sources:

future ballot

FY	Eligible Funding Sources	Amount
2019	Future Ballot	\$147,000
		\$147,000



NC: Wilkes Blvd:	Providence-Washingtn
MR WT0168	

Main replacement by installing approximately 750 feet of main.

Ward	Begin Design	Begin Construction
1	2018	2018
Eligible for Percent for A	No	
Current Funding Request:		\$140,000
Total Appropriated:		\$0
Total City Project Cost:	\$140,000	
Est. Project Balance: 10	\$0	

Current Status:

Proposed

Factors Effecting Timing/Completion of Project:

Funding, weather

Eligible Funding Sources:

future ballot

FY	Eligible Funding Sources	Amount
2018	Future Ballot	\$140,000
		\$140,000



Detail Project Pages

3-5 Years

Old Hwy	63 N	&	McAlester	Loop	Closure -
WT0240					

Description:

McAlester St. to Ammonette St., 1500 ft of 8" Water Main to close the loop and improve fire flows.

Ward	Begin Design	Begin Construction
3	2017	2017
Eligible for Percent for A	No	
Current Funding Request:		\$255,000
Total Appropriated:		\$0
Total City Project Cost:		\$255,000
Est. Project Balance: 10/01/2014		\$0

Current Status:

Proposed

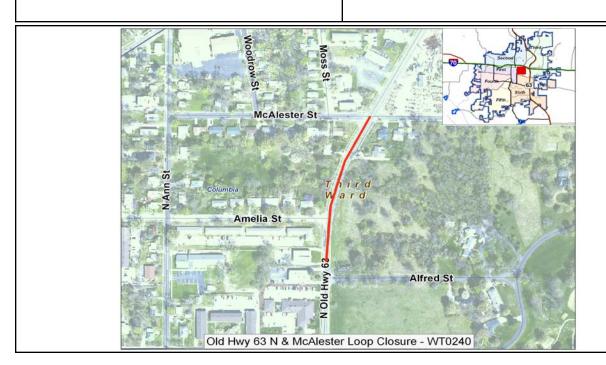
Factors Effecting Timing/Completion of Project:

funding

Eligible Funding Sources:

Future Ballot

FY	Eligible Funding Sources	Amount
2017	Future Ballot	\$255,000
		\$255,000



Parkade Blvd Main	Replacement -3,600 FT-
WT0246	

Upgrade of 3600 ft of Water Main on Parkade Blvd from 6" to 8" from Garth Ave curving around to Texas Ave.

Ward	Begin Design	Begin Construction
2	2019	2019
Eligible for Percent for A	No	
Current Funding Request:		\$856,800
Total Appropriated:		\$0
Total City Project Cost:		\$856,800
Est. Project Balance: 10/01/2014		\$0

Current Status:

Proposed

Factors Effecting Timing/Completion of Project:

funding

Eligible Funding Sources:

Enterprise Revenue and Future Ballot

FY	Eligible Funding Sources	Amount
2019	Ent Rev	\$300,000
2019	Future Ballot	\$556,800
		\$856.800



Detail Project Pages

Stadium Crossing @ Audubon - WT0250	Ward	Begin Design	Begin Construction
	6	2018	2018
Description: Install 8" Crossing at Audubon and East Point Dr.	Eligible for Percent f	for Arts?	No
under Stadium Blvd. in conjunction with planned	Current Funding Red	quest:	\$115,600
intersection improvments	Total Appropriated:		\$0
	Total City Project Co	ost:	\$115,600
	Est. Project Balance	: 10/01/2014	\$0

Current Status:

Proposed

Factors Effecting Timing/Completion of Project:

funding

Eligible Funding Sources:

Future Ballot

FY	Eligible Funding Sources	Amount
2018	Future Ballot	\$115,600
		\$115,600



Detail Project Pages

3-5 Years

Waco Rd - Brown Station to Oakland - WT0251	Ward	Begin Design	Begin Construction
	3	2017	2018
scription: ter Main in conjunction with roadway Eligible for Percent for Arts?		No	
improvements	Current Funding Requ	uest:	\$1,170,000
	Total Appropriated:		\$0
	Total City Project Cos	st:	\$1,170,000
	Est. Project Balance:	10/01/2014	\$0

Current Status:

Proposed

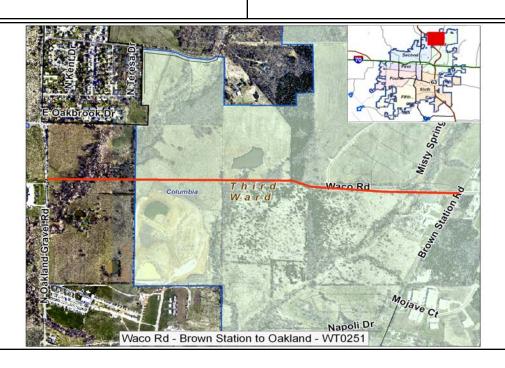
Factors Effecting Timing/Completion of Project:

funding

Eligible Funding Sources:

Future Ballot

FY	Eligible Funding Sources	Amount
2017	Future Ballot	\$500,000
2018	Future Ballot	\$670,000
		\$1.170.000



Waco Rd - Route B to Rogers - WT0252	Ward	Begin Design	Begin Construction
	3	2018	2019
Description: Water Main in conjunction with roadway improvements	Eligible for Percent for Arts? Current Funding Request:		No \$1,008,000
	Total Appropriated:		\$0
	Total City Project Cost:		\$1,008,000
	Est. Project Balance: 10/0	1/2014	\$0

Current Status:

Proposed

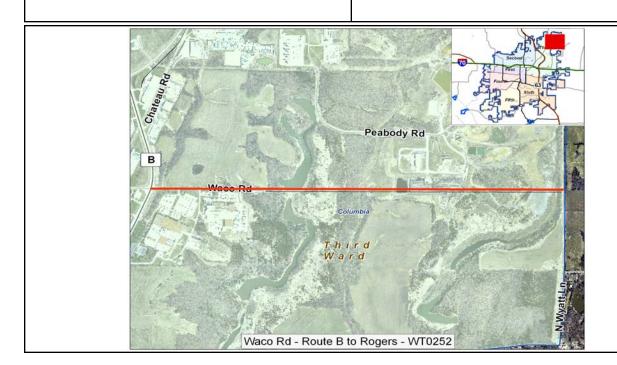
Factors Effecting Timing/Completion of Project:

funding

Eligible Funding Sources:

Enterprise Revenue and Future Ballot

FY	Eligible Funding Sources	Amount
2019	Ent Rev	\$300,000
2018	Future Ballot	\$408,000
2019	Future Ballot	\$300,000
		\$1,008,000



3-5 Years

Water Treatment Plant Upgrade - Phase 1 - WT0236

Description:

Critical plant upgrades coinciding with Carollo Water Plant Expansion Study findings, required to be phased prior to a full capacity expansion.

Ward	Begin Design	Begin Construction
Outside City Limits	2017	2018
Eligible for Percent for Arts?		No
Current Funding Request:		\$32,000,000
Total Appropriated:		\$0
Total City Project Cost:		\$32,000,000
Est. Project Balance: 10/01/2014		\$0

Current Status:

Proposed

Factors Effecting Timing/Completion of Project:

funding

Eligible Funding Sources:

Future Ballot

FY	Eligible Funding Sources	Amount
2017	Future Ballot	\$18,600,000
2018	Future Ballot	\$13,400,000
		\$32,000,000



16"	Main -	Barberry to	Worley -	4,300	FT -
WT	0244				

Description:

16" Water Main from Barberry to Worley, crossing I-70 then along Silvey St. forming a loop closure.

Ward	Begin Design	Begin Construction
1 & 2	2021	2021
Eligible for Percent for Arts?		No
Current Funding Reques	st:	\$1,400,000
Total Appropriated:		\$0
Total City Project Cost:		\$1,400,000
Est. Project Balance: 10/01/2014		\$0

Current Status:

Proposed

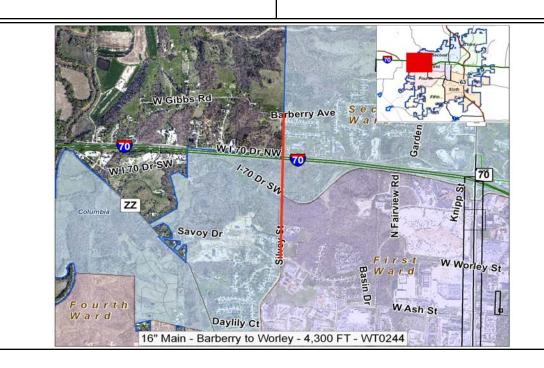
Factors Effecting Timing/Completion of Project:

funding

Eligible Funding Sources:

Future Ballot

FY	Eligible Funding Sources	Amount
2021	Future Ballot	\$1,400,000
		\$1,400,000



16" Transmission Main to Prathersville Tank-WT0242

Description:

West Ash Pump Station North to Prathersville Tank, Transmission Main identified and recommended in 2008 Jacobs Eng Long Range Study.

Ward	Begin Design	Begin Construction
1 & 2	2017	2020
Eligible for Percent for Arts?		No
Current Funding Reques	st:	\$9,500,000
Total Appropriated:		\$0
Total City Project Cost:		\$9,500,000
Est. Project Balance: 10	/01/2014	\$0

Current Status:

Proposed

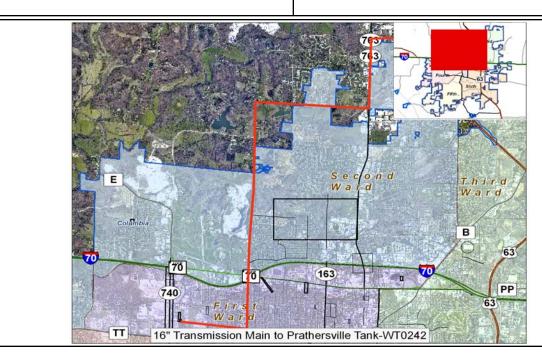
Factors Effecting Timing/Completion of Project:

funding

Eligible Funding Sources:

Enterprise Revenue and Future Ballot

FY	Eligible Funding Sources	Amount
2020	Ent Rev	\$400,000
2017	Future Ballot	\$2,000,000
2018	Future Ballot	\$2,000,000
2019	Future Ballot	\$3,000,000
2020	Future Ballot	\$2,100,000
		\$9,500,000



2MG Elevated Storage - Prathersville -
WT0243

Description:

New Elevated Storage Tank identified in Jacobs Eng 2008 Long Range Study.

Ward	Begin Design	Begin Construction
2	2020	2021
Eligible for Percent for Arts?		No
Current Funding Request:		\$7,700,000
Total Appropriated:		\$0
Total City Project Cost:		\$7,700,000
Est. Project Balance: 10/01/2014		\$0

Current Status:

Proposed

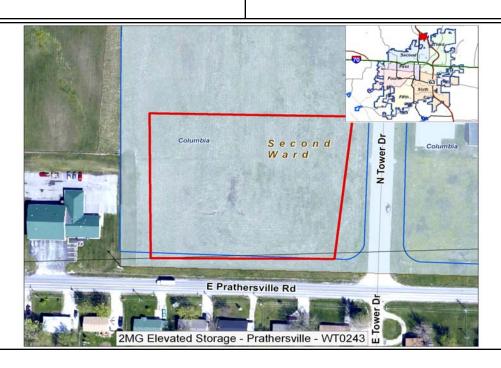
Factors Effecting Timing/Completion of Project:

funding

Eligible Funding Sources:

Future Ballot, Enterprise Revenue

FY	Eligible Funding Sources	Amount
2021	Ent Rev	\$400,000
2020	Future Ballot	\$2,000,000
2021	Future Ballot	\$5,300,000
		\$7,700,000



Bingham Road - Phase II - WT0254	Ward	Begin Design	Begin Construction
	5	2020	2020
Description: Upgrade 1600 ft of Bingham Rd, 6" Water Main from	Eligible for Percent f	or Arts?	No
Brandon Rd. to Wayne Rd.	Current Funding Rec	quest:	\$270,000
	Total Appropriated:		\$0
	Total City Project Co	st:	\$270,000
	Est. Project Balance	: 10/01/2014	\$0

Current Status:

Proposed

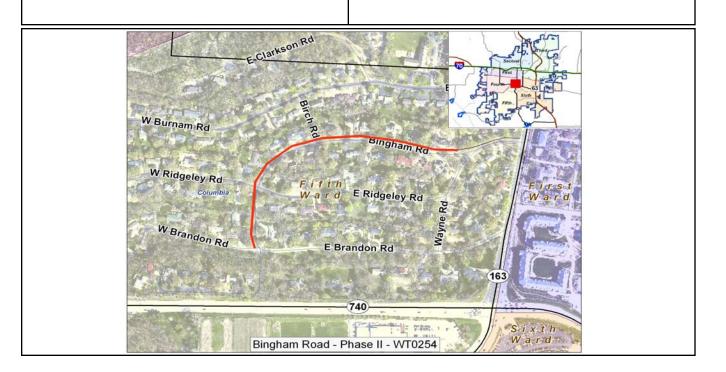
Factors Effecting Timing/Completion of Project:

funding

Fligib	le Fun	dina	Sour	coc.

Future Ballot

FY	Eligible Funding Sources	Amount
2020	Future Ballot	\$270,000
		\$270,000



Bus Loop - Phase 5 - 3,800' Main Replace	-
WT0199	

Description:

Project to replace 3,800' of main on Business Loop 70 - Phase 5.

Ward	Begin Design	Begin Construction
1 2020		2021
Eligible for Percent for Arts?		No
Current Funding Request:		\$1,322,000
Total Appropriated:		\$0
Total City Project Cost:		\$1,322,000
Est. Project Balance: 10/01/2014		\$0

Current Status:

10/1/14- Proposed FY 2020

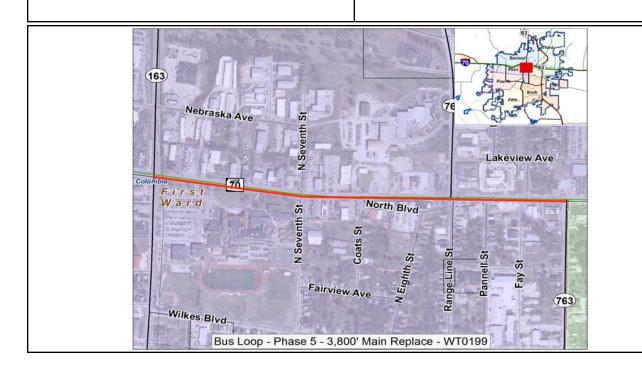
Factors Effecting Timing/Completion of Project:

Funding, easements, weather

Eligible Funding Sources:

Enterprise revenue, new bond issue

FY	Eligible Funding Sources	Amount
2020	Future Ballot	\$1,322,000
		\$1,322,000



Bus Loop - Phase 6A - 3,200' Main Replace - WT0200	Ward	Begin Design	Begin Construction
	3	2021	2022
Description: Project to replace 3,200' of main on Business Loop 70 - Phase 6A.	Eligible for Percent for Arts? Current Funding Request:		No \$1,158,000
	Total Appropriated:		\$0
	Total City Project Cos	st:	\$1,158,000
	Est. Project Balance:	10/01/2014	\$0

Current Status:

10/1/14- Proposed FY 2021

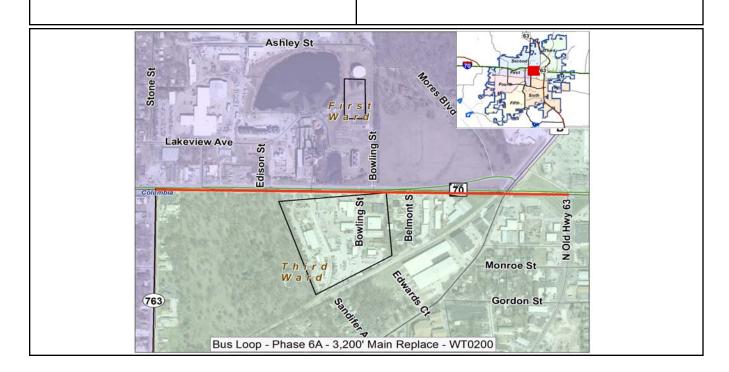
Factors Effecting Timing/Completion of Project:

Funding, easements, weather

Eligible Funding Sources:

Enterprise revenue, new bond issue

FY	Eligible Funding Sources	Amount
2021	Future Ballot	\$1,158,000
		\$1.158.000



Convert Constant	Speed	Pumps	to
Variable WT0145			

Description:

Install new variable drive pumps to convert the existing constant drive pumps at the West Ash pumping station.

Ward	Begin Design	Begin Construction
System-Wide	2021	2021
Eligible for Percent for Arts?		No
Current Funding Request:		\$880,000
Total Appropriated:		\$0
Total City Project Cost:		\$880,000
Est. Project Balance: 10/01/2014		\$0

Current Status:

Proposed

Factors Effecting Timing/Completion of Project:

Availability of pumps, contractor, and funding

Eligible Funding Sources:

Enterprise Revenue, future ballot

FY	Eligible Funding Sources	Amount
2021	Future Ballot	\$880,000
		\$880,000



DT: Locust: 6th to 8th Main	Upgrade -
WT0175	

Description:

Project to upgrade 620 feet of main on Locust St from 6th St to 8th St.

Ward	Begin Design	Begin Construction
1	2021	2021
Eligible for Percent for Arts?		No
Current Funding Request:		\$118,000
Total Appropriated:		\$0
Total City Project Cost:		\$118,000
Est. Project Balance: 10/01/2014		\$0

Current Status:

Proposed

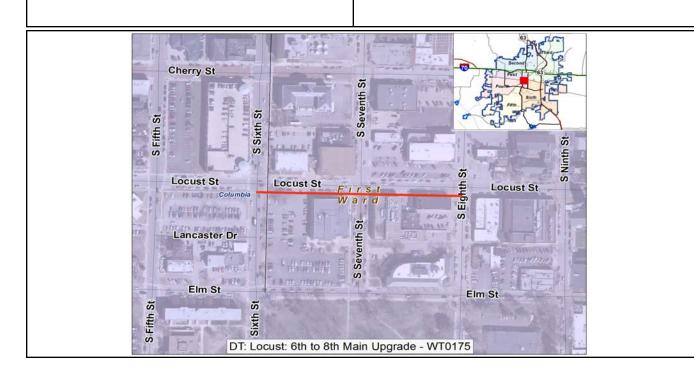
Factors Effecting Timing/Completion of Project:

Funding, weather

Eligible Funding Sources:

Enterprise revenue, future ballot

FY	Eligible Funding Sources	Amount
2021	Future Ballot	\$118,000
		\$118,000



700

DT: Waugh St: Locust to Paquin	Main
Upgrade WT0180	

Description:

Project to upgrade 650 feet of main on Waugh St from Locust to Paquin.

Ward	Begin Design	Begin Construction
1	2020	2020
Eligible for Percent for Arts?		No
Current Funding Request:		\$133,400
Total Appropriated:		\$0
Total City Project Cost:		\$133,400
Est. Project Balance: 10/01/2014		\$0

6-10 Years

Current Status:

Proposed

Factors Effecting Timing/Completion of Project:

Funding, weather

Eligible Funding Sources:

Enterprise revenue, future ballot

FY	Eligible Funding Sources	Amount
2020	Future Ballot	\$133,400
		\$133,400



Gregory Heights District Replacement - WT0255

Description:

Upgrade 1300 ft of Kent and Alan Cir, 750 ft of Gregory Dr, 400 ft of Teresa Dr, 200 ft of Elaine Dr, from 2" to 6" Main. (Total 2650 ft 6" Water Main)

Ward	Begin Design	Begin Construction
Outside City Limits	2021	2021
Eligible for Percent for Arts?		No
Current Funding Request:		\$325,000
Total Appropriated:		\$0
Total City Project Cost:		\$325,000
Est. Project Balance: 10/01/2014		\$0

Current Status:

Proposed

Factors Effecting Timing/Completion of Project:

funding

Eligible Funding Sources:

Future Ballot

FY	Eligible Funding Sources	Amount
2021	Future Ballot	\$325,000
		\$325,000



Mexco Grvl Rd: Manchester-Billy Jean Mr
Rpl WT0179

Description:

Project to upgrade 800 feet of main on Mexico Gravel Rd from Manchester Dr to Billy Jean Dr.

Ward	Begin Design	Begin Construction
Outside City	2020	2020
Eligible for Percent for Arts?		No
Current Funding Request:		\$95,000
Total Appropriated:		\$0
Total City Project Cost:		\$95,000
Est. Project Balance: 10/01/2014		\$0

Current Status:

5-15-2013 - Proposed FY 2020

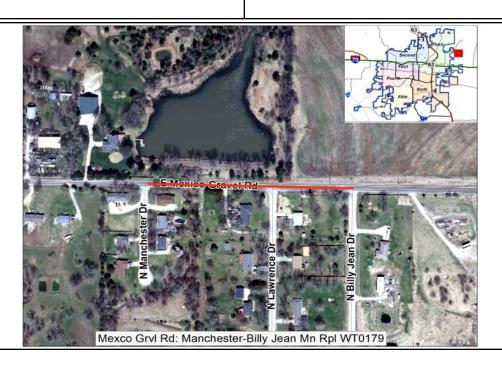
Factors Effecting Timing/Completion of Project:

Funding, weather

Eligible Funding Sources:

Enterprise revenue, future ballot

FY	Eligible Funding Sources	Amount
2020	Future Ballot	\$95,000
		\$95,000



NC: 5th St: Ash-Hickman Main Upgade WT0183	Ward	Begin Design	Begin Construction
	1	2022	2022
Description: Project to upgrade 1,575 feet of main on Fifth St from	Eligible for Percent for Arts?		No
Ash to Hickman.	Current Funding Request:		\$323,000
	Total Appropriated:		\$0
	Total City Project Cost:		\$323,000
	Est. Project Balance: 10/0	01/2014	\$0

Current Status:

Proposed

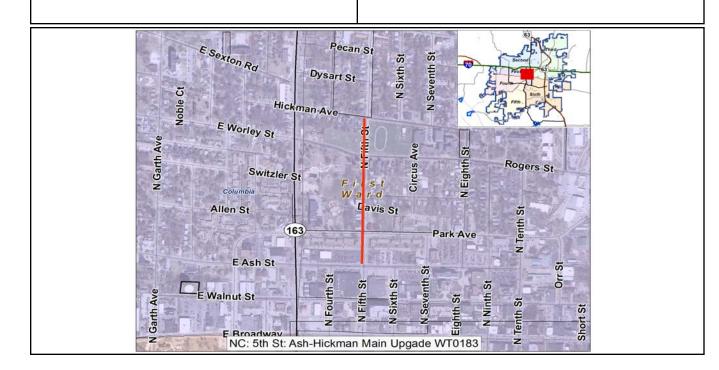
Factors Effecting Timing/Completion of Project:

Funding, weather

Eligible Funding Sources:

Enterprise revenue, future ballot

FY	Eligible Funding Sources	Amount
2022	Unfunded	\$323,000
		\$323,000



NC: Park Av: Providence-8th St Mair	ո Upg
WT0182	

Description:

Project to upgrade 1,700 feet of main on Park Ave from Providence to 8th.

Ward	Begin Design	Begin Construction
1	2022	2022
Eligible for Percent for A	No	
Current Funding Request:		\$407,000
Total Appropriated:		\$0
Total City Project Cost:		\$407,000
Est. Project Balance: 10/01/2014		\$0

Current Status:

Proposed

Factors Effecting Timing/Completion of Project:

Funding, weather

Eligible Funding Sources:

Enterprise revenue, future ballot

FY	Eligible Funding Sources	Amount
2022	Unfunded	\$407,000
		\$407,000



Proctor Dr - Bear Creak to Creasy Springs
WT0257

Description:

Coinciding with road replacement, Proctor Dr, 4100 ft of 6" main replacement, from Bear Creek Dr. to Creasy Springs Rd.

Ward	Begin Design	Begin Construction
2	2022	2023
Eligible for Percent for A	No	
Current Funding Request:		\$992,500
Total Appropriated:		\$0
Total City Project Cost:		\$992,500
Est. Project Balance: 10/01/2014		\$0

Current Status:

Proposed

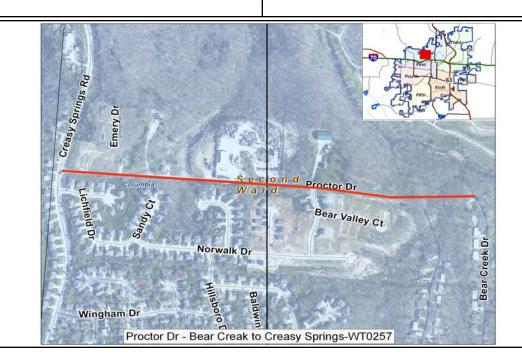
Factors Effecting Timing/Completion of Project:

funding

Eligible Funding Sources:

Enterprise Fund and Future Ballot

FY	Eligible Funding Sources	Amount
2022	Unfunded	\$400,000
2023	Unfunded	\$592,500
		\$992 500



Railroad Capital Projects

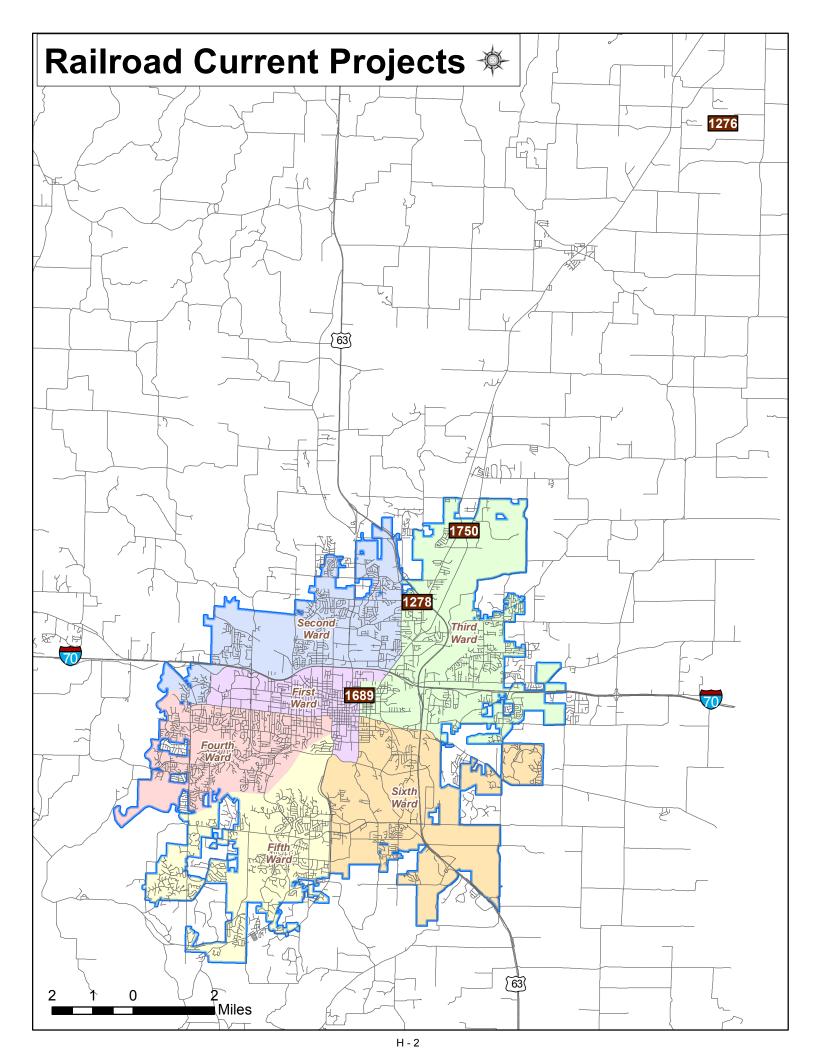
Planning

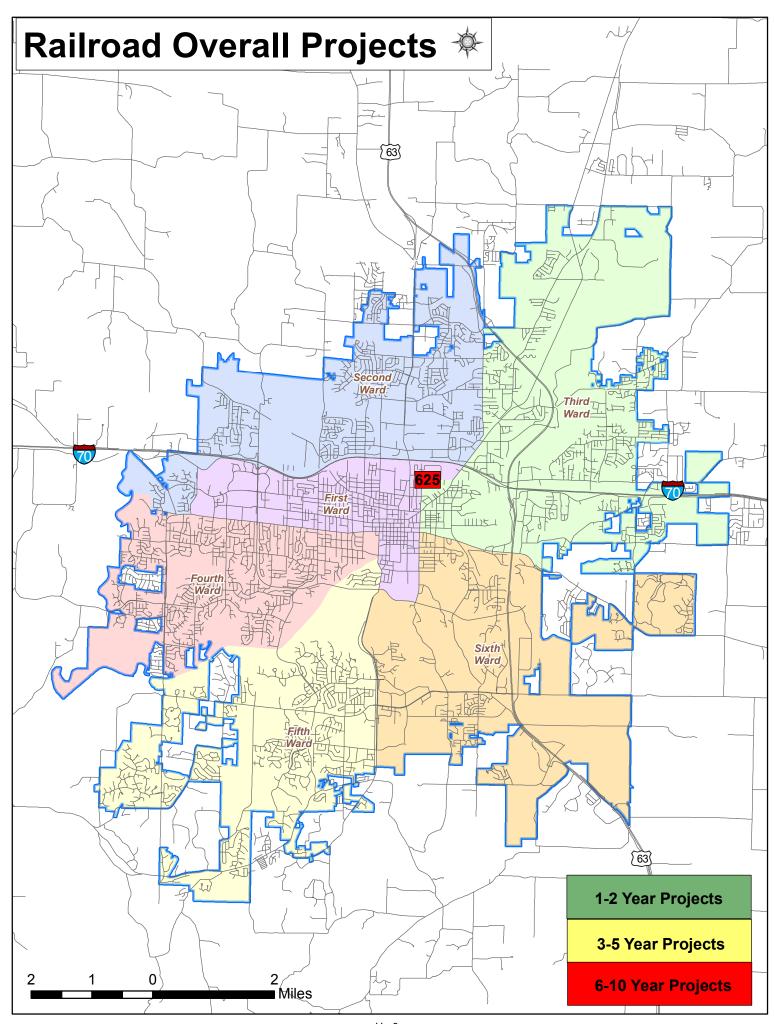
The Capital Improvements Plan (CIP) Budget is updated annually. The CIP is a multi-year plan for capital expansion and replacement of aging facilities and infrastructure. As part of preparing the CIP, the short line railroad is evaluated for adequacy and replacement requirements. The railroad engineering staff develops recommendations for the CIP based on the condition of existing infrastructure, other public projects impacting the railroad, railroad traffic conditions, railroad customer requirements, and railroad operating requirements. These recommendations then go through a review process including the Director of Water & Light, the City Manager, the Railroad Advisory Board (a citizen advisory board), and finally the Columbia City Council.

Various evaluation tools are utilized to make recommendations outlined in the annual CIP. These include evaluation of existing infrastructure condition through routine inspections, review of maintenance records, evaluation and projection of future traffic quantities and types, evaluation of existing and projected operating practices, and use of detailed analytical models to predict failure rates and asset lives.

Funding

Funding for the railroad CIP program is a combination of enterprise revenue, CDBG grants, funding from other governmental entities, and loans from the electric utility.





Rail	Iroad	CIP	Proi	ects
- I V CALL	II Oaa	VIII	1 1 0	CULO

	Project Name	Status	Ward	Begin Construc- tion	Total Appro- priated	Funding Still Needed	Unfunded/ Future Ballot Amount
	Annual						
1 2 3 4	Annual Capital Maintenance - ER0045 [ID: 626] Annual Rail Replacement Program - ER0014 [ID: 627] Annual Surfacing Program - ER0013 [ID: 629] Annual Tie Program - ER0012 [ID: 630]	On-going On-going On-going On-going	3 & Outside City 3 & Outside City 3 & Outside City 3 & Outside City	, ,	\$680,525 \$431,850 \$404,183 \$1,341,634 \$2,858,192	\$0	
	4 Projects				\$2,858,192	\$0	Φ0
	Project Name	Status	Ward	Begin Construc- tion	Total Project Cost	Funding Still Needed	Unfunded/ Future Ballot Amount
	Current						
1 2 3 4	North Browns Station Road Signals - ER0070 [ID: 1750] Replace College Avenue Signals [ID: 1689] RR Bridge - ER0063 [ID: 1278] Treat Timber Bridges - ER0067 [ID: 1276]	Proposed Proposed In Service Proposed	1 & 3 3 Outside City Limit	2014 2013 2010 ts 2014	\$132,200 \$203,000 \$800,000 \$42,000		
	4 Projects				\$1,177,200	\$0	\$0
	6-10 Years						
1	Heuchan Siding - ER0026 [ID: 625]	Proposed	3	2020	\$200,000	\$200,000	
	1 Projects				\$200,000	\$200,000	\$0
	9 Total Projects				\$4,235,392	\$200,000	\$0



Heuchan Siding - ER0026	Ward	Begin Design	Begin Construction
	3	2020	2020
Description: Rehabilitation of Siding at Heuchan Building	Eligible for Percent for Current Funding Requ		No \$200,000
	Total Appropriated:		\$0
	Total City Project Cost	:	\$200,000
	Est. Project Balance: 1	0/01/2014	\$0

Current Status:

10/1/14 - No funding until FY20

Factors Effecting Timing/Completion of Project:

Rail traffic - changes at Power Plant.

Enterprise revenue

FY	Eligible Funding Sources	Amount
2020	Ent Rev	\$200,000
		\$200,000



This Page Intentionally Left Blank

Sanitary Sewer Utility Capital Projects

Planning

The Capital Improvements Plan (CIP) Budget is updated annually. The CIP is a multi-year plan for expansion and rehabilitation/replacement of aging sanitary sewer collection and treatment facilities. As part of preparing the CIP, the sanitary sewer collection and treatment facilities are evaluated for adequacy and replacement requirements. The Public Works Director and sewer utility staff develop recommendations for the CIP. These recommendations are then reviewed by the City Manager and the Columbia City Council.

Various evaluation tools are utilized to make the recommendations outlined in the annual CIP. These include the Sewer Utility Master Plan; modeling the sanitary sewer collection system to evaluate existing system capacity; the impact of future proposed developments and determination of when collection system improvements are necessary; evaluation of customer growth patterns; communication with the Boone County Regional Sewer District regarding inter-connected systems, and the evaluation of the wastewater treatment facility needs.

The sewer utility approved the Sewer Utility Master Plan in January 2007. The Master Plan update outlined the capital improvement projects needed to ensure the sewer utility continues to provide adequate wastewater collection and treatment. The Master Plan update will be utilized to help prepare future sewer utility CIP budgets.

In addition, an active preventive maintenance program is in place to identify problem areas that may require inclusion in the CIP. This program includes:

- 1.) Annual inspection of trunk sewers along major creeks to identify any stream bank erosion problems that could effect the sanitary sewer collection system.
- 2.) Manhole inspection program to identify sewer manholes that need to be repaired or replaced.
- 3.) Internal television inspection of sanitary sewer lines to identify lines that need to be rehabilitated or replaced.

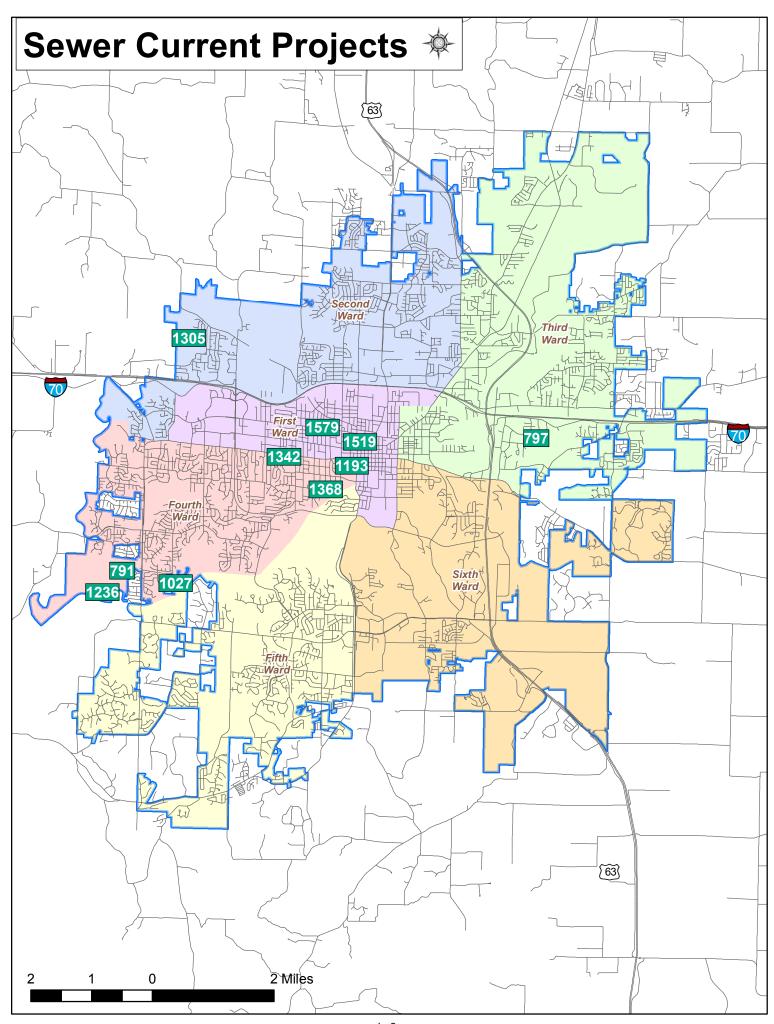
Funding

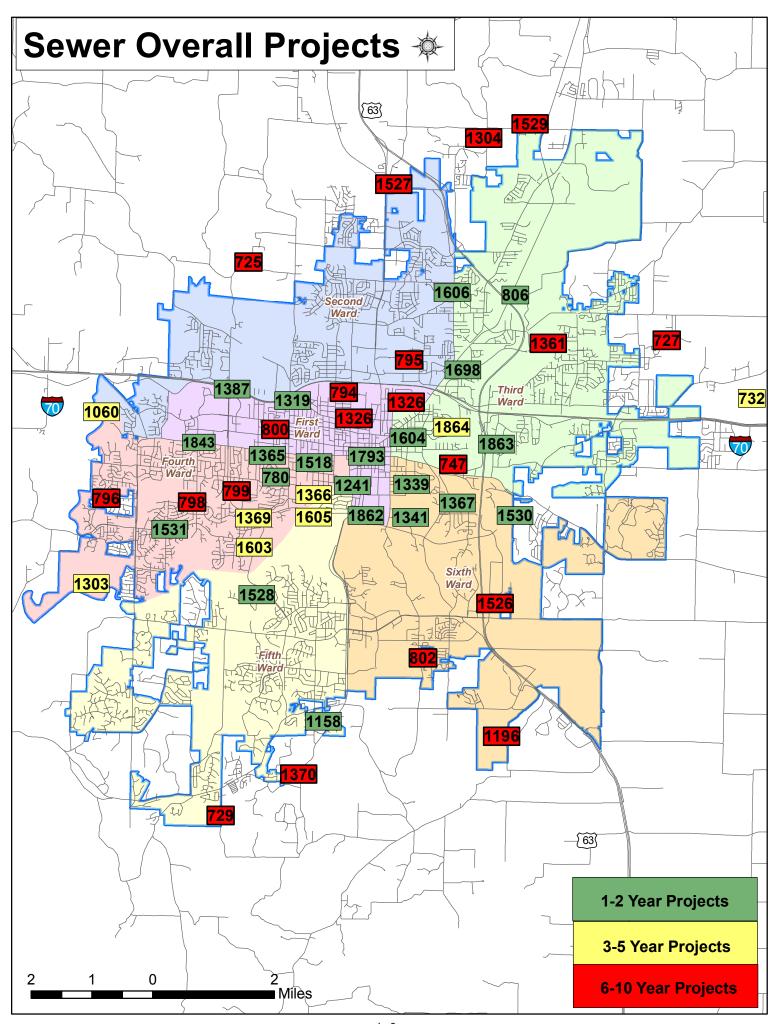
Funding for the sanitary sewer utility CIP program is a combination of revenue bonds and enterprise revenue. In November 2003, Columbia voters approved an \$18.5 million ballot issue for the purpose of improving the city's sewer system. The sewer utility has completed the projects from the November 2003 ballot issue.

On April 8, 2008, Columbia voters approved a \$77 million ballot issue for the purpose of improving the city's sewer system. These improvements include the wastewater treatment plant and collection system improvements. Approximately \$70 million in bonds from the 2008 ballot have been issued.

In FY 2013, Columbia voters approved a \$32 million ballot issue for the primary purpose of rehabilitating the existing sewer collection system to address inflow and infiltration. Funding for continued elimination of private common collector sewer, sewer extensions and digester improvements were also included.

A cost of service study is being conducted in 2014 to determine rates required to sustain and expand the division as the city grows and industry standards and regulations evolve.





				Begin	Total	Funding	_Unfunded/
_	Project Name	Status	Ward	Construc	- Appro- priated	Still Needed	Future Ballo Amount
	Annual						
	nnual 100-Acre Point Trunks Revolving Fd - C43111 [ID: 749] nnual Inflow & Infiltration Program - C43251 [ID: 1718]	On-going	ΔII		\$438,529	\$140,000	£42,000,00
	nnual Inflow & Inflitration Program - C43251 [ID: 1718] nnual Private Common Collectors - C43112 [ID: 752]	On-going On-going	All		\$0 \$48,235	\$2,000,000 \$500,000	\$12,000,00
Α	nnual Sewer Main and Manhole Rehab - C43100 [ID: 753]	On-going			\$5,601,298	\$700,000	\$1,000,00
-	nnual Sewer System Improvements - C43183 [ID: 750]	On-going			\$19,825	\$1,000,000	\$1,500,00
	5 Projects				\$6,107,887	\$4,340,000	\$14,500,00
				Begin Construc	•	Funding Still	Unfunded Future Ball
-	Project Name	Status	Ward	tion	Cost	Needed	Amount
	Current						
	ouglass High School Sewer Relocation C43243 [ID: 1519]	In Service	1	2014	\$175,000		
	Y12 Sewer Main Rehab C43242 [ID: 1579] Y2014 Sewer Main Rehab [ID: 1885]	In Service Construction	Various Various	2012 2014	\$5,087,408 \$750,000		
	ominy Branch Outfall relief Sewer C43210 [ID: 797]	Construction	3	2014	\$4,451,850		
	CCE #12 - Maplewood Drive C43238 [ID: 1368]	In Service	4	2014	\$164,550		
	CCE #15 - Anderson Ave. C43223 [ID: 1193]	In Service	1	2013	\$628,450		
	CCE #19 - Sunset Lane C43227 [ID: 1342]	In Service	4	2012	\$735,000		
	ewer District #165 - Maple Bluff Dr. Area C43207 [ID: 1027] TM WWTP Energize MO Comm [ID: 1481]	Ready to Close In Service	4 4	2011 2012	\$648,000 \$628,725		
	TM WWTP Improvement [ID: 1236]	In Service	4	2012	\$3,000,000		
	alley View Pump Station Interceptor C43233 [ID: 1305]	Ready to Close	2	2012	\$267,000		
٧	/WTP Improvement Project Phase I - C43194 [ID: 791]	In Service	4	2010	\$63,914,991		
	12 Projects			\$	\$80,450,974	\$0	\$
	1-2 Years						
	alvert Drive Sewer Relocation - C43252 [ID: 1698]	Proposed	3	2016	\$220,000	\$200,000	
	BRS - Elm & 6th Street - C43257 [ID: 1863]	Preliminary Design	1	2015	\$2,336,000		
	BRS - Stadium to Elm - C43256 [ID: 1862] BRS to Turner Relief Sewer - C43250 [ID: 1793]	Preliminary Design Proposed	1,4 & 5 1 & 5	2015 2015	\$3,100,000 \$410,000		
	ubbell Drive Sewer Improvement [ID: 1886]	Proposed	1	2015	ψ+10,000		
	orth Grindstone Creek Bank Stabilization C43244 [ID: 1530]	Preliminary Design	6	2015	\$200,000		
	CCE # 3 - Stewart & Medavista - C43198 [ID: 780]	Final Design	4	2015	\$759,000		
	CCE # 8 : Thilly Lathrop C43221 [ID: 1241]	Final Design	4		\$1,350,000		
	CCE #11 - Wilson Street / High Street C43224 [ID: 1339] CCE #14 - Cliff Drive C43239 [ID: 1367]	Construction Construction	6 6	2015 2015	\$205,000 \$329,750		
	CCE #14 - Clili Drive C43239 [ID. 1367] CCE #17 - Wilson Street / Ross Street C43226 [ID: 1341]	Final Design	6	2015	\$329,750		
	CCE #18 - Spring Valley Road C43241 [ID: 1365]	Preliminary Design	4	2016	\$149,000		
Ρ	CCE #24 - St. James & St. Joseph - C43253 [ID: 1604]	Preliminary Design	1	2016	\$154,100	\$119,100	
	CCE #27 - Grace Ellen - C43254 [ID: 1606]	Proposed	2	2016	\$128,000	\$93,000	
	idgeway Cottages [ID: 1319]	Ready to Close	1	2016	\$26,000	\$16,000	
	ewer District #170 - S. Bethel Church Road C43232 [ID: 1158] tadium & I-70 Sewer Relocation C43236 [ID: 1387]	Final Design Preliminary Design	5 2	2015 2016	\$370,380 \$180,000	\$152,764	
	pper Hinkson Creek Outfall Ext. C43213 [ID: 806]	Final Design	3	2015	\$7,650,174	ψ.52,104	
	pper Merideth Branch Stream Bank Stabiliz. C43245 [ID: 1531]	Preliminary Design	4	2015	\$50,000		
	/ Broadway Sewer Improvement - C43259 [ID: 1884]	Bid	1	2015	\$175,000		
	/estwood Avenue Sewer Relocation C43246 [ID: 1518]	Final Design	4	2015	\$195,000	#000	
۷	/oodrail Sewer Replacement Project [ID: 1528]	Preliminary Design	5	2016	\$281,049	\$260,000	
	22 Projects				\$18,558,453	\$840,864	9

Proposed

2019

\$3,544,000

\$3,544,000

1 FBRS - 4th Street - Elm to Rogers/Broadway -C43258 [ID: 1864]

Sewer CIP Projects

	Project Name	Status	Ward	Begin Constru tion	Total c- Project Cost	Funding Still Needed	Unfunded/ Future Ballot Amount
	1 Tojout Hume	Otatas	vvara	tion	0031	Necucu	Amount
	3-5 Years						
2	Henderson Brnch Sewer :Midway Sewer Ext -C43255 [ID: 1060]	Proposed	Outside City	2017	\$2,600,000	\$2,300,000	
3	North Grindstone Outfall Ext. Phase III C43214 [ID: 732]	Final Design	Outside city	2019	\$1,300,000	\$1,140,000	
4	PCCE #16 - Bingham Rd & West Ridgeley Rd C43240 [ID: 1366]		5	2017	\$186,750	\$130,000	
5	PCCE #20 - Ridgemont - C43248 [ID: 1369]	Preliminary Design	4	2017	\$260,000	\$216,000	
6	PCCE #22 - Shannon Place [ID: 1603]	Proposed	4	2019	\$76,400	\$76,400	
7	PCCE #25 - Glenwood & Redbud [ID: 1605]	Proposed	4	2019	\$560,000	\$560,000	
8	WWTP - Digester Complex Improvements [ID: 1303]	Proposed	4	2017	\$4,100,000	\$4,100,000	
	8 Projects				\$12,627,150	\$12,066,400	\$0
	6-10 Years						
1	B-8 Relief Sewer - Rangeline & Vandiver [ID: 794]	Proposed	1, 2 & 3	2021	\$1,600,000	\$1,600,000	\$1,600,000
2	B-9 Relief Sewer - Garth & Vandiver [ID: 795]	Proposed	2	2021	\$600,000	\$600,000	\$600,000
3	C-5 Trunk Relief Swr-Rock Quarry:Nifong-Zoe [ID: 802]	Proposed	6	2021	\$250,000	\$250,000	\$250,000
4	Cow Branch Outfall [ID: 725]	Proposed	Outside City	2023	\$2,850,000	\$2,850,000	\$2,850,000
5	Gans Creek Pump Station Upgrade [ID: 1196]	Proposed	6	2021	\$2,200,000	\$2,200,000	\$2,200,000
6	Haystack Acres Pump Station Interceptor C43230 [ID: 1304]	Preliminary Design	Outside City	2021	\$570,000	\$545,955	
7	Hominy Branch Outfall Ext:LOW Rd-Mxco Grvl [ID: 727]	Proposed	Outside City	2023	\$2,100,000	\$2,100,000	\$2,100,000
8	Little Bonne Femme Regional Pump Station [ID: 729]	Proposed	Not in City	2023	\$7,750,000	\$7,750,000	\$7,750,000
9	Lower Southwest Outfall Relief Sewer [ID: 798]	Proposed	4	2021	\$700,000	\$700,000	\$700,000
	M-2 Interceptor Relief -Merideth Branch Crk [ID: 796]	Proposed	4	2021	\$390,000	\$390,000	\$390,000
	Prathersville Area Sewer District [ID: 1527]	Proposed	Outside City	2021	\$325,000	\$325,000	
	Sewer District #171 - Crites Lane [ID: 1361]	Proposed	3	2022	\$73,000	\$73,000	\$73,000
	Sewer District - Hillcreek Road [ID: 1370]	Proposed	5	2022	\$430,000	\$430,000	\$430,000
	Sexton Road Relief Sewer [ID: 1326]	Proposed	1	2021	\$2,200,000	\$2,200,000	\$2,200,000
	Southwest Trunk #2 Relief Sewer [ID: 799]	Proposed	4	2021	\$700,000	\$700,000	\$700,000
	Stephens Park Sewer Relocation [ID: 747]	Proposed	3	2021	\$90,000	\$90,000	\$90,000
	Upper Bear Creek Sewer Replacement [ID: 1529]	Proposed	3	2021	\$520,000	\$520,000	
	Upper Southwest Outfall Relief [ID: 800]	Proposed	1	2021	\$275,000	\$275,000	\$275,000
19	Woodstock MHP WWTP Interceptor [ID: 1526]	Proposed	6	2021	\$100,000	\$100,000	\$100,000
	19 Projects				\$23,723,000	\$23,698,955	\$22,308,000

\$141,467,464 \$40,946,219 \$36,808,000

66 Total Projects

Calvert Drive Sewer Relocation - C43252	Ward	Begin Design	Begin Construction
	3	2015	2016
Description: Relocate a sanitary sewer that goes under a building.	Eligible for Percent for Arts?		No
Coordinate with storm water project	Current Funding Request:		\$200,000
(Vandiver/Sylvan)	Total Appropriated:		\$20,000
	Total City Project Cost:		\$220,000
	Est. Project Balance: 10/	01/2014	\$20,000

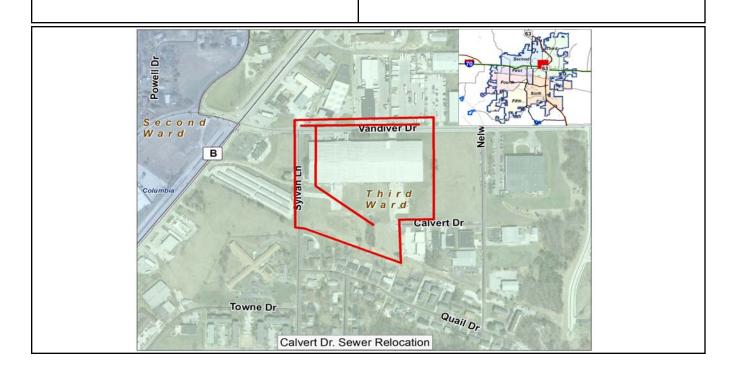
Current Status:

10/14/14: Conceptual. Design will begin when stormwater project funding becomes available. Awaiting 2016 funding and issuance of sewer bonds and receipt of bond proceeds.

Factors Effecting Timing/Completion of Project:

Funding, easements, weather

Eligible Funding Sources:	FY	Eligible Funding Sources	Amount
2014 Ballot	2015	2014 Ballot	\$20,000
	2016	2014 Ballot	\$200,000
			\$220,000
Master Plan:			



FBRS -	Elm &	6th Street	- C43257
--------	-------	------------	----------

Description:

Construct approximately 2,500 linear feet of relief sewers varying in size from 12 to 18 inches along Elm Street and 6th Street

Ward	Begin Design	Begin Construction
1	2014	2015
Eligible for Percent for A	No	
Current Funding Request:		\$0
Total Appropriated:		\$2,336,000
Total City Project Cost:		\$2,336,000
Est. Project Balance: 10/	01/2014	\$1,967,500

1-2 Years

Current Status:

10/14/14: Preliminary design. Awaiting issuance of sewer bonds and receipt of bond proceeds.

Factors Effecting Timing/Completion of Project:

Weather, Easements

Eligible Funding Sources:

Enterprise Revenue, 2014 Ballot

FY	Eligible Funding Sources	Amount
2015	2014 Ballot	\$658,820
		\$658.820

Master Plan:

November 2004



FBRS - Stadium to Elm - C43256

Description:

Construct Approx 4,500 linear feet of 30-inch relief sewer along Flat Branch Creek between Stadium Blvd and Elm Street.

Ward	Begin Design	Begin Construction
1,4 & 5	2014	2015
Eligible for Percent for A	No	
Current Funding Reques	\$0	
Total Appropriated:		\$3,100,000
Total City Project Cost:	\$3,100,000	
Est. Project Balance: 10	\$2,626,071	

Current Status:

10/14/14: Preliminary design. Awaiting issuance of sewer bonds and receipt of bond proceeds.

Factors Effecting Timing/Completion of Project:

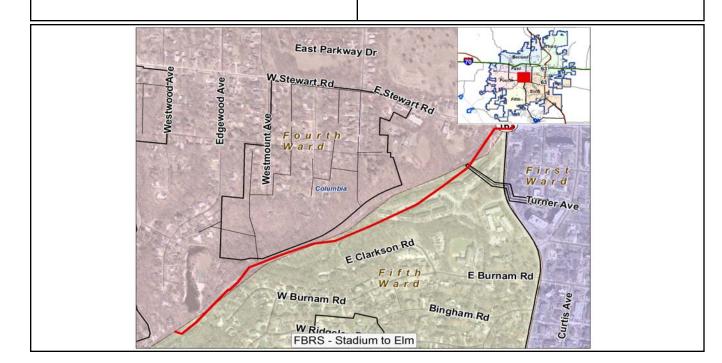
Weather, Easements

Eligible Funding Sources:

Developer fees, Enterprise Revenue, 2014 Ballot

FY	Eligible Funding Sources	Amount
2015	2014 Ballot	\$541,180
		\$541,180

Master Plan: November 2004



FBRS to Turner Relief Sewer - C43250

Description:

Construct approximately 750 linear feet of 18" relief sewer from Flat Branch to Turner.

Ward	Begin Design	Begin Construction
1 & 5	2014	2015
Eligible for Percent for A	No	
Current Funding Reque	\$0	
Total Appropriated:	\$410,000	
Total City Project Cost:		\$410,000
Est. Project Balance: 10	/01/2014	\$392,850

Current Status:

10/1/14: Proposed. Awaiting issuance of sewer bonds and receipt of bond proceeds.

Factors Effecting Timing/Completion of Project:

Funding, weather and easements

Eligible Funding Sources:

2014 Ballot

FY	Eligible Funding Sources	Amount
2015	2014 Ballot	\$210,000
		\$210,000

Master Plan:

Sewer master plan

Fourth Ward Conley Ave	
Columbia First to Ward Ward Fifth Ward Ward	
Flat Branch to Turner Relief Sewer	

Hubbell Drive Sewer Improvement	Ward	Begin Design	Begin Construction
	1	2014	2015
Description: Replace failing private common collector sewer that serves 14 parcels along Hubble Drive	Eligible for Percent for Arts? Current Funding Request:		No \$0
	Total Appropriated:		\$0
	Total City Project Cost:		\$0
	Est. Project Balance: 10/0	01/2014	\$0

Current Status:

10/14/14 - Preliminary Design

Factors Effecting Timing/Completion of Project:

Eligible Funding Sources:	FY	Eligible Funding Sources	Amount
Master Plan:			



North Grindstone Creek Bank Stabilization C43244

Description:

Stabilize approximately 300 linear feet of North Grindstone Creek Bank immediately east of Rustic Road in order to protect the 30-inch diameter North Grindstone Outfall Sewer line.

Ward	Begin Design	Begin Construction
6	2013	2015
Eligible for Percent for Arts?		No
Current Funding Request:		\$0
Total Appropriated:		\$200,000
Total City Project Cost:		\$200,000
Est. Project Balance: 10/01/2014		\$194,794

Current Status:

10/14/14 - Preliminary Design

Factors Effecting Timing/Completion of Project:

Easements, Funding and Weather

Eligible Funding Sources:

Enterprise Revenue

FY	Eligible Funding Sources	Amount
2015	Ent Rev	\$194,794
		\$104.704

Master Plan:

2004 Sewer Master Plan



Est. Project Balance: 10/01/2014

\$601,727

PCCE # 3 - Stewart & Medavista - C43198	Ward	Begin Design	Begin Construction
	4	2012	2015
Description: Eliminate private common collectors from Stewart Road and Medavista Drive between West Boulevard and Spring Valley Road	Eligible for Percent for Arts? Current Funding Request:		No \$0
and Spring Valley Road	Total Appropriated:		\$759,000
	Total City Project Co	st:	\$759,000

Current Status:

10/14/14 - Easement acquisition. Awaiting issuance of sewer bonds and receipt of bond proceeds.

Factors Effecting Timing/Completion of Project:

Easements, weather and funding

Eligible I	Funding	Sources:
------------	---------	----------

2008 & 2014 ballot issue

FY	Eligible Funding Sources	Amount
2015	2014 Ballot	\$100,000
		\$100,000



1-2 Years

PCCE # 8 : Thilly Lathrop C43221	Ward	Begin Design	Begin Construction
	4	2010	2015
Description: Replace failing private common collector	Eligible for Percent for Arts? Current Funding Request:		No \$0
	Total Appropriated:		\$1,350,000
	Total City Project Cost	:	\$1,350,000
	Est. Project Balance: 1	0/01/2014	\$1,192,995

Current Status:

10/14/14 - Preparing to start easement acquisition. Awaiting issuance of sewer bonds and receipt of bond proceeds.

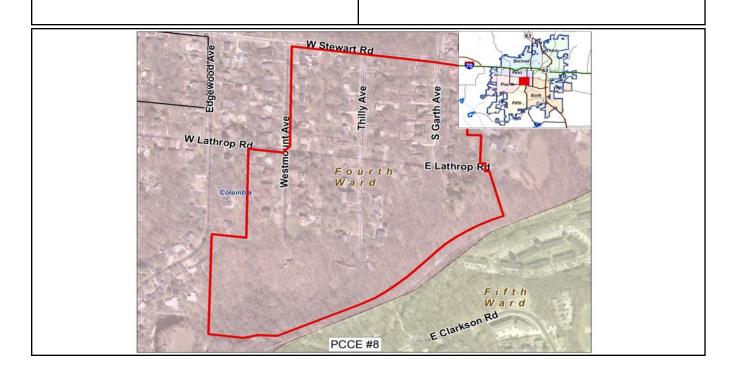
Factors Effecting Timing/Completion of Project:

Funding and easements

Eligible Funding Sources:

2008 & 2014 ballot

FY	Eligible Funding Sources	Amount
2015	2014 Ballot	\$570,000
		\$570,000



1339

\$205,000

\$173,548

PCCE #11 - Wilson Street / High Street C43224	Ward	Begin Design	Begin Construction
	6	2010	2015
Description: Replace failing Private Common Collector Sewers	Eligible for Percent	for Arts?	No
	Current Funding Red	quest:	\$0
	Total Appropriated:		\$205,000

Total City Project Cost:

Est. Project Balance: 10/01/2014

Current Status:

10/14/14-Under construction

Factors Effecting Timing/Completion of Project:

Funding and weather

Eligible Funding Sources:

2008 ballot & Enterprise Revenue

FY	Eligible Funding Sources	Amount
----	--------------------------	--------



PCCE #14 - Cliff Drive C43239	Ward	Begin Design	Begin Construction
	6	2013	2015
Description: Replace failing private common collector sewer	Eligible for Percent for Arts? Current Funding Request:		No \$0
	Total Appropriated:		\$329,750
	Total City Project Cost:		\$329,750
	Est. Project Balance: 10/0	01/2014	\$307,399

10/14/14-Project under construction. Awaiting issuance of sewer bonds and receipt of bond proceeds.

Factors Effecting Timing/Completion of Project:

Funding and weather

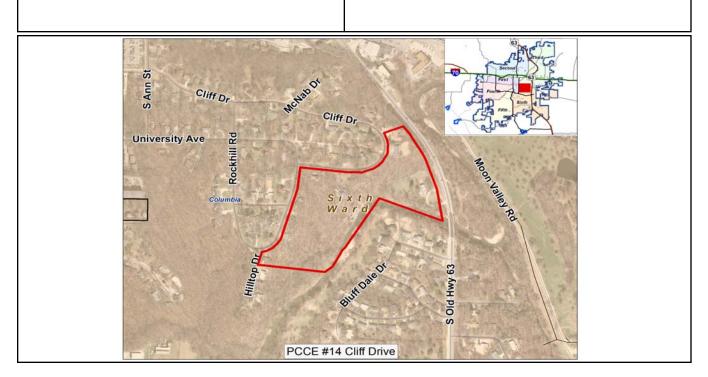
Eligible Fu	nding	Sources:
-------------	-------	----------

2008 Ballot & 2014 Ballot

FY	Eligible Funding Sources	Amount
2015	2014 Ballot	\$290,000
		\$290,000

Master Plan:

Sewer Mater Plan



PCCE #17 - Wilson Street / Ross Street C43226	Ward	Begin Design	Begin Construction
0.0220	6	2010	2016
Description: Replace failing Private Common Collector Sewers	Eligible for Percent for	r Arts?	No
	Current Funding Requ	iest:	\$0
	Total Appropriated:		\$290,000
	Total City Project Cost	t:	\$290,000
	Est. Project Balance: 1	10/01/2014	\$233,488

3/10/14-Easement acquisition and final design.

Factors Effecting Timing/Completion of Project:

Funding and weather

Eligible Funding Sources:

2008 Ballot & Enterprise Revenue

Master Plan:

FY	Eligible Funding Sources	Amount
----	--------------------------	--------



PCCE #18 - Spring Valley Road C43241	Ward	Begin Design	Begin Construction
	4	2013	2016
Description: Replace failing private common collector sewer	Eligible for Percent for Arts? Current Funding Request:		No \$0
	Total Appropriated:		\$149,000
	Total City Project Cost:		\$149,000
	Est. Project Balance: 10/0	01/2014	\$143,527

10/14/14: Preliminary design. Awaiting issuance of sewer bonds and receipt of bond proceeds.

Factors Effecting Timing/Completion of Project:

Funding and weather

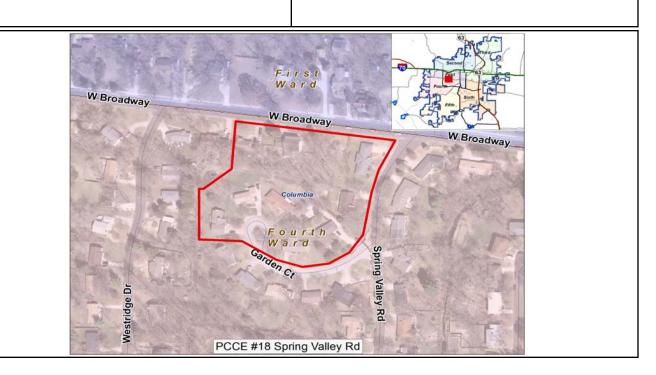
Eligible Funding Sources:

2008 ballot, 2014 Ballot Issue

FY	Eligible Funding Sources	Amount
2016	2014 Ballot	\$40,000
		\$40,000

Master Plan:

Sewer Master Plan



PCCE #24 - St. James & St. Joseph - C43253	Ward	Begin Design	Begin Construction
0.0200	1	2015	2016
Description: Eliminate private common collector on St. James and	mes and Eligible for Percent for Arts?		No
St. Joseph street.	Current Funding Re	quest:	\$119,100
	Total Appropriated:		\$35,000
	Total City Project Co	ost:	\$154,100
	Est. Project Balance	e: 10/01/2014	\$29,795

10/14/14 - Preliminary design. Awaiting funding for FY 2016. Awaiting issuance of sewer bonds and receipt of bond proceeds.

Factors Effecting Timing/Completion of Project:

Funding, easements, weather

Eligible Funding Sources:	FY	Eligible Funding Sources	Amount
2014 Ballot	2015	2014 Ballot	\$15,000
	2016	2014 Ballot	\$119,100
			\$134,100
Master Plan:			



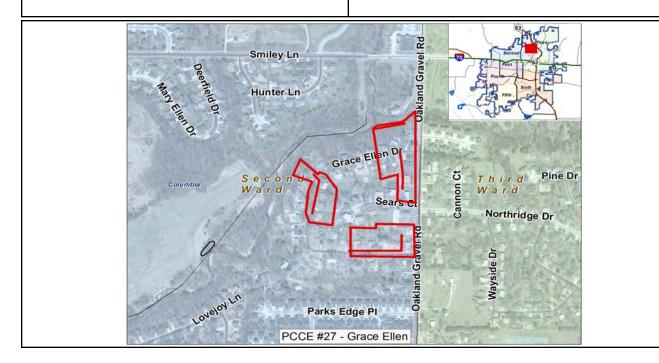
PCCE #27 - Grace Ellen - C43254	Ward	Begin Design	Begin Construction
	2	2015	2016
Description: Eliminate private common collector on Grace Ellen	Eligible for Percent for Arts?		No
Drive	Current Funding Reques	t:	\$93,000
	Total Appropriated:		\$35,000
	Total City Project Cost:		\$128,000
	Est. Project Balance: 10/	01/2014	\$34,888

10/14/14: Proposed, petition on file. Awaiting funding for FY 2016. Awaiting for issuance of sewer bonds and receipt of bond proceeds.

Factors Effecting Timing/Completion of Project:

Funding, easements, weather

Eligible Funding Sources:	FY	Eligible Funding Sources	Amount
2014 Ballot	2015	2014 Ballot	\$15,000
	2016	2014 Ballot	\$93,000
			\$108,000
Master Plan:			



Detail Project Pages

1319

Ridgeway Cottages	Ward	Begin Design	Begin Construction
	1	2014	2016
Description: Sewer extension from Ridgeway Avenue to serve	Eligible for Percent for A	rts?	No
Ridgeway Cottages.	Current Funding Reques	t:	\$16,000
	Total Appropriated:		\$10,000
	Total City Project Cost:		\$26,000
	Est. Project Balance: 10/	01/2014	\$5,658

Current Status:

10/14/14 - Project is complete and ready to close

Factors Effecting Timing/Completion of Project:

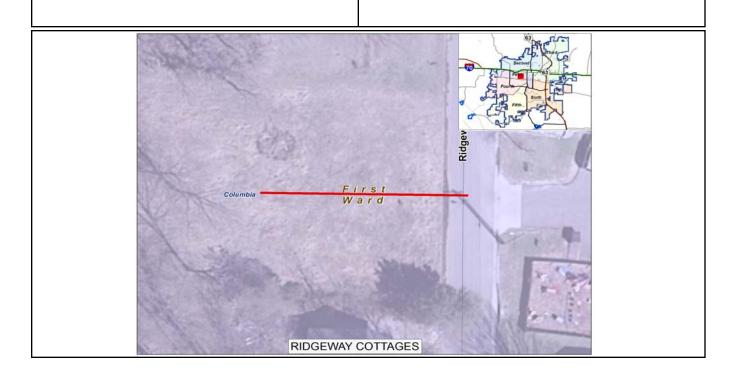
Funding & developer proof of secured financing

Eligible Fundi	ing Sources:
----------------	--------------

CDBG & Sewer Utility Funds

FY	Eligible Funding Sources	Amount
2016	Ent Rev	\$16,000
		\$16,000

Master Plan:



Sewer District #170 - S. Bethel Church Road C43232	Ward	Begin Design	Begin Construction
10202	5	2011	2015
Description: Replace failing on-site sewage treatment systems.	Eligible for Percent fo	or Arts?	No
,	Current Funding Req	uest:	\$0
	Total Appropriated:		\$370,380
	Total City Project Cos	st:	\$370,380
	Est. Project Balance:	10/01/2014	\$330,913

10/14/14 - Easement acquisition

Factors Effecting Timing/Completion of Project:

weather, easements, funding

Enterprise Revenue

Master Plan:

Sewer master plan

FY Eligible Funding Sources Amount



Stadium & I-70 Sewer Relocation C43236	Ward	Begin Design	Begin Construction
	2	2012	2016
Description: Reconstruct 970 linear feet of 8" sanitary sewer under I-70 east of Stadium Blvd	Eligible for Percent for A		No \$152,764
	Total Appropriated:		\$27,236
	Total City Project Cost:		\$180,000
	Est. Project Balance: 10	/01/2014	\$1

10/14/14: In design

Factors Effecting Timing/Completion of Project:

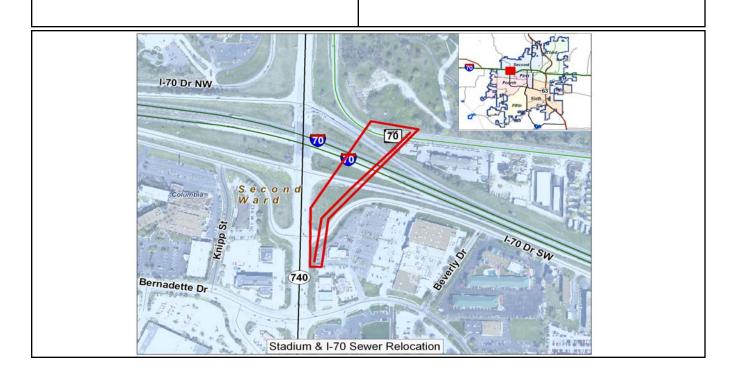
Funding and weather

	Eligible	Funding	Sources:
--	----------	---------	----------

Enterprise Revenue

FY	Eligible Funding Sources	Amount
2016	Ent Rev	\$152,764
		\$152 764

Master Plan:



Upper Hinkson Creek Outfall Ext. C43213

Detail Project Pages

Description:

This project will begin at the terminus of the existing Upper Hinkson Creek Outfall Sewer near Mexico Gravel Road and extend up the Hinkson Creek approximately 23,000 linear feet to Ewing Industrial Subdivision.

Ward	Begin Design	Begin Construction
3	2012	2015
Eligible for Percent for Arts?		No
Current Funding Request:		\$0
Total Appropriated:		\$7,650,174
Total City Project Cost:		\$7,650,174
Est. Project Balance: 10/01/2014		\$7,131,902

Current Status:

10/14/14 - Easement acquisition is nearly complete, preparing final plans. Awaiting the issuance of sewer bonds and receipt of bond proceeds.

Factors Effecting Timing/Completion of Project:

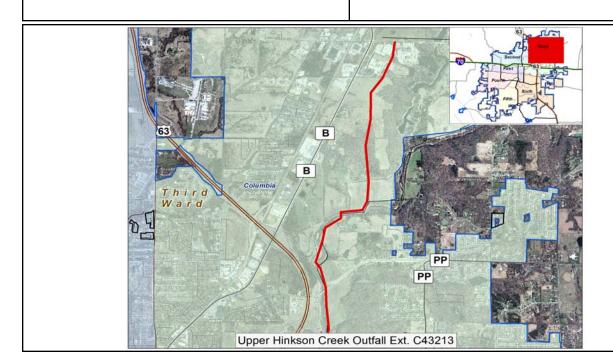
Weather, funding.

Eligible Funding Sources:

2008 Ballot

FY **Eligible Funding Sources** Amount 2015 2008 Ballot \$6,700,000 2015 **Bond Proceeds** \$431,545 \$7,131,545

Master Plan: Sewer Master Plan



Detail Project Pages

1531

Upper Merideth Branch Strea	ım Bank
Stabiliz. C43245	

Description:

This proposed project involves stabilizing approximately 3,000 linear feet of the Merideth Branch stream in order to protect the existing sanitary sewer.

Begin Ward Design		Begin Construction
4	2013	2015
Eligible for Percent for A	Eligible for Percent for Arts?	
Current Funding Request:		\$0
Total Appropriated:		\$50,000
Total City Project Cost:		\$50,000
Est. Project Balance: 10/01/2014		\$492,427

1-2 Years

Current Status:

10/14/14 - In design - preparing for public hearing. Awaiting issuance of sewer bonds and receipt of bond proceeds.

Factors Effecting Timing/Completion of Project:

Easements, Funding and Weather

Eligible Funding Sources:

2014 ballot issue

FY	Eligible Funding Sources	Amount
2015	2014 Ballot	\$450,000
		\$450,000

Master Plan: 2004 Master Plan

Dublin Ave

Sardis Ct

Subella Dr

Chapel Hill Rd

Upper Merideth Branch Stream Bank Stabilization

W Broadway Sewer Improvement - C43259

Description:

These six (6) properties are currently connected to a private common collector sewer and some have been experiencing problems with backups due to the deteriorated condition of the private common collector sewer. The private common collector is in poor structural condition and does not meet City standards.

Ward	Begin Design	Begin Construction
1	2014	2015
Eligible for Percent for Arts?		No
Current Funding Request:		\$0
Total Appropriated:		\$175,000
Total City Project Cost:		\$175,000
Est. Project Balance: 10/01/2014		\$175,000

Current Status:

10/14/14 - Project is out to bid

Factors Effecting Timing/Completion of Project:

Funding, Weather

Eligible Funding Sources:

Sewer Utility Funds

Master Plan:

None

FY	Eligible Funding Sources	Amount
----	--------------------------	--------



Westwood Avenue Sewer Relocation C43246

Description:

This proposed project involves replacing and relocating approximately 600 linear feet of public sewer between Westwood Avenue and Glenwood Avenue. The existing public sewer is currently located under two houses and is in poor structural condition.

Ward	Begin Design	Begin Construction
4	2013	2015
Eligible for Percent for Arts?		No
Current Funding Request:		\$0
Total Appropriated:		\$195,000
Total City Project Cost:		\$195,000
Est. Project Balance: 10/01/2014		\$184,385

Current Status:

10/14/14: Final design

Factors Effecting Timing/Completion of Project:

Weather, easements and funding

Eligible Funding Sources:

Enterprise Revenue

Master Plan: 2004 Master Plan

FY Eligible Funding Sources Amount



Woodrail Sewer Replacement Project

Description:

Replace 900 linear feet of public sewer which is a combination of cast iron and plastic pipe on top of the ground as part of the Woodrail subdivision development. This sewer line frequently freezes and breaks during cold weather. Project would bury the sewer main and associated lateral connections to a sufficient depth.

Ward	Begin Design	Begin Construction
5	2014	2016
Eligible for Percent for Arts?		No
Current Funding Request:		\$260,000
Total Appropriated:		\$21,049
Total City Project Cost:		\$281,049
Est. Project Balance: 10/01/2014		\$9,877

Current Status:

10/14/14: In design

Factors Effecting Timing/Completion of Project:

Easements, Funding and Weather

Eligible Funding Sources:

2014 ballot issue

FY	Eligible Funding Sources	Amount
2016	2014 Ballot	\$260,000
		\$260,000

Master Plan:

2004 Sewer Master Plan



FBRS - 4th Street - Elm to)
Rogers/Broadway -C4325	8

Construct approximately 5,000 linear feet of relief sewers varying in size from 10 to 24 inch along 4th street between Elm & Rogers & the ally between Broadway & Ash from 4th Street to 10th Street.

Ward	Begin Design	Begin Construction
1	2018	2019
Eligible for Percent for Arts?		No
Current Funding Request:		\$3,544,000
Total Appropriated:		\$0
Total City Project Cost:		\$3,544,000
Est. Project Balance: 10/01/2014		\$0

Current Status:

10/14/14: Proposed

Factors Effecting Timing/Completion of Project:

Weather, Easements

Eligible Funding Sources:

Enterprise Revenue, Future Ballot

 FY
 Eligible Funding Sources
 Amount

 2018
 Ent Rev
 \$354,400

 2019
 Ent Rev
 \$3,189,600

 \$3,544,000
 \$3,544,000

Master Plan: November 2004



Henderson Brnch Sewer : Midway Sewer
Ext -C43255

Construct approximately 8,000 linear feet of Gravity Sewer along the Henderson Branch to extend sewers to the Midway area.

Ward	Begin Design	Begin Construction
Outside City	2015	2017
Eligible for Percent for Arts?		No
Current Funding Request:		\$2,300,000
Total Appropriated:		\$300,000
Total City Project Cost:		\$2,600,000
Est. Project Balance: 10/01/2014		\$300,000

Current Status:

10/14/14: Future Project. Awaiting funding for FY 2016. Awaiting issuance of sewer bonds and receipt of bond proceeds.

Factors Effecting Timing/Completion of Project:

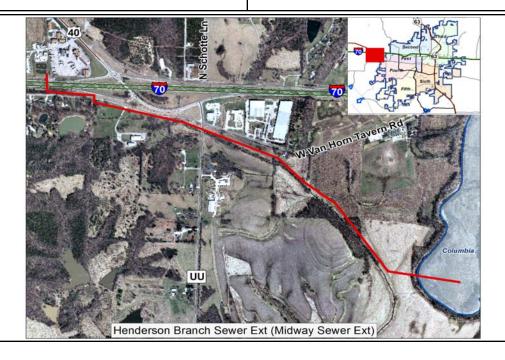
Funding, Growth

Eligible Funding Sources:

2014 Ballot, Ent Rev, Dev Contribution

FY	Eligible Funding Sources	Amount
2015	2014 Ballot	\$300,000
2017	2014 Ballot	\$2,300,000
		\$2,600,000

Master Plan: Sewer Master Plan



North Grindstone Outfall Ext. Phase III	
C43214	

Interstate 70 to St. Charles Road, extend current sewer to serve upper reaches of the N. Grindstone watershed

Ward	Begin Design	Begin Construction
Outside city	2009	2019
Eligible for Percent for Arts?		No
Current Funding Request:		\$1,140,000
Total Appropriated:		\$160,000
Total City Project Cost:		\$1,300,000
Est. Project Balance: 10/01/2014		\$35,093

Current Status:

10/14/14: Project on hold.

Factors Effecting Timing/Completion of Project:

City growth & funding, development

Eligible Funding Sources:

2014 Ballot

FY	Eligible Funding Sources	Amount
2019	2014 Ballot	\$1,140,000
		\$1,140,000

Master Plan:



PCCE #16 - Bingham Rd & West Ridgeley Rd C43240	Ward	Begin Design	Begin Construction
	5	2013	2017
Description: Replace failing private common collector sewer	Eligible for Percent for Ar		No \$130,000
	Total Appropriated:		\$56,750
	Total City Project Cost:		\$186,750
	Est. Project Balance: 10/0	1/2014	\$12,754

10/14/14: Preliminary design

Factors Effecting Timing/Completion of Project:

Funding and weather

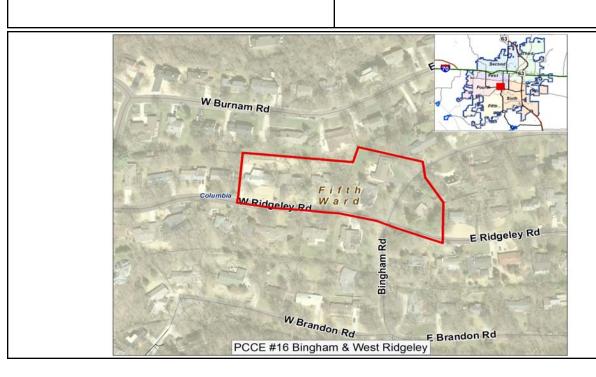
2014 Ballot

 FY
 Eligible Funding Sources
 Amount

 2017
 2014 Ballot
 \$130,000

 \$130,000
 \$130,000

Master Plan: Sewer Master Plan



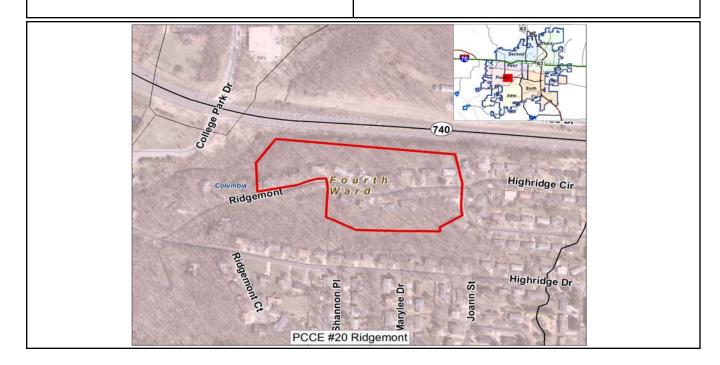
PCCE #20 - Ridgemont - C43248	Ward	Begin Design	Begin Construction
	4	2015	2017
Description: Replace failing private common collector sewer	Eligible for Percent for A		No \$216,000
	Total Appropriated:		\$44,000
	Total City Project Cost:		\$260,000
	Est. Project Balance: 10/0	01/2014	\$28,024

10/14/14: In design. Awaiting funding for FY 2017. Awaiting issuance of sewer bonds and receipt of sewer bond proceeds.

Factors Effecting Timing/Completion of Project:

Funding and weather

Eligible Funding Sources:	FY	Eligible Funding Sources	Amount
2014 Ballot	2015	2014 Ballot	\$24,000
	2017	2014 Ballot	\$216,000
			\$240,000
Master Plan: Sewer Master Plan			



PCCE #22 - Shannon Place	Ward	Begin Design	Begin Construction
	4	2018	2019
Description: Eliminate private common collector on Shannon Place.	Eligible for Percent for Arts? Current Funding Request:		No \$76,400
	Total Appropriated:		\$0
	Total City Project Cost:		\$76,400
	Est. Project Balance: 10	/01/2014	\$0

10/14/14 - Proposed, Petition on file.

Factors Effecting Timing/Completion of Project:

Funding, easements, weather

Eligible Funding Sources:	FY	Eligible Funding Sources	Amount
2014 ballot	2018	2014 Ballot	\$15,000
	2019	2014 Ballot	\$61,400
			\$76,400
Master Plan:			



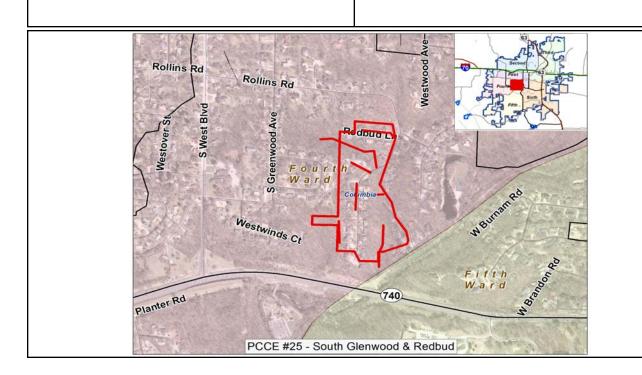
PCCE #25 - Glenwood & Redbud	Ward	Begin Design	Begin Construction
	4	2018	2019
Description: Eliminate private common collector on S Glenwood	Eligible for Percent for	Arts?	No
Avenue and Redbud Lane.	Current Funding Requ	est:	\$560,000
	Total Appropriated:		\$0
	Total City Project Cost	:	\$560,000
	Est. Project Balance: 1	0/01/2014	\$0

10/14/14 - Conceptual, petition on file

Factors Effecting Timing/Completion of Project:

Funding, easements, weather

Eligible Funding Sources:	FY	Eligible Funding Sources	Amount
2014 ballot	2018	2014 Ballot	\$50,000
	2019	2014 Ballot	\$510,000
			\$560,000
Master Plan:			



WWTP - Digester Complex Improvements

Description:

Project involves replacing the primary digester cover, installing a digester mixing and pumping system and installing a fats, oils and grease receiving station for the digestors.

Ward	Begin Design	Begin Construction
4	2016	2017
Eligible for Percent for A	Arts?	No
Current Funding Request:		\$4,100,000
Total Appropriated:		\$0
Total City Project Cost:		\$4,100,000
Est. Project Balance: 10/01/2014		\$0

Current Status:

10/14/14: Future project

Factors Effecting Timing/Completion of Project:

Funding


Eligible Funding Sources:

2014 ballot

FY **Eligible Funding Sources Amount** 2016 \$410,000 Ent Rev 2017 Ent Rev \$3,690,000 \$4,100,000

Master Plan:

Sewer Master Plan



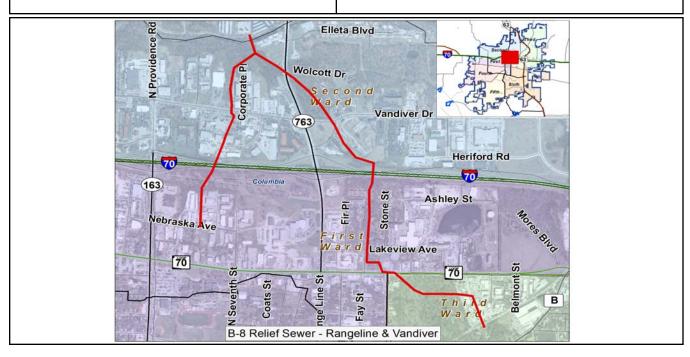
B-8 Relief Sewer - Rangeline & Vandiver	Ward	Begin Design	Begin Construction	
	1, 2 & 3	2020	2021	
Description: Construct 10,000 feet of gravity relief sewer, intersection of Rangeline and Vandiver.	Eligible for Percent for Arts? Current Funding Request:		No \$1,600,000	
	Total Appropriated:		\$0	
	Total City Project Cost:		\$1,600,000	
	Est. Project Balance: 10/0	1/2014	\$0	

10/1/14: Future project

Factors Effecting Timing/Completion of Project:

funding, easements

Eligible Funding Sources:	FY	Eligible Funding Sources	Amount
Future ballot	2020	Future Ballot	\$200,000
	2021	Future Ballot	\$1,400,000
			\$1,600,000
Master Plan: Sewer master plan			



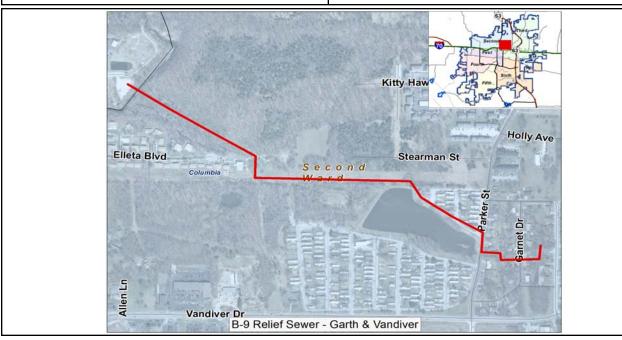
B-9 Relief Sewer - Garth & Vandiver	Ward	Begin Design	Begin Construction
	2	2020	2021
Description: Construct 4,000 feet of relief sewer, intersection of Garth and Vandiver	Eligible for Percent for A		No \$600,000
	Total Appropriated:		\$0
	Total City Project Cost:		\$600,000
	Est. Project Balance: 10	/01/2014	\$0

10/1/14: Future project

Factors Effecting Timing/Completion of Project:

funding, easements

Eligible Funding Sources:	FY	Eligible Funding Sources	Amount
Future ballot	2020	Future Ballot	\$60,000
	2021	Future Ballot	\$540,000
Master Plan: Sewer master plan			\$600,000



C-5 Trunk Relie	ef Swr-Rock Quarry:Nifong-
Zoe	

Construct 2,000 feet of gravity relief sewer, Rock Quarry Road from Nifong Blvd to Zoe Lane.

Ward	Begin Design	Begin Construction
6	2020	2021
Eligible for Percent for A	No	
Current Funding Request:		\$250,000
Total Appropriated:		\$0
Total City Project Cost:		\$250,000
Est. Project Balance: 10/01/2014		\$0

6-10 Years

Current Status:

10/1/14: Future project

Factors Effecting Timing/Completion of Project:

funding, easements

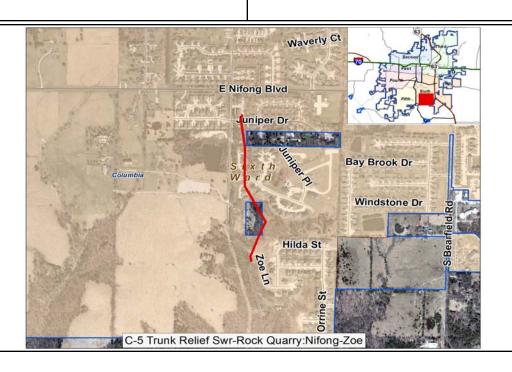
Eligible Funding Sources:

Future ballot issue

FY	Eligible Funding Sources	Amount
2020	Future Ballot	\$25,000
2021	Future Ballot	\$225,000
		\$250,000

Master Plan:

Sewer master plan



Detail Project Pages

Cow Branch Outfall	Ward	Begin Design	Begin Construction
	Outside City	2021	2023
Description: Construct gravity sewer up the lower portion of the Cow Branch Watershed and Remove existing Cow	Eligible for Percent for Arts? Current Funding Request:		No \$2,850,000
Branch Pump Station	Total Appropriated:		\$0
	Total City Project Cost:		\$2,850,000
	Est. Project Balance: 10/0	1/2014	\$0

Current Status:

10/1/14: Future project.

Factors Effecting Timing/Completion of Project:

Funding and city growth

future ballot

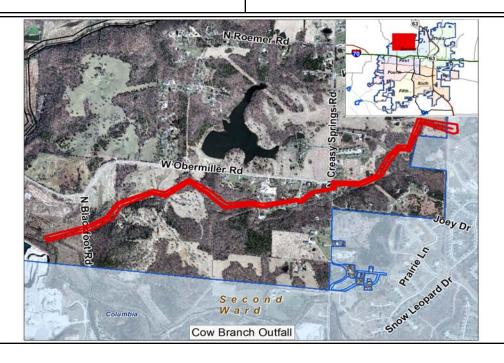
 FY
 Eligible Funding Sources
 Amount

 2021
 Future Ballot
 \$300,000

 2023
 Future Ballot
 \$2,550,000

 \$2,850,000
 \$2,850,000

Master Plan: Sewer Master Plan



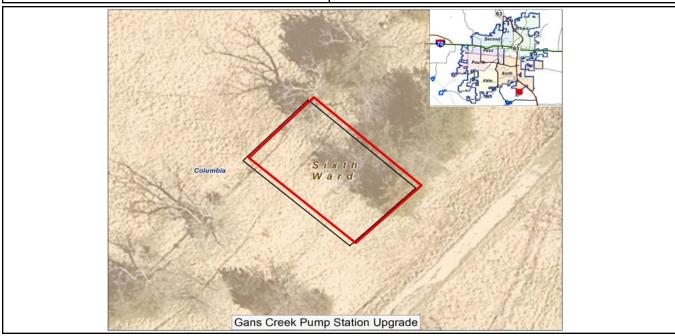
Gans Creek Pump Station Upgrade	Ward	Begin Design	Begin Construction
	6	2020	2021
Description: Future project to increase pumping capacity of Gans Creek Pump Station	Eligible for Percent for Arts? Current Funding Request:		No \$2,200,000
	Total Appropriated:		\$0
	Total City Project Cost:		\$2,200,000
	Est. Project Balance: 10/0	1/2014	\$0

10/1/14: Future project

Factors Effecting Timing/Completion of Project:

Easements, Funding

Eligible Funding Sources:	FY	Eligible Funding Sources	Amount
Future Ballot	2020	Future Ballot	\$200,000
	2021	Future Ballot	\$2,000,000
Master Plan: Sewer Master Plan			\$2,200,000



Haystack Acres Pump Station Interce	eptor
C43230	

Project involves constructing approximately 4,000 linear feet of gravity sewer to eliminate 2 existing City owned pumped stations.

Ward	Begin Design	Begin Construction
Outside City	2012	2021
Eligible for Percent for A	No	
Current Funding Request:		\$545,955
Total Appropriated:		\$24,045
Total City Project Cost:	\$570,000	
Est. Project Balance: 10/01/2014		\$1

Current Status:

10/1/14-Preliminary design.

Factors Effecting Timing/Completion of Project:

Funding and Easements

Eligible Funding Sources:

Enterprise Revenue

FY	Eligible Funding Sources	Amount
2021 Ent Rev		\$545,955
		\$545.055

Master Plan:

Sewer Master Plan



Detail Project Pages

Hominy Branch Outfall Ext:LOW Rd-Mxco Grvl	Ward	Begin Design	Begin Construction
	Outside City	2021	2023
Description: Lake of the Woods Road to Mexico Gravel Road,	Eligible for Percent for Arts? Current Funding Request: Total Appropriated:		No
extend sewer from along Hominy Branch			\$2,100,000
			\$0
	Total City Project Cost:		\$2,100,000
	Est. Project Balance: 10	/01/2014	\$0

Current Status:

10/1/14: Future project

Factors Effecting Timing/Completion of Project:

City growth and funding, development

Eligible Funding Sources:

future ballot

 FY
 Eligible Funding Sources
 Amount

 2021
 Future Ballot
 \$200,000

 2023
 Future Ballot
 \$1,900,000

 \$2,100,000
 \$2,100,000

Master Plan:



Little Bonne Femme Regional Pump Station	Ward	Begin Design	Begin Construction
	Not in City	2021	2023
Description: Construct regional pump station for LBF watershed along High Point Lane	Eligible for Percent for Arts? Current Funding Request:		No \$7,750,000
	Total Appropriated:		\$0
	Total City Project Cost:		\$7,750,000
	Est. Project Balance: 10/0	1/2014	\$0

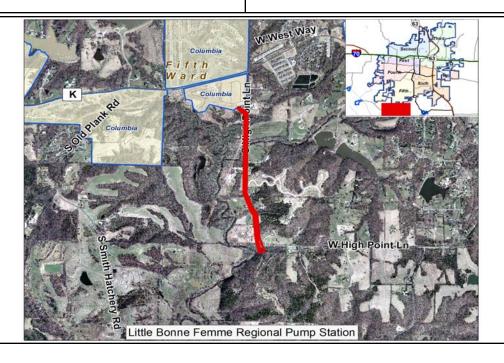
Current Status:

10/1/14: Future project

Factors Effecting Timing/Completion of Project:

City growth and funding, development

Eligible Funding Sources:	FY	Eligible Funding Sources	Amount
future ballot	2021	Future Ballot	\$750,000
	2023	Future Ballot	\$7,000,000
			\$7,750,000
Master Plan:			



Lower Southwest Outfall Relief Sewer	Ward	Begin Design	Begin Construction
	4	2020	2021
Description: Construct 4,000 feet of gravity relief sewer, along County House Branch from Chapel Hill to Ridgemont	Eligible for Percent for Arts? Current Funding Request:		No \$700,000
	Total Appropriated:		\$0
	Total City Project Cost:		\$700,000
	Est. Project Balance: 10/0	01/2014	\$0

Current Status:

10/1/14: Future project

Factors Effecting Timing/Completion of Project:

funding, easements

FY	Eligible Funding Sources	Amount
2020	Future Ballot	\$60,000
2021	Future Ballot	\$640,000
		\$700,000
	2020	2020 Future Ballot



M-2 Interceptor Relief -Merideth Branch Crk	Ward	Begin Design	Begin Construction
	4	2020	2021
Description: Construct 3,000 feet of gravity relief sewer, along Merideth Branch Creek from Chapel Hill to Gillespie	Eligible for Percent for Arts? Current Funding Request:		No \$390,000
Bridge Rd.	Total Appropriated:		\$0
	Total City Project Cost:		\$390,000
	Est. Project Balance: 10/	01/2014	\$0

Current Status:

10/1/14: Future project

Factors Effecting Timing/Completion of Project:

funding, easements

2020		
2020	Future Ballot	\$40,000
2021	Future Ballot	\$350,000
		\$390,000
	2021	2021 Future Ballot



Prathersville Area Sewer District	Ward	Begin Design	Begin Construction
	Outside City	2020	2021
Description: Construct 1,600 linear feet of gravity sewer in the Prathersville area.	Eligible for Percent for Arts? Current Funding Request:		No \$325,000
	Total Appropriated:		\$0
	Total City Project Cost:		\$325,000
	Est. Project Balance: 10/0	1/2014	\$0

Current Status:

10/1/14: Future project

Factors Effecting Timing/Completion of Project:

Easements, funding and weather.

Eligible Funding Sources:	FY	Eligible Funding Sources	Amount
Enterprise Revenue	2020	Ent Rev	\$35,000
·	2021	Ent Rev	\$290,000
			\$325,000
Master Plan: 2004 Sewer Master Plan			



Sewer District #171 - Crites Lane	Ward	Begin Design	Begin Construction
	3	2021	2022
Description: Eliminate on-site sewer systems in Crites Lane area	Eligible for Percent for Arts? Current Funding Request:		No \$73,000
	Total Appropriated:		\$0
	Total City Project Cost:		\$73,000
	Est. Project Balance: 10/0	01/2014	\$0

Future project

Factors Effecting Timing/Completion of Project:

Weather & additional funding if needed

Eligible Funding Sources:	FY	Eligible Funding Sources	Amount
Future Ballot	2021	Future Ballot	\$10,950
	2022	Future Ballot	\$62,050
			\$73,000
Master Plan: Yes, 2004			



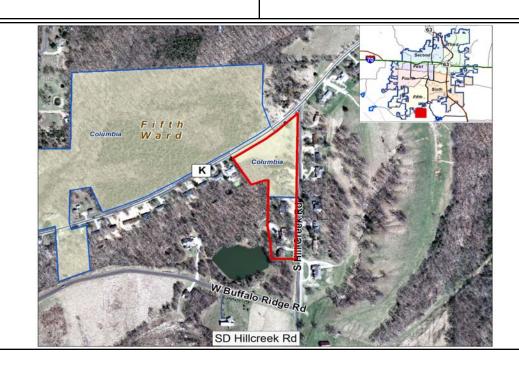
Sewer District - Hillcreek Road	Ward	Begin Design	Begin Construction
	5	2021	2022
Description: Replace failing on-site sewer	Eligible for Percent for Arts? Current Funding Request:		No \$430,000
	Total Appropriated:		\$0
	Total City Project Cost:		\$430,000
	Est. Project Balance: 10	/01/2014	\$0

10/1/14: Future Project

Factors Effecting Timing/Completion of Project:

Funding and weather

Eligible Funding Sources:	FY	Eligible Funding Sources	Amount
Future Ballot	2021	Future Ballot	\$64,500
	2022	Future Ballot	\$365,500
			\$430,000
Master Plan: Sewer Master Plan			



Detail Project Pages

Sexton Road Relief Sewer	Ward	Begin Design	Begin Construction
	1	2020	2021
Description: Relief sewer to replace existing 12" VCP with 18"	Eligible for Percent for Arts?		No
PVC. Project will reduce I & I and eliminate basement backups.	Current Funding Requ	\$2,200,000	
	Total Appropriated:	\$0	
	Total City Project Cost:		\$2,200,000
	Est. Project Balance: 1	0/01/2014	\$0

Current Status:

10/1/14: Future Project

Factors Effecting Timing/Completion of Project:

Funding, Easements

Sewer Master Plan

Eligible Funding Sources:	FY	Eligible Funding Sources	Amount
Future Ballot	2020	Future Ballot	\$200,000
	2021	Future Ballot	\$2,000,000
			\$2,200,000
Master Plan:			



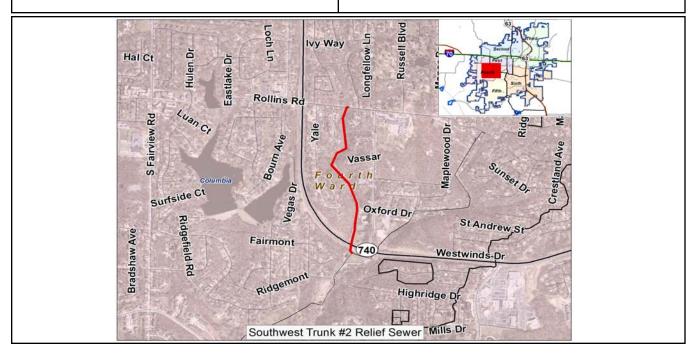
Southwest Trunk #2 Relief Sewer	Ward	Begin Design	Begin Construction
	4	2020	2021
Description: Construct 6,000 feet of gravity relief sewer, east and north of Stadium, west of College Park, south of Rollins.	Eligible for Percent for Arts? Current Funding Request: Total Appropriated:		No \$700,000 \$0
	Total City Project Cost:		\$700,000
	Est. Project Balance: 10	/01/2014	\$0

10/1/14: Future project

Factors Effecting Timing/Completion of Project:

funding, easements

Eligible Funding Sources:	FY	Eligible Funding Sources	Amount
Future ballot	2020	Future Ballot	\$50,000
	2021	Future Ballot	\$650,000
			\$700,000
Master Plan: Sewer master plan			



6-10 Years

Stephens Park Sewer Relocation	Ward	Begin Design	Begin Construction
	3	2020	2021
Description: Relocate exisitng sewer to eliminate aerial crossing on Hinkson Creek	Eligible for Percent for Current Funding Reque	No \$90,000	
	Total Appropriated:		\$0
	Total City Project Cost	1	\$90,000
	Est. Project Balance: 1	0/01/2014	\$0

Current Status:

10/1/14: Future project

Factors Effecting Timing/Completion of Project:

funding, easements

Eligible Funding Sources:	FY	Eligible Funding Sources	Amount
Future Ballot	2020	Future Ballot	\$15,000
	2021	Future Ballot	\$75,000
			\$90,000
Master Plan:			



6-10 Years

Upper Bear Creek Sewer Replacement

Description:

This proposed project involves replacing 2,500 feet of 8-inch to 12-inch sewer with 15-inch to 18-inch sewer. The existing smaller sewer lines were constructed as part of a local private development along the main stem of the Bear Creek and are no longer sized large enough to serve the entire upstream areas.

Ward	Begin Design	Begin Construction
3	2020	2021
Eligible for Percent for A	Arts?	No
Current Funding Reques	\$520,000	
Total Appropriated:		\$0
Total City Project Cost:		\$520,000
Est. Project Balance: 10/	/01/2014	\$0

Current Status:

10/1/14: Future project

Factors Effecting Timing/Completion of Project:

Easements, Funding and Weather

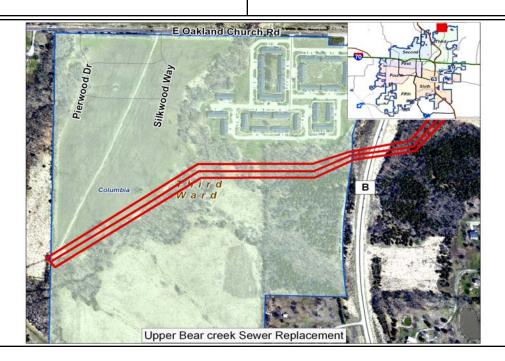
Eligible Funding Sources:

Enterprise Revenue

FY	Eligible Funding Sources	Amount
2020	Ent Rev	\$50,000
2021	Ent Rev	\$470,000
		\$520,000

Master Plan:

2004 Sewer Master Plan



Upper Southwest Outfall Relief	Ward	Begin Design	Begin Construction
	1	2020	2021
Description: Construct 2,000 feet of gravity relief sewer, north of	Eligible for Percent for A	Arts?	No
W. Broadway, east of Pershing, south on W. Worley,	Current Funding Reques	st:	\$275,000
west of West Blvd.	Total Appropriated:		\$0
	Total City Project Cost:		\$275,000
	Est. Project Balance: 10	01/2014	\$0

10/1/14: Future project

Factors Effecting Timing/Completion of Project:

funding, easements

2020	Future Ballot	
	rulule ballot	\$25,000
2021	Future Ballot	\$250,000
		\$275,000
	2021	2021 Future Ballot



6-10 Years

Woodstock MHP WWTP Interceptor

Description:

Construct 700 linear feet of gravity sewer to intercept two existing wastewater treatment facilities that currently serve portions of Woodstock MHP park. The two existing wastewater treatment facilities discharge treated effluent to the Grindstone Creek. Grindstone Creek is currently listed on the State's impaired waters list for bacteria.

Ward	Begin Design	Begin Construction
6	2020	2021
Eligible for Percent for A	rts?	No
Current Funding Reques	\$100,000	
Total Appropriated:		\$0
Total City Project Cost:		\$100,000
Est. Project Balance: 10/	01/2014	\$0

Current Status:

10/1/14: Future project

Factors Effecting Timing/Completion of Project:

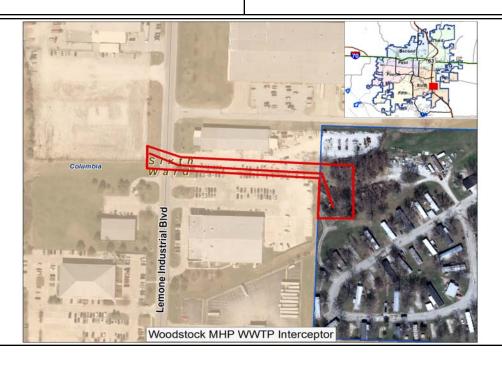
Easements, funding and weather.

Eligible Funding Sources:

Future Ballot

FY	Eligible Funding Sources	Amount
2020	Future Ballot	\$10,000
2021	Future Ballot	\$90,000
		\$100,000

Master Plan: 2004 Master Plan



Sewer 10+ Year Projects Project Name Ward WWTP - Fine Screen Facility [ID: 1302] 4

¹ Projects

This Page Intentionally Left Blank

Storm Water Utility Capital Projects

Planning

The Capital Improvements Plan (CIP) Budget is updated annually. The CIP is a plan for the reconstruction of aging infrastructure to reduce all types of flooding and storm water issues. As part of preparing the CIP, storm water systems are evaluated for adequacy and replacement requirements. The engineering staff of the storm water utility develops recommendations for the CIP based on review of citizen's complaints and consultation with operations staff. These recommendations then go through a review process that includes the Director of Public Works, the City Manager, and finally the Columbia City Council.

Various tools are utilized to make recommendations outlined in the annual CIP. These include evaluation of development, annexations, and growth patterns, review of communications with citizens, and analysis of needs for upgrading smaller size infrastructure and/or replacing older lines due to a history of storm water problems.

In addition, an active preventive maintenance program is in place to identify problem areas that may require inclusion in the CIP. This program includes:

- 1.) Annual inspections of storm water detention facilities.
- 2.) Inspection of storm water systems.
- 3.) Cooperation and compliance with State operated agencies such as the Department of Natural Resources

Funding

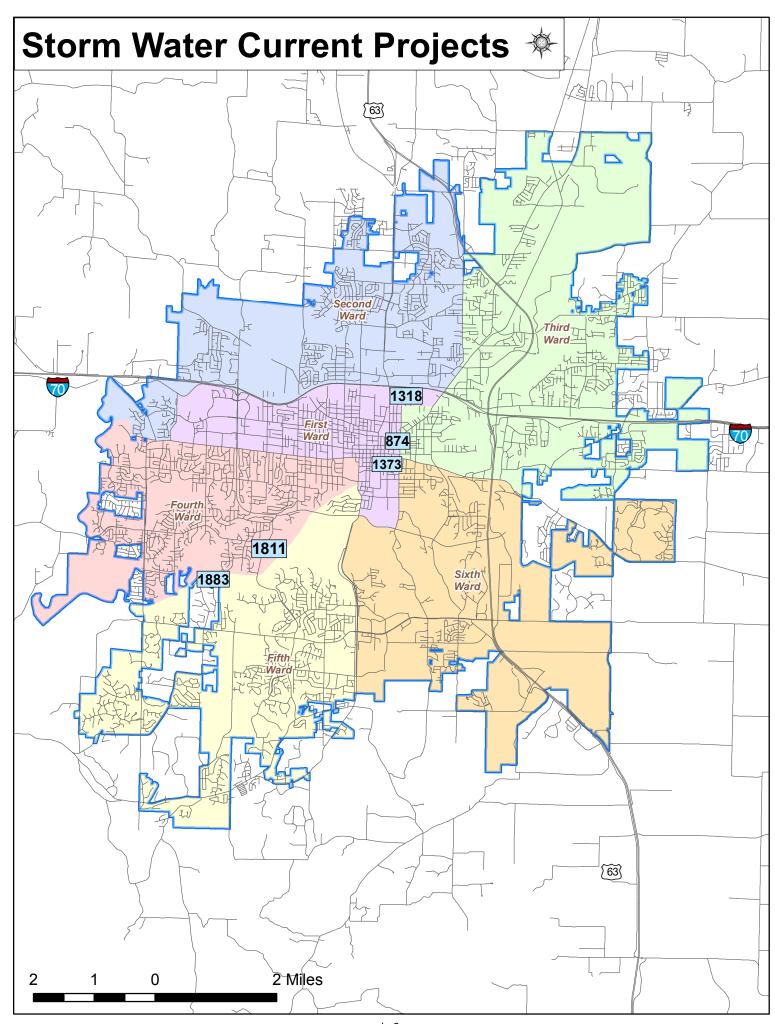
Funding for the storm water CIP program is by enterprise revenue approved by voters in 1991. The City will also continue to look for grant opportunities to support this capital plan and a possible increase to the storm water charges.

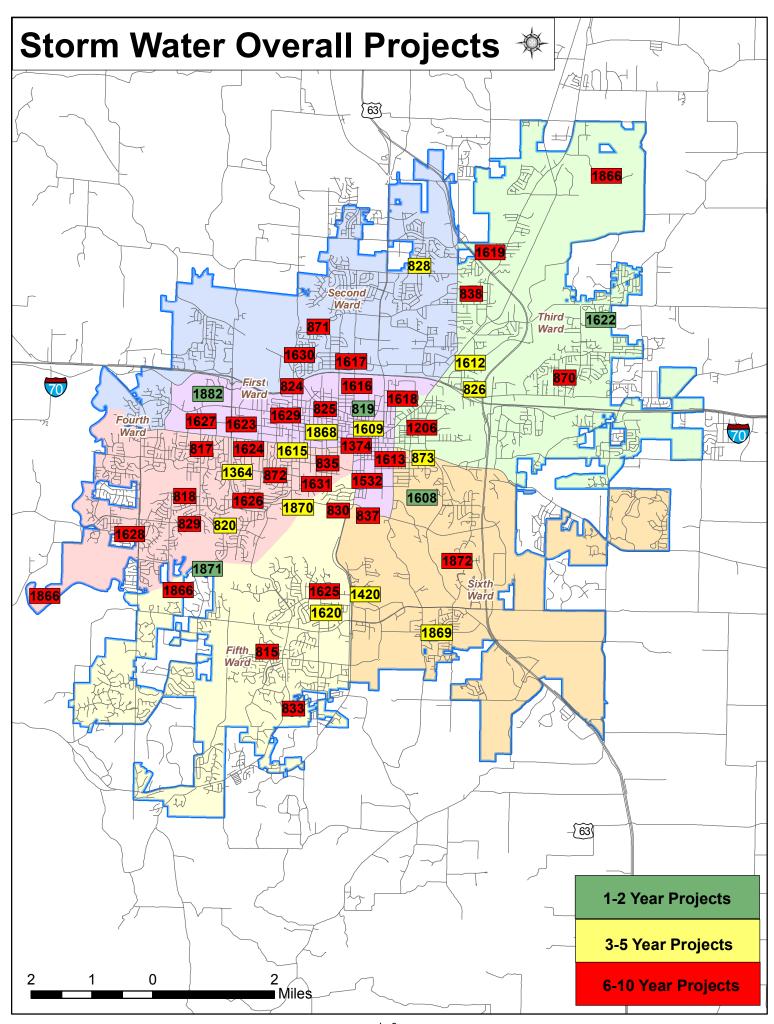
The City continues to work with developers and community leaders to ensure proper stormwater controls are being addressed.

CH2M HILL, an outside consulting firm, completed an engineering study of the City's Storm Water Utility and CIP program in 2008. This study determined the Storm Utility's current rate structure is not generating sufficient revenues to adequately support the Storm Water CIP program. Therefore, the Storm Water Utility will need to address this funding situation to repair/replace aging infrastructure and complete CIP identified in the budget.

In 2011, ERC Inc, another outside consulting firm. completed a Cost of Service Study for the Storm Water Utility, recommending a rate structure and business plan to address revenue needs. Several funding options are being explored for the Storm Water Utility.

A cost of service study is being conducted in 2014 to determine rates required to sustain and expand the division as the city grows and industry standards and regulations evolve.





Storm Water CIP Projects

	Project Name	Status	Ward	Begin Construc- tion	Total Appro- priated	Funding Still Needed	Unfunded/ Future Ballot Amount
	Annual						
1 2 3 4 5 6	Annual CAM Projects - C49114 [ID: 1611] Annual Downtown Tree Planters - C49115 [ID: 1621] Annual Floodplain Mapping - C49116 [ID: 1614] Annual Projects - C49017 [ID: 839] Annual Property Acquisition - C49118 [ID: 1726] Annual TV Inspections [ID: 1867]	On-going On-going On-going On-going On-going On-going	All 1 All Citywide All 1, 2, 3, 4, 5, 6		\$0 \$0 \$0 \$12,123 \$0	\$50,000 \$25,000 \$50,000	\$250,000 \$125,000 \$300,000 \$1,140,000 \$300,000 \$350,000
	6 Projects				\$12,123	\$175,000	\$2,465,000
	Project Name	Status	Ward	Begin Construc- tion	Total Project Cost	Funding Still Needed	Unfunded/ Future Ballot Amount
	Current						
	Ash & Hubble [ID: 874] CAM - Forum Nature Area [ID: 1811] CAM - Hubbart Physical Habitat Assessment [ID: 1883] Grissum Bldg Water Quality Improvements C49102 [ID: 1318] Hitt and Elm C49099 [ID: 1373]	In Service In Service Construction In Service Final Design	1 5 3, 4, 5, 6 1 1	2013 2014 2014 2012 2014	\$155,000 \$50,000 \$22,000 \$286,245 \$112,000		
	5 Projects				\$625,245	\$0	\$0
	1-2 Years						
2	CAM - Hubbart Flow & Sediment Study [ID: 1871] Garth @ Oak Tower C49110 [ID: 819] Lakshire Estates Lake Modification [ID: 1622] West Worley Storm System Replacement - C49119 [ID: 1882] Wilson Ross C49112 [ID: 1608]	Proposed Proposed Proposed Proposed Final Design	1, 3, 4, 5, 6 1 3 1 6	2016 2016 2016 2015 2016	\$70,148 \$420,000 \$150,000 \$800,000 \$155,000	\$70,148 \$400,000 \$150,000	\$400,000 \$150,000 \$150,000
Ū	5 Projects	Timal 200igit			\$1,595,148	\$770,148	\$700,000
	3-5 Years						
2 3 4 5 6 7 8 9 10 11 12 13	Aldeah & Ash Storm Pipe Rehab [ID: 1868] Calvert Drive - C49117 [ID: 1612] Capri Estates Drainage [ID: 828] E Nifong Culvert Rehab [ID: 1869] Flat Branch System Inventory Model [ID: 1609] Greenwood Stewart Phase 2 [ID: 1615] Kelly Detention Retrofit C49108 [ID: 1420] Martinshire Drive [ID: 820] Mill Creek Phase 3 C49111 [ID: 1620] Rockhill Rd [ID: 873] Rollins Rd at Rock Creek [ID: 1364] Stormwater Master Plan [ID: 1039] Vandiver/Sylvan Storm Drainage [ID: 826] West Blvd & Stadium Storm Pipe Rehab [ID: 1870] 14 Projects	Proposed Proposed Proposed Proposed Proposed Proposed Proposed Proposed Proposed Proposed Proposed Proposed Proposed Proposed	1 3 2 6 1 4 6 4 5 6 4 NA 3 4	2019 2018 2017 2018 2018 2017 2018 2017	\$150,000 \$700,000 \$350,000 \$150,000 \$400,000 \$271,333 \$250,000 \$210,000 \$550,000 \$400,000 \$2,450,000 \$100,000 \$8,081,333	\$150,000 \$700,000 \$350,000 \$150,000 \$1,600,000 \$1,600,000 \$250,000 \$200,000 \$550,000 \$400,000 \$2,450,000 \$7,980,000	\$150,000 \$700,000 \$350,000 \$150,000 \$400,000 \$1,600,000 \$250,000 \$200,000 \$550,000 \$400,000 \$2,450,000 \$100,000
1	Alan Lane [ID: 870] Bourn Avenue [ID: 1623]	Proposed Proposed	3 4	2021 2021	\$240,000 \$650,000	\$240,000 \$650,000	\$240,000 \$650,000
3	Braemore Drainage [ID: 817]	Proposed	4	2022	\$275,000	\$275,000	\$275,000

Storm Water CIP Projects

Project Name	Status	Ward	Begin Construction	Total - Project Cost	Funding Still Needed	Unfunded/ Future Ballot Amount
Froject Name	Status	vvaru	lion	Cost	Needed	Amount
6-10 Years						
4 Bray/Longwell Drainage [ID: 818]	Proposed	4	2021	\$250,000	\$250,000	\$250,000
5 East Downtown [ID: 1613]	Proposed	1	2020	\$1,500,000	\$1,500,000	\$1,500,000
6 East Point Storm Water Study [ID: 1872]	Proposed	6	2021	\$50,000	\$50,000	\$50,000
7 English/Subella/Jake Drainage [ID: 829]	Proposed	4	2022	\$180,000	\$180,000	\$180,000
8 Garth-Jewell [ID: 1617]	Proposed	1	2021	\$250,000	\$250,000	\$250,000
9 Gillespie Bridge Road [ID: 1628]	Proposed	5	2022	\$600,000	\$600,000	\$600,000
10 Grasslands-Brandon Drainage [ID: 830]	Proposed	4	2021	\$1,100,000	\$1,100,000	\$1,100,000
11 Greenwood South [ID: 1631]	Proposed	4	2022	\$200,000	\$200,000	\$200,000
12 Hickman & 6th & 7th [ID: 1618]	Proposed	1	2022	\$950,000	\$950,000	\$950,000
13 Hinkson Avenue [ID: 1206]	Proposed	3	2022	\$300,000	\$300,000	\$300,000
14 Leawood Subdivision [ID: 1627]	Proposed	4	2022	\$1,775,000	\$1,775,000	\$1,775,000
15 Mary Jane Jamesdale [ID: 1619]	Proposed	3	2023	\$150,000	\$150,000	\$150,000
16 Mill Creek Detention Retrofits [ID: 1625]	Proposed	5	2023	\$300,000	\$300,000	\$300,000
17 Mitigation Bank Program [ID: 1866]	Proposed	1, 2, 3, 4, 5, 6	2021	\$1,000,000	\$1,000,000	\$1,000,000
18 Nebraska Avenue [ID: 1616]	Proposed	1	2020	\$350,000	\$350,000	\$350,000
19 Old Plank Storm Drainage - South Side [ID: 833]	Proposed	5	2023	\$162,000	\$162,000	\$162,000
20 Parkade Blvd and Plaza [ID: 1630]	Proposed	1	2023	\$350,000	\$350,000	\$350,000
21 Proctor Drive [ID: 871]	Proposed	2	2023	\$600,000	\$600,000	\$600,000
22 Rockingham - E. Briarwood [ID: 1626]	Proposed	4	2023	\$550,000	\$550,000	\$550,000
23 Rollins/Cowan/Ridge Drainage [ID: 872]	Proposed	4	2024	\$170,000	\$170,000	\$170,000
24 Royal Lytham - Fallwood C49090 [ID: 815]	Preliminary Design	5	2020	\$410,000	\$376,500	\$376,500
25 Seventh and Locust [ID: 1374]	Proposed	1	2021	\$1,200,000	\$1,200,000	\$1,200,000
26 Sexton Road at Jackson [ID: 824]	Proposed	1	2020	\$315,000	\$315,000	\$315,000
27 Sexton/McBaine Drainage [ID: 825]	Proposed	1	2020	\$265,500	\$265,500	\$265,500
28 Sixth & Elm Storm Drain Replacement C49109 [ID: 1532]	Proposed	1	2024	\$727,500	\$700,000	\$700,000
29 Stewart Park Drainage [ID: 835]	Proposed	1	2024	\$100,000	\$100,000	\$100,000
30 Wayne Road [ID: 837]	Proposed	1	2024	\$75,000	\$75,000	\$75,000
31 West Briarwood [ID: 1624]	Proposed	4	2020	\$250,000	\$250,000	\$250,000
32 Woodland-Northridge Drainage [ID: 838]	Proposed	3	2024	\$400,000	\$400,000	\$400,000
33 Worley Again East [ID: 1629]	Proposed	1	2024	\$1,400,000	\$1,400,000	\$1,400,000
33 Projects		<u> </u>		\$17,095,000	\$17,034,000	\$17,034,000

\$27,408,849 \$25,959,148 \$28,179,000

63 Total Projects

\$0

Est. Project Balance: 10/01/2014

CAM - Hubbart Flow & Sediment Study	Ward	Begin Design	Begin Construction
	1, 3, 4, 5, 6	2014	2016
Description: Study approved by CAM stakeholders June 2014. Four year study funded by CAM partners. Study title: Hinkson Creek: Quantifying Stream Flow and	Eligible for Percent for A Current Funding Reques		No \$70,148
Suspended sediment response to Urbanization using	Total Appropriated:		\$0
a scale-nested experimental watershed study design. By Jason Hubbart PhD @ MU.	Total City Project Cost:		\$70,148

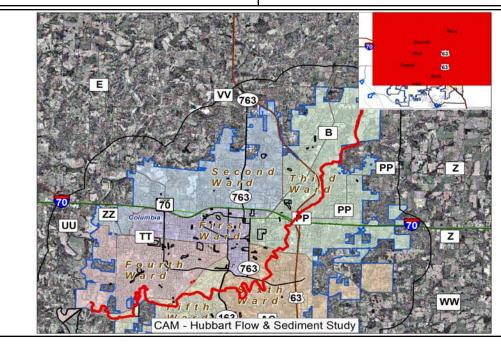
Current Status:

10/14/14: Preliminary, split funding between FY16, FY17 and FY18

Factors Effecting Timing/Completion of Project:

Dependent upon when Dr. Hubbart can hire a post-doctoral student to complete the work

Eligible Funding Sources:	FY	Eligible Funding Sources	Amount
Enterprise Revenue	2016	Ent Rev	\$23,321
•	2017	Ent Rev	\$23,321
	2018	Ent Rev	\$23,506
Master Plan: None			\$70,148



Garth @ Oak Tower C49110	Ward	Begin Design	Begin Construction
	1	2016	2016
Description: Replace existing box culvert	Eligible for Percent for Arts? Current Funding Request:		No \$400,000
	Total Appropriated:		\$20,000
	Total City Project Cost:		\$420,000
	Est. Project Balance: 10/0	01/2014	\$20,000

10/14/14 - Future Project

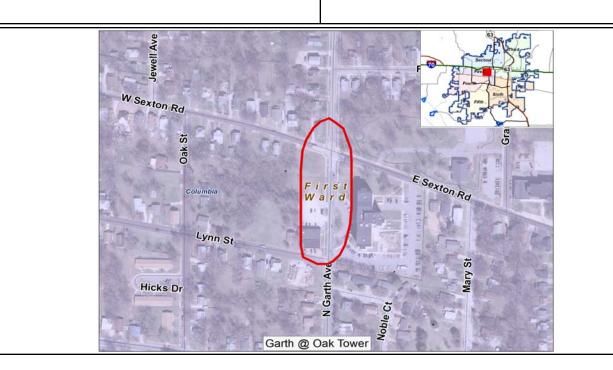
Factors Effecting Timing/Completion of Project:

Funding

Eligible Funding Sources:

Future Ballot and Enterprise Revenue

FY	Eligible Funding Sources	Amount
2016	Future Ballot	\$400,000
		\$400,000



Lakshire Estates Lake Modification	Ward	Begin Design	Begin Construction
	3	2016	2016
Description: Rehabilitate dam to reduce risk of flooding and dam failure. Improve outlet and spillway to provide water	Eligible for Percent for Arts? Current Funding Request:		No \$150,000
quality benefit to Hinkson. Plant natives around pond edge.	Total Appropriated:		\$0
	Total City Project C	ost:	\$150,000
	Est. Project Balance	e: 10/01/2014	\$0

10/14/14 - Conceptual. Design will begin when funding becomes available.

Factors Effecting Timing/Completion of Project:

Funding, weather

Eligible Funding Sources:	FY	Eligible Funding Sources	Amount
Future Ballot	2016	Future Ballot	\$150,000
			\$150,000



1882

West Worley Storm	System	Replacement -
C49119		

Description:

Project involves the replacement or rehabilitation of 900 linear feet of 72 inch diameter storm sewer near West Worley and Stadium Blvd.

Ward	Begin Design	Begin Construction
1	2015	2015
Eligible for Percent for Arts?		No
Current Funding Request:		\$0
Total Appropriated:		\$800,000
Total City Project Cost:		\$800,000
Est. Project Balance: 10	/01/2014	\$800,000

Current Status:

10/14/14: Proposed

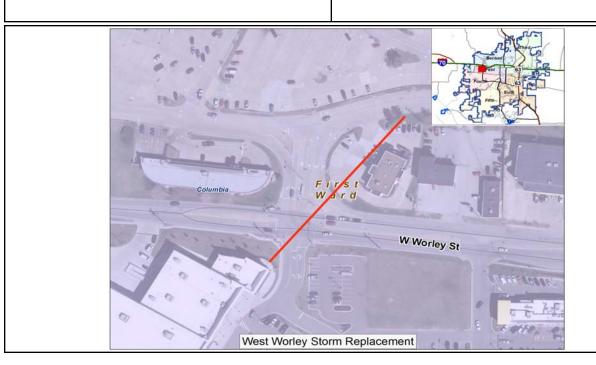
Factors Effecting Timing/Completion of Project:

Weather, easements

Eligible Funding Sources:

Enterprise Revenue

FY Eligible Funding Sources		Amount
2015	Ent Rev	\$800,000
		\$800,000



Wilson Ross C49112	Ward	Begin Design	Begin Construction
	6	2014	2016
Description: Replace undersized, failing box pipes, create an overflow section, replace failing pipes.	Eligible for Percent for Arts? Current Funding Request:		No \$150,000
	Total Appropriated:		\$5,000
	Total City Project Cost:		\$155,000
	Est. Project Balance: 10/0	1/2014	\$5,000

10/14/14: Design is 95% complete. Project is on hold until easements can be acquired.

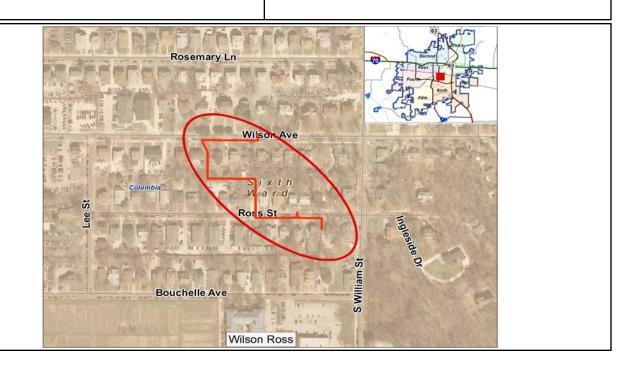
Factors Effecting Timing/Completion of Project:

Funding, easements, weather

Eligible Funding Sources:

Future Ballot and Enterprise Revenue

FY	Eligible Funding Sources	Amount
2016	Future Ballot	\$150,000
		\$150,000



2 E	V
5- 5	Years

Aldeah & Ash Storm Pipe Rehab	Ward	Begin Design	Begin Construction
	1	2016	2017
Description: Rehab approximately 730LF of 30" to 36" vcp.	Eligible for Percent for Ar	ts?	No
	Current Funding Request:		\$150,000
	Total Appropriated:		\$0
	Total City Project Cost:		\$150,000
	Est. Project Balance: 10/0	1/2014	\$0

Current Status:

6/27/14: Proposed

Factors Effecting Timing/Completion of Project:

Unkown

Eligible Funding Sources:

Future Ballot

FY	Eligible Funding Sources	Amount
2016	Future Ballot	\$15,000
2017	Future Ballot	\$135,000
		\$150,000

Master Plan:

None

W Walnut St	McBaine Ave
W Broadway	W.Broadway
Aldeah	Pourtin
Aluean	a Asii

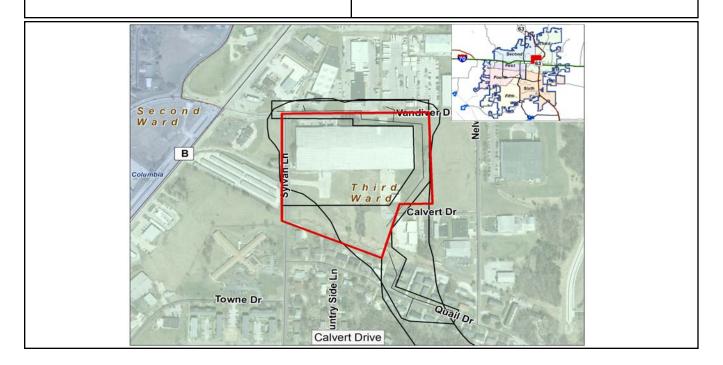
Calvert Drive - C49117	Ward	Begin Design	Begin Construction
	3	2018	2019
Description: Install a large water quality cell to assist with	Eligible for Percent	for Arts?	No
stormwater management at Sylvan and	Current Funding Re	equest:	\$700,000
Vandiver/Quail. Potential "hot spot" area for the Hinkson Creek.	Total Appropriated:		\$0
	Total City Project C	ost:	\$700,000
	Est. Project Balance	e: 10/01/2014	\$0

10/1/14 Conceptual. Design will begin when funding becomes available.

Factors Effecting Timing/Completion of Project:

Funding, easements, weather

	Eligible Funding Sources	Amount
2018	Future Ballot	\$100,000
2019	Future Ballot	\$600,000
		\$700,000



3-5 Years

Capri Estates Drainage	Ward	Begin Design	Begin Construction
	2	2017	2018
Description: Construction of storm drainage system in older area	Eligible for Percent for	Arts?	No
where system is not in conformance with current	Current Funding Request:		\$350,000
standards. Includes water quality improvements.	Total Appropriated:		\$0
	Total City Project Cost	:	\$350,000
	Est. Project Balance: 1	0/01/2014	\$0

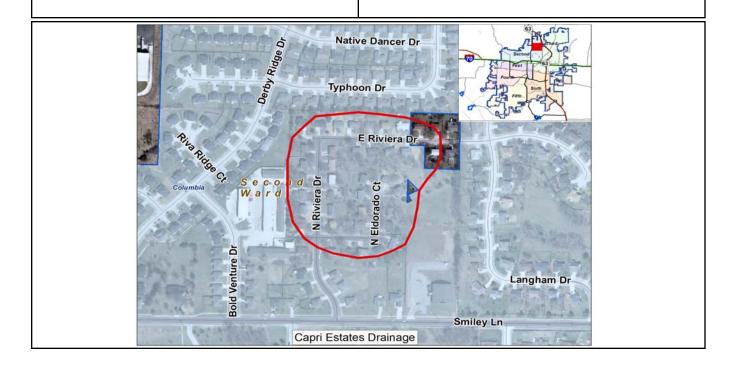
Current Status:

10/1/14: Future project

Factors Effecting Timing/Completion of Project:

Funding

Eligible Funding Sources:	FY	Eligible Funding Sources	Amount
Future Ballot	2017	Future Ballot	\$50,000
	2018	Future Ballot	\$300,000
			\$350,000
Master Plan:			



3-5 Years

E Nifong Culvert Rehab	Ward	Begin Design	Begin Construction
	6	2016	2017
Description: Rehab corrugated metal pipes under east Nifong Blvd	Eligible for Percent for A		No \$150,000
	Total Appropriated:		\$0
	Total City Project Cost:		\$150,000
	Est. Project Balance: 10	/01/2014	\$0

Current Status:

6/27/14: Proposed

Factors Effecting Timing/Completion of Project:

Unknown

Eligible Funding Sources:	FY	Eligible Funding Sources	Amount
Future Ballot	2016	Future Ballot	\$15,000
	2017	Future Ballot	\$135,000
			\$150,000
Master Plan: None			



Flat Branch System Inventory Model

Description:

Inspection and assessment of the existing enclosed Flat Branch drainage system. Develop a model to prioritize what improvements are needed to eliminate structure and street flooding and what water quality improvements may be possible.

Ward	Begin Design	Begin Construction
1	2019	2019
Eligible for Percent for A	No	
Current Funding Request:		\$400,000
Total Appropriated:		\$0
Total City Project Cost:		\$400,000
Est. Project Balance: 10	\$0	

Current Status:

10/1/14: Future Project

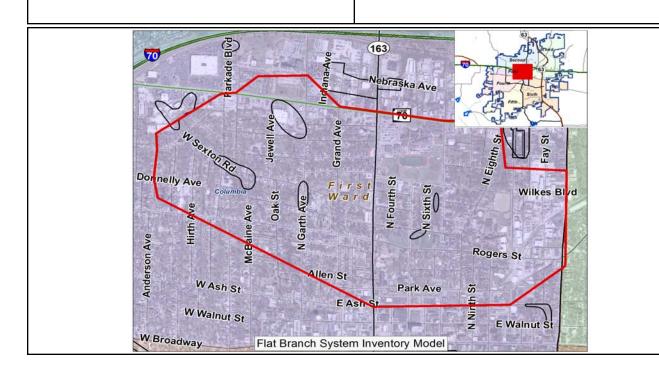
Factors Effecting Timing/Completion of Project:

Funding

Eligible Funding Sources:

Future Ballot

FY	Eligible Funding Sources	Amount
2019	Future Ballot	\$400,000
		\$400,000



\$0

Est. Project Balance: 10/01/2014

Greenwood Stewart Phase 2	Ward	Begin Design	Begin Construction
	4	2019	2019
Description: Replace failing Reinforced Concrete Box (RCB) on new alignment and extend system to address other flooding issues. Use Low Impact Development (LID)	Eligible for Percent		No \$1,600,000
retrofits to address flooding issues.	Total Appropriated:		\$0
	Total City Project Co	ost:	\$1,600,000

Current Status:

10/1/14: Future Project

Factors Effecting Timing/Completion of Project:

Funding, Easements, Weather

Eligible Fundir	าต Sources:
-----------------	-------------

Future Ballot

FY	Eligible Funding Sources	Amount
2019	Future Ballot	\$1,600,000
		\$1,600,000



Kelly Detention Retrofit C49108	Ward	Begin Design	Begin Construction
	6	2013	2019
Description: Enhance existing detention basins to improve water quality	Eligible for Percent for Arts? Current Funding Request:		No \$180,000
	Total Appropriated:		\$91,333
	Total City Project Cost:		\$271,333
	Est. Project Balance: 10/	01/2014	\$39,806

3/10/14 - Preliminary Design

Factors Effecting Timing/Completion of Project:

Funding

Future Ballot

FY	Eligible Funding Sources	Amount
2020	Future Ballot	\$180,000
		\$180,000

Master Plan:

None

Huntridge Dr Buedras Gr. Sixth Ward	For the second s
Buttonwood Dr Kelly Detention Retrofit	k Dr

Martinshire Drive	Ward	Begin Design	Begin Construction
	4	2018	2018
Description: Reconstruct existing stormwater system and water quality improvements.	Eligible for Percent for Arts? Current Funding Request:		No \$250,000
	Total Appropriated:		\$0
	Total City Project Cost:		\$250,000
	Est. Project Balance: 10	/01/2014	\$0

10/1/14: Future project

Factors Effecting Timing/Completion of Project:

Funding

Eligible Fu	nding S	Sourc	ces:
-------------	---------	-------	------

Future Ballot

FY Eligible Funding Sources		Amount
2018	Future Ballot	\$250,000
		\$250,000



1620

Mill Creek Phase 3 C49111	Ward	Begin Design	Begin Construction
	5	2014	2017
Description: Improve flooding intersection of Valencia & El Cortez. Install water quality improvements.	Eligible for Percent for Arts? Current Funding Request:		No \$200,000
	Total Appropriated:		\$10,000
	Total City Project Co	ost:	\$210,000
	Est. Project Balance	: 10/01/2014	\$10,000

Current Status:

3/10/14: Design will begin if funding becomes available in FY2015

Factors Effecting Timing/Completion of Project:

Funding, weather, easements

Eligible Funding Sources:

Future Ballot and Enterprise Revenue

FY	Eligible Funding Sources	Amount
2017	Future Ballot	\$200,000
		\$200,000



Rockhill Rd	Ward	Begin Design	Begin Construction
	6	2018	2018
Description: Replace pipe/inlets-needs channel work to protect street	Eligible for Percent for Arts? Current Funding Request:		No \$550,000
	Total Appropriated:		\$0
	Total City Project Cost:		\$550,000
	Est. Project Balance: 10/	01/2014	\$0

10/1/14:Future project

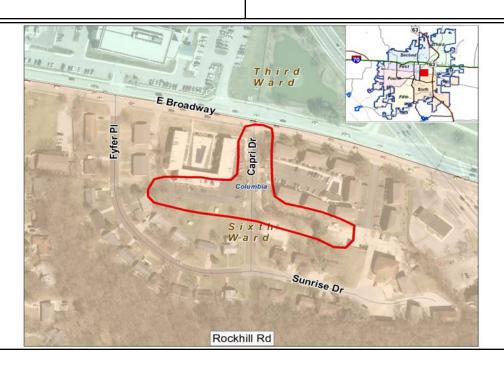
Factors Effecting Timing/Completion of Project:

Funding, easements, weather

Eliaible	Funding	Sources:
----------	----------------	----------

Future Ballot

FY	Eligible Funding Sources	Amount
2018	Future Ballot	\$550,000
		\$550,000



Rollins Rd at Rock Creek	Ward	Begin Design	Begin Construction
	4	2018	2018
Description: Replace failing corrugated metal pipe	Eligible for Percent for Arts? Current Funding Request:		No \$500,000
	Total Appropriated:		\$0
	Total City Project Cost:		\$500,000
	Est. Project Balance: 10/0	1/2014	\$0

Future Project

Factors Effecting Timing/Completion of Project:

Funding and weather

Eligible Funding Sources:	FY	Eligible Funding Sources	Amount
Future ballot	2016	Future Ballot	\$50,000
	2017	Future Ballot	\$450,000
			\$500,000
Master Plan:			



Stormwater Master Plan	Ward	Begin Design	Begin Construction
	NA	2017	2017
Description:	Eligible for Percent fo	or Arts?	No
Stormwater Utility Master Plan - Watershed studies	Current Funding Requ		\$400,00
	Total Appropriated:		\$
	Total City Project Cos	 st:	\$400,00
	Est. Project Balance:		\$
Current Status: 10/1/14 - Future Project			
Factors Effecting Timing/Completion of Project: Funding			
Eligible Funding Sources:	FY Eligible Fundii	na Sources	Amount
Future Ballot	2017 Future Ballot	<u>.g </u>	\$400,000
			\$400,000
Master Plan:			

3-5 Years

Vandiver/Sylvan Storm Drainage	Ward	Begin Design	Begin Construction
	3	2017	2018
Description: Reconstruction of storm water drainage on major arterial to relieve flooding. Includes water quality improvements.	Eligible for Percent for Arts? Current Funding Request: Total Appropriated:		No \$2,450,000 \$0
	Total City Project Cost:		\$2,450,000
	Est. Project Balance: 10/0	1/2014	\$0

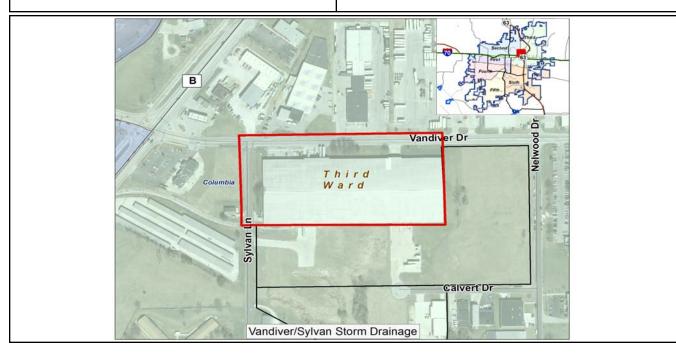
Current Status:

10/1/14: Future project

Factors Effecting Timing/Completion of Project:

Funding

Eligible Funding Sources:	FY	Eligible Funding Sources	Amount
Future Ballot	2017	Future Ballot	\$250,000
	2018	Future Ballot	\$1,450,000
	2019	Future Ballot	\$750,000
Master Plan:			\$2,450,000



West Blvd & Stadium Storm Pipe Rehab	Ward	Begin Design	Begin Construction
	4	2016	2017
Description: Rehab approximately 300LF of corrugated metal pipe near the West Blvd & Stadium intersection	Eligible for Percent for Arts? Current Funding Request:		No \$100,000
	Total Appropriated:		\$0
	Total City Project Cost:		\$100,000
	Est. Project Balance: 10/	01/2014	\$0

6/27/14: Proposed

Factors Effecting Timing/Completion of Project:

Unknown

Eligible Funding Sources:	FY	Eligible Funding Sources	Amount
Future Ballot	2016	Future FY 2015 Ballot	\$10,000
	2017	Future FY 2015 Ballot	\$90,000
			\$100,000
Master Plan: None			



Alan Lane	Ward	Begin Design	Begin Construction
	3	2021	2021
Description: Inlet/pipe/channel upgrade This is an old drainage system that is deteriorated	Eligible for Percent for Arts? Current Funding Request:		No \$240,000
and undersized and needs to be replaced.	Total Appropriated:		\$0
·	Total City Project Co	ost:	\$240,000
	Est. Project Balance	e: 10/01/2014	\$0

Future Project

Factors Effecting Timing/Completion of Project:

Funding

Eligible Funding Sources:

Future Ballot

FY	Eligible Funding Sources	Amount
2021	Future Ballot	\$240,000
		\$240,000



6-10 [°]	Years
-------------------	-------

Bourn Avenue	Ward	Begin Design	Begin Construction
	4	2021	2021
Description: Replacement of failing pipes and inlets, address some open channel concerns, install water quality	Eligible for Percent for Current Funding Reque		No \$650,000
improvements.	Total Appropriated:		\$0
	Total City Project Cost:		\$650,000
	Est. Project Balance: 1	0/01/2014	\$0

Current Status:

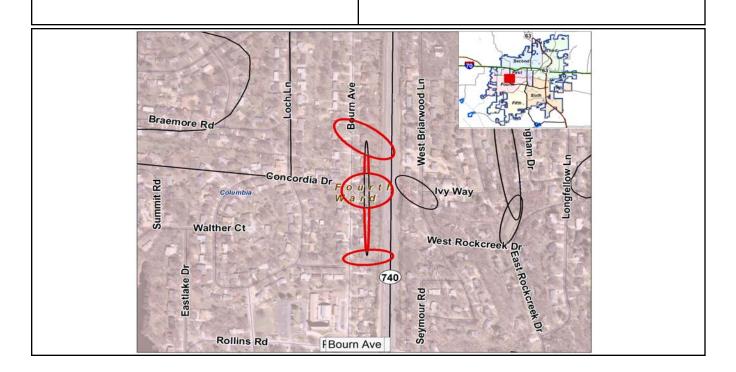
Conceptual

Factors Effecting Timing/Completion of Project:

Funding, easements, weather

Future Ballot

FY	Eligible Funding Sources	Amount
2021	Future Ballot	\$650,000
		\$650,000



6-10 Years

\$275,000

Braemore Drainage	Ward	Begin Design	Begin Construction
	4	2021	2022
Description: Reconstruct under sized existing stormwater system to reduce flooding issues. Includes water quality	Eligible for Percent for Ar		No
improvements.	Total Appropriated:	•	\$275,000 \$0
	Total City Project Cost:		\$275,000
	Est. Project Balance: 10/0	1/2014	\$0

Current Status:

Future project

Factors Effecting Timing/Completion of Project:

Funding

Eligible Funding Sources:	FY	Eligible Funding Sources	Amount
Future Ballot	2021	Future Ballot	\$27,500
	2022	Future Ballot	\$247,500

S. Eairview. Rd M. S. Eai	Dundee Dr. Highland
Summit I	Braemore Rd o
Braemore D	Drainage

Bray/Longwell Drainage	Begin Ward Design		Begin Construction
	4	2021	2021
Description: Swale modification and pipe extension to fix flooding problem in area	Eligible for Percent for Arts? Current Funding Request: Total Appropriated: Total City Project Cost:		No \$250,000
			\$0
			\$250,000
	Est. Project Balance: 10/0	01/2014	\$0

Future project

Factors Effecting Timing/Completion of Project:

Funding

Eligible Fun	dina S	Sour	ces:
--------------	--------	------	------

Future Ballot

FY	Eligible Funding Sources	Amount
2021	Future Ballot	\$250,000
		\$250,000



East Downtown	Ward	Begin Design	Begin Construction
	1	2019	2020
Description: Replace failing and undersized CMP from Hitt and Elm to College and Elm. Include water quality	Eligible for Percent for Current Funding Reque	No \$1,500,000	
improvements.	Total Appropriated:		\$0
	Total City Project Cost:		\$1,500,000
	Est. Project Balance: 10	0/01/2014	\$0

10/1/14: Future project

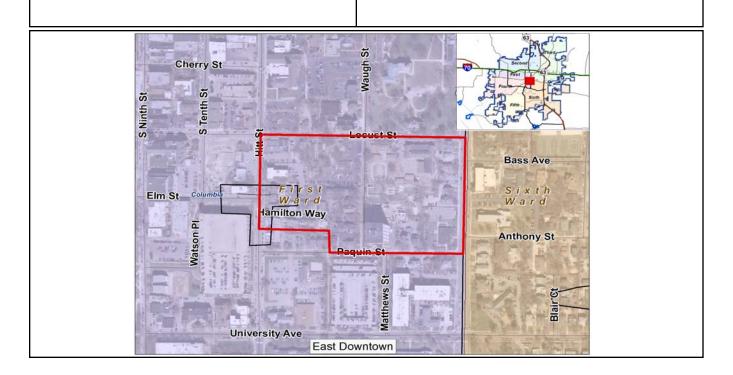
Factors Effecting Timing/Completion of Project:

Funding, easements, weather

Eligible	Funding	Sources:
----------	---------	----------

Future Ballot

FY Eligible Funding Sources		Amount
2019	Future Ballot	\$50,000
2020	Future Ballot	\$1,450,000
		\$1,500,000



East Point Storm Water Study	Begin Ward Design		Begin Construction
	6	2021	2021
Description: Study storm water at East Point	Eligible for Percent for Arts? Current Funding Request:		No \$50,000
	Total Appropriated:		\$0
	Total City Project Cost:		\$50,000
	Est. Project Balance: 10/0	01/2014	\$0

6/27/14: Conceptual

Factors Effecting Timing/Completion of Project:

Funding, weather, easements

Eligible Funding Sources:	FY	Eligible Funding Sources	Amount
Unfunded	2021	Unfunded	\$50,000
			\$50,000

Master Plan:

none

Columbia Sixt Ward	From Control of the C
East Pointe Stormwa	ater Study

English/Subella/Jake Drainage	Ward	Begin Design	Begin Construction
	4	2021	2022
Description: Upgrade existing system. Reconstruct existing stormwater system to reduce flooding issues.	Eligible for Percent for Arts? Current Funding Request:		No \$180,000
	Total Appropriated:		\$0
	Total City Project Cost:		\$180,000
	Est. Project Balance: 10/0	01/2014	\$0

Current Status:

Future project

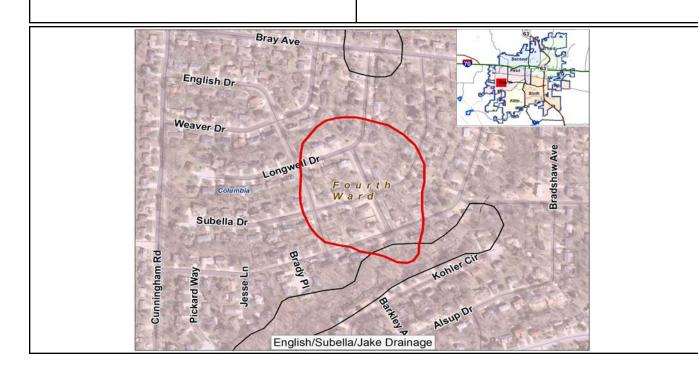
Factors Effecting Timing/Completion of Project:

Funding and RoW

Eligible Fun	dina S	Sour	ces:
--------------	--------	------	------

Future Ballot

FY	Eligible Funding Sources	Amount
2021	Future Ballot	\$18,000
2022	Future Ballot	\$162,000
		\$180.000



Garth-Jewell	Ward	Begin Design	Begin Construction
	1	2021	2021
Description: Replace failing infrastructure under the buildings, install water quality improvements.	Eligible for Percent for Arts? Current Funding Request:		No \$250,000
	Total Appropriated:		\$0
	Total City Project Cost:		\$250,000
	Est. Project Balance: 10	/01/2014	\$0

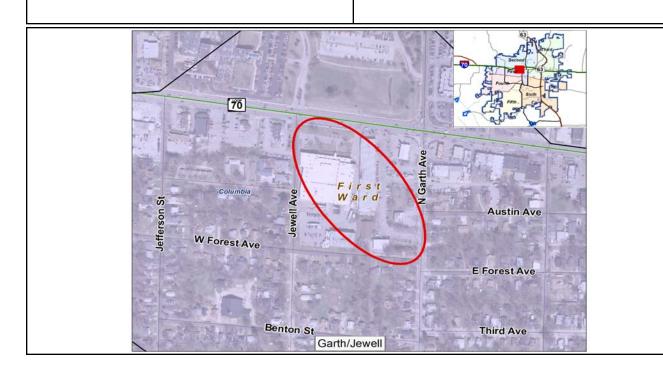
Conceptual

Factors Effecting Timing/Completion of Project:

Funding, weather, easements

Future Ballot

FY	Eligible Funding Sources	Amount
2021	Future Ballot	\$250,000
		\$250,000



6-10 Years

Gillespie Bridge Road	Ward	Begin Design	Begin Construction
	5	2021	2022
Description: Replace undersized corrugated metal pipe (CMP). May require road to be raised.	Eligible for Percent for Arts? Current Funding Request: Total Appropriated:		No \$600,000 \$0
	Total City Project Cost:		\$600,000
	Est. Project Balance: 10	/01/2014	\$0

Current Status:

Conceptual

Factors Effecting Timing/Completion of Project:

Funding, easements, weather

Eligible Funding Sources:	FY	Eligible Funding Sources	Amount
Future Ballot	2021	Future Ballot	\$60,000
	2022	Future Ballot	\$540,000
			\$600,000
Master Plan:			



Grasslands-Brandon Drainage	Ward	Begin Design	Begin Construction
	4	2021	2021
Description: Improve existing open channel system	Eligible for Percent for Arts? Current Funding Request:		No \$1,100,000
	Total Appropriated:		\$0
	Total City Project Cost:		\$1,100,000
	Est. Project Balance: 10/0	1/2014	\$0

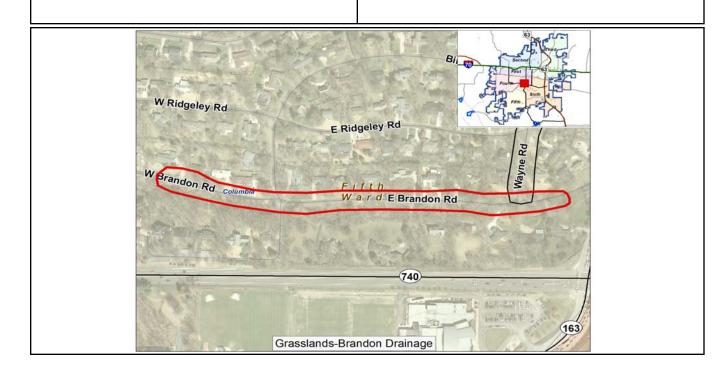
Future project

Factors Effecting Timing/Completion of Project:

Funding, property owners, weather

Future Stormwater Ballot

FY	Eligible Funding Sources	Amount
2021	Future Ballot	\$1,100,000
		\$1,100,000



Greenwood South	Ward	Begin Design	Begin Construction
	4	2022	2022
Description: Replace failing CMP, address flooding concerns and erosion at outlet.	Eligible for Percent for Arts? Current Funding Request:		No \$200,000
	Total Appropriated:		\$0
	Total City Project Cost:		\$200,000
	Est. Project Balance: 10	/01/2014	\$0

Conceptual

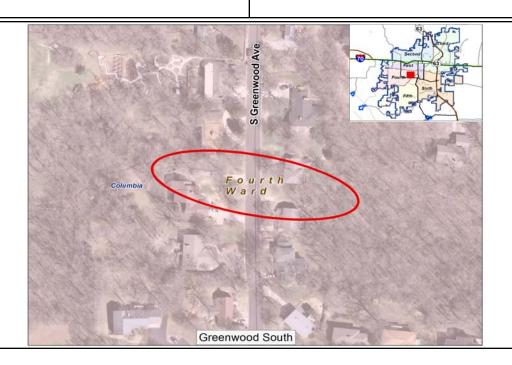
Factors Effecting Timing/Completion of Project:

Funding, easements, weather

	Eligible	Funding	Sources:
--	----------	---------	----------

Future Ballot

FY	Eligible Funding Sources	Amount		
2022	Future Ballot	\$200,000		
		\$200,000		



Hickman & 6th & 7th	Ward	Begin Design	Begin Construction
	1	2022	2022
Description: Replace undersized, failing box culvert, create an overflow section, replace failing pipes. Install water quality improvements.	Eligible for Percent for Arts? Current Funding Request:		No \$950,000
quality improvements.	Total Appropriated:		\$0
	Total City Project Cost:		\$950,000
	Est. Project Balance: 10/0	01/2014	\$0

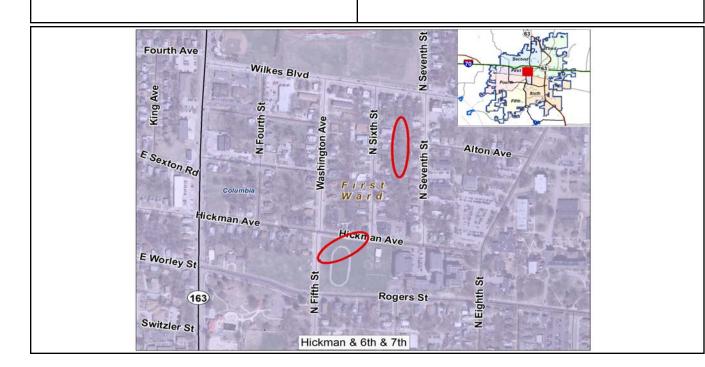
Conceptual

Factors Effecting Timing/Completion of Project:

Funding, easements, weather

Future Ballot

FY	Eligible Funding Sources	Amount
2022	Future Ballot	\$950,000
		\$950,000



Hinkson Avenue	Ward	Begin Design	Begin Construction	
	3	2021	2022	
Description: Design and replace undersized system from Ann and Amelia to Hinkson Ave and Old 63, including Stephens Stables.	Eligible for Percent for Arts? Current Funding Request: Total Appropriated:		No \$300,000 \$0	
	Total City Project Cost:		\$300,000	
	Est. Project Balance: 10		\$0	

Future Project

Factors Effecting Timing/Completion of Project:

funding

Eligible Funding Sources:

Future Ballot

FY	Eligible Funding Sources	Amount
2022	Future Ballot	\$300,000
		\$300,000



Detail Project Page)5
---------------------	----

Lea	wΟ	oa	Sub	αıν	ISIO

Description:

Replace undersized corrugated metal pipe (CMP) system that is failing. Extend storm drainage system to alleviate flooding. Install water quality improvements. In coordination or follow up to the Braemore project.

Ward	Begin Design	Begin Construction
4	2021	2022
Eligible for Percent for A	No	
Current Funding Request:		\$1,775,000
Total Appropriated:		\$0
Total City Project Cost:	\$1,775,000	
Est. Project Balance: 10/01/2014		\$0

Current Status:

Conceptual

Factors Effecting Timing/Completion of Project:

Funding, easements, weather

Eligible Funding Sources:

Future Ballot

FY	Eligible Funding Sources	Amount		
2022	Future Ballot	\$1,775,000		
		\$1,775,000		



Mary Jane Jamesdale	Ward	Begin Design	Begin Construction
	3	2023	2023
Description: Alleviate street flooding and erosion issues.	Eligible for Percent for Arts? Current Funding Request:		No \$150,000
	Total Appropriated:		\$0
	Total City Project Cost:		\$150,000
	Est. Project Balance: 10/0	1/2014	\$0

Conceptual

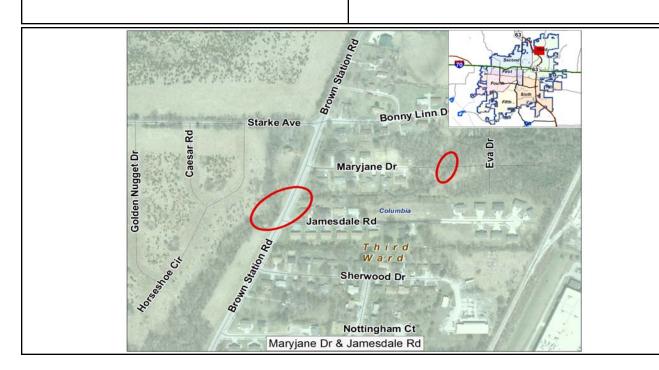
Factors Effecting Timing/Completion of Project:

Funding, easements, weather

Eligible Fu	ındina	Sources:
-------------	--------	----------

Future Ballot

FY	Eligible Funding Sources	Amount
2023	Future Ballot	\$150,000
		\$150,000



Mill Creek Detention Retrofits	Ward	Begin Design	Begin Construction
	5	2023	2023
Description: Retrofit detention basins on PUD properties for the	Eligible for Percent for A	rts?	No
water quality storm.	Current Funding Request	: :	\$300,000
	Total Appropriated:		\$0
	Total City Project Cost:		\$300,000
	Est. Project Balance: 10/0	01/2014	\$0

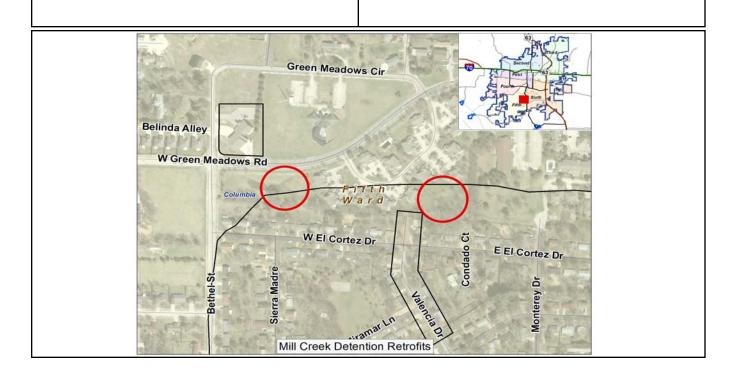
Conceptual

Factors Effecting Timing/Completion of Project:

Funding, easements, weather

Future Ballot

FY	Eligible Funding Sources	Amount
2023	Future Ballot	\$300,000
		\$300,000



Mitigation Bank Program	Ward	Begin Design	Begin Construction
	1, 2, 3, 4, 5, 6	2017	2021
Description: Funding to creek stream bank & wetland mitigation	Eligible for Percent for	Arts?	No
projects that can be used as a mitigation bank for	Current Funding Reque	st:	\$1,000,000
other projects constructed in Columbia	Total Appropriated:		\$0
	Total City Project Cost:		\$1,000,000
	Est. Project Balance: 10	/01/2014	\$0
Current Status:			

6/27/14: Proposed

Factors Effecting Timing/Completion of Project:

Unknown

Sallot \$200,000
Sallot \$200,000
Sallot \$200,000
Sallot \$200,000
Sallot\$200,000
\$1,000,000

6-10 Years

Nebraska Avenue	Ward	Begin Design	Begin Construction
	1	2020	2020
Description: Replace undersized system to alleviate severe street flooding. Use water quality retrofits to address possible "hot spot" concerns.	Eligible for Percent for Al Current Funding Request Total Appropriated:		No \$350,000 \$0
	Total City Project Cost:		\$350,000
	Est. Project Balance: 10/0	1/2014	\$0

Current Status:

Preliminary

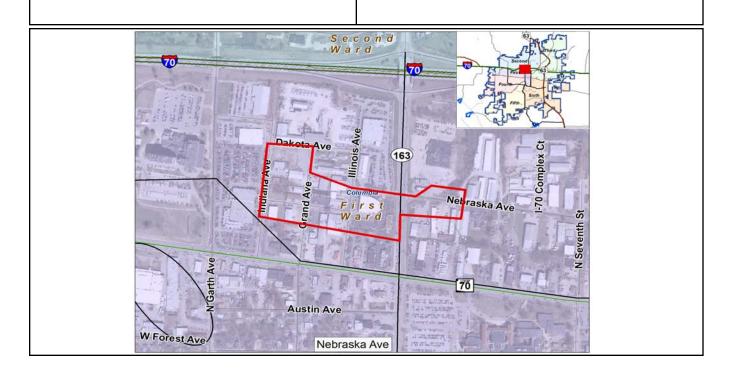
Factors Effecting Timing/Completion of Project:

Funding, easements, weather

Eligible Fu	ındina	Sources:
-------------	--------	----------

Future Ballot

FY	Eligible Funding Sources	Amount
2020	Future Ballot	\$350,000
		\$350,000



Old Plank Storm Drainage - South Side	Ward	Begin Design	Begin Construction
	5	2023	2023
Description: Improve roadside ditches to handle stormwater	Eligible for Percent for Ai Current Funding Request		No \$162,000
	Total Appropriated:		\$0
	Total City Project Cost:		\$162,000
	Est. Project Balance: 10/0	01/2014	\$0

Future project

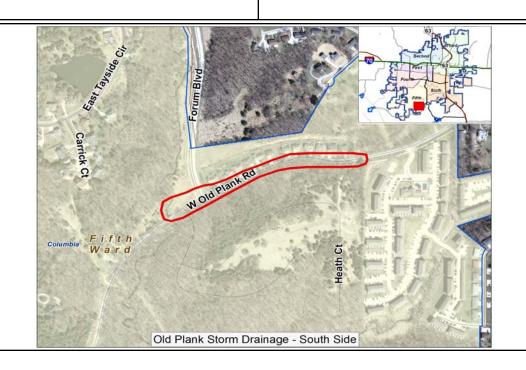
Factors Effecting Timing/Completion of Project:

Funding, development

Eligible Funding Source

Future Ballot

FY	Eligible Funding Sources	Amount
2023	Future Ballot	\$162,000
		\$162,000



Parkade Blvd and Plaza	Ward	Begin Design	Begin Construction
	1	2023	2023
Description: Replace undersized and failing system and install detention and water quality improvements.	Eligible for Percent for Ar Current Funding Request		No \$350,000
	Total Appropriated:		\$0
	Total City Project Cost:		\$350,000
	Est. Project Balance: 10/0	1/2014	\$0

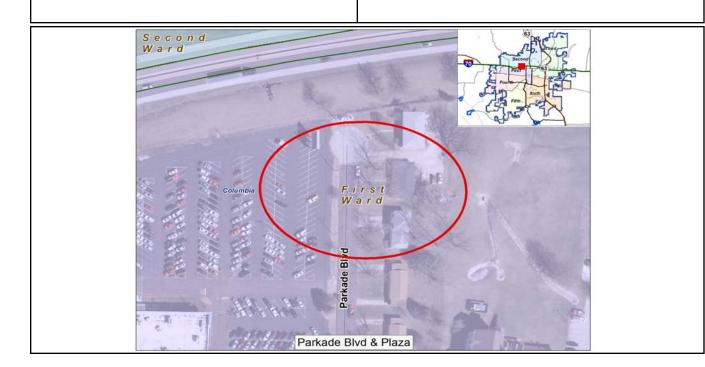
Conceptual

Factors Effecting Timing/Completion of Project:

Funding, easements, weather

Future Ballot

FY	Eligible Funding Sources	Amount
2023	Future Ballot	\$350,000
		\$350,000



Proctor Drive	Ward	Begin Design	Begin Construction
	2	2023	2023
escription: MP Culvert replacement due to street flooding. Eligible for Percent for Arts? Current Funding Request:			No \$600,000
	Total Appropriated:		\$0
	Total City Project Cost:		\$600,000
	Est. Project Balance: 10/	01/2014	\$0

Future project

Factors Effecting Timing/Completion of Project:

Funding

Future Ballot

FY	Eligible Funding Sources	Amount
2023	Future Ballot	\$600,000
		\$600,000



6-10 Years

Rockingham - E. Briarwood	Ward	Begin Design	Begin Construction
	4	2023	2023
Description: Replace undersized CMP system that is failing.	Eligible for Percent fo	or Arts?	No
Backyard flooding to be addressed. Install water quality improvements to help culvert at Rollins Road.	Current Funding Req	uest:	\$550,000
quality improvements to help curvert at Rollins Road.	Total Appropriated:		\$0
	Total City Project Cos	st:	\$550,000
	Est. Project Balance:	10/01/2014	\$0

Current Status:

Conceptual

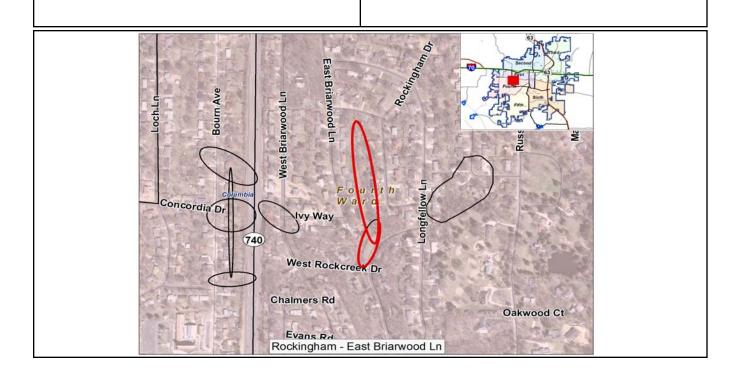
Factors Effecting Timing/Completion of Project:

Funding, easements, weather

Eligible Fu	ındina	Sources:
-------------	--------	----------

Future Ballot

FY	Eligible Funding Sources	Amount
2023	Future Ballot	\$550,000
		\$550,000



Rollins/Cowan/Ridge Drainage	Ward	Begin Design	Begin Construction
	4	2024	2024
Description: Inlet/pipe replacement	Eligible for Percent for Arts? Current Funding Request:		No \$170,000
	Total Appropriated:		\$0
	Total City Project Cost:	otal City Project Cost:	
	Est. Project Balance: 10/0	1/2014	\$0

Future project

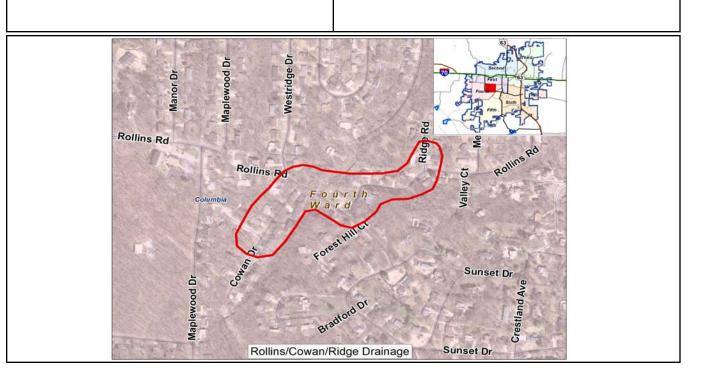
Factors Effecting Timing/Completion of Project:

funding

Eligible Funding Sources:

Future Ballot

FY	Eligible Funding Sources	Amount
2024	Future Ballot	\$170,000
		\$170,000



Royal Lytham - Fallwood C49090	Ward	Begin Design	Begin Construction
	5	2010	2020
Description: Reconstruct existing stormwater system to reduce flooding issues, including water quality improvements	Eligible for Percent for Arts? Current Funding Request:		No \$376,500
	Total Appropriated:		\$33,500
	Total City Project Cost:		\$410,000
	Est. Project Balance: 10)/01/2014	\$10,963

10/1/14: Project on hold due to funding.

Factors Effecting Timing/Completion of Project:

Funding, permits

Eligible Funding Sources:

Enterprise Revenue and Future Ballot

F	Y Eligible Funding Sources	Amount
20	20 Future Ballot	\$376,500
		\$376,500



Seventh and Locust	Ward	Begin Design	Begin Construction
	1	2021	2021
Description: Replace failing rock box. Help protect building at 7th and Cherry from flooding. Add water quality	Eligible for Percent for A Current Funding Reques	rts?	No \$1,200,000
treatment - tree planters or other devices - to system to 8th & Cherry.	Total Appropriated:		\$0
•	Total City Project Cost:		\$1,200,000
	Est. Project Balance: 10/0	01/2014	\$0

Future Project

Factors Effecting Timing/Completion of Project:

Funding and Weather

Eligible	Funding	Sources:
----------	---------	----------

Future Ballot

FY	Eligible Funding Sources	Amount
2021	Unfunded	\$1,200,000
		\$1,200,000

Master Plan:

None

S Seventh St.	
Locust St Columbia First Ward	
S Seventh S	
Seventh and Locust	

Sexton Road at Jackson	Ward	Begin Design	Begin Construction
	1	2020	2020
Description: Replace existing stormwater system to reduce flooding issues.	Eligible for Percent for Arts? Current Funding Request:		No \$315,000
	Total Appropriated:		\$0
	Total City Project Cost:		\$315,000
	Est. Project Balance: 10	/01/2014	\$0

Current Status:

10/1/14: Future Project

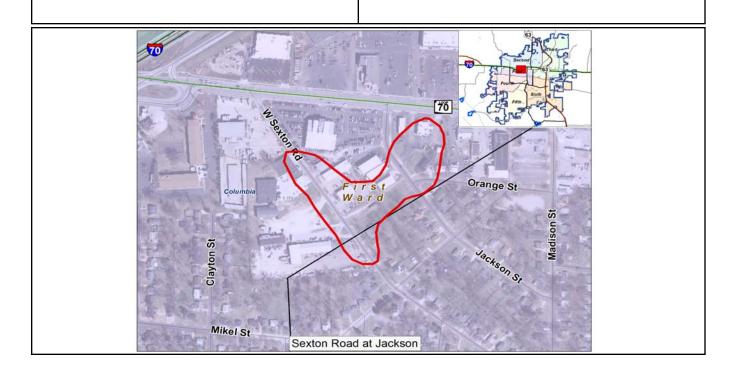
Factors Effecting Timing/Completion of Project:

Funding

Eligible Funding Sources:

Future Ballot

FY	Eligible Funding Sources	Amount
2020	Future Ballot	\$315,000
		\$315,000



Sexton/McBaine Drainage	Ward	Begin Design	Begin Construction
	1	2020	2020
Description: Replace existing storm water drain to reduce flooding issues.	Eligible for Percent for Arts? Current Funding Request:		No \$265,500
	Total Appropriated:		\$0
	Total City Project Cost:		\$265,500
	Est. Project Balance: 10	/01/2014	\$0

Current Status:

10/1/14: Future project

Factors Effecting Timing/Completion of Project:

Funding

Future Ballot

FY	Eligible Funding Sources	Amount
2020	Future Ballot	\$265,500
		\$265,500



Sixth & Elm Storm Drain Replacement C49109

Detail Project Pages

Description:

This proposed project involves replacing approximately 320 feet of 60-inch by 48-inch reinforced concrete box (RCB) between S. Fifth Street and S. Sixth Street near Elm Street. The existing RCB is approximately 100 years old and is in poor structural condition.

Ward	Begin Design	Begin Construction
1	2013	2024
Eligible for Percent for A	rts?	No
Current Funding Request:		\$700,000
Total Appropriated:		\$27,500
Total City Project Cost:		\$727,500
Est. Project Balance: 10/01/2014		\$27,500

Current Status:

10/1/14 - Future Project

Factors Effecting Timing/Completion of Project:

Easements, funding and weather

Eligible Funding Sources:

Future Ballot

FY	Eligible Funding Sources	Amount
2024	Future Ballot	\$700,000
		\$700,000

Master Plan:

none

Stewart Park Drainage	Begin Ward Design		Begin Construction
	1	2024	2024
Description: Drainage improvements/erosion stabilization	Eligible for Percent for Arts? Current Funding Request:		No \$100,000
	Total Appropriated:		\$0
	Total City Project Cost:		\$100,000
	Est. Project Balance: 10/	01/2014	\$0

10/1/14: Future project

Factors Effecting Timing/Completion of Project:

Funding, Board of Directors of the park

	Eligible	Funding	Sources:
--	----------	---------	----------

Future Ballot

FY	Eligible Funding Sources	Amount
2024	Future Ballot	\$100,000
		\$100,000



Wayne Road	Ward	Begin Design	Begin Construction
	1	2024	2024
Description: Reconstruct existing storm water system in Grasslands	Eligible for Percent fo		No \$75,000
	Total Appropriated:		\$0
	Total City Project Cost:		\$75,000
	Est. Project Balance:	10/01/2014	\$0

Future project

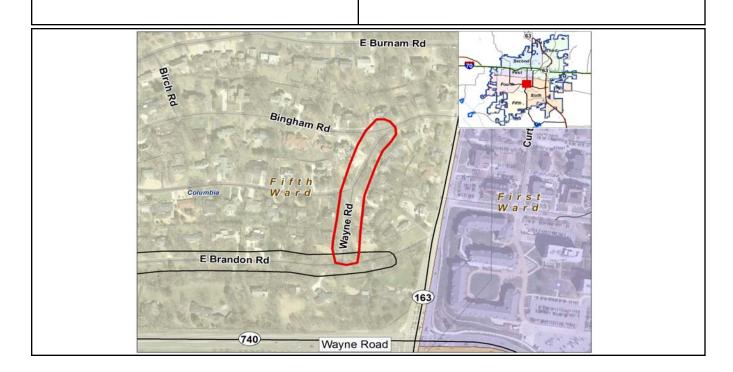
Factors Effecting Timing/Completion of Project:

Funding

Eligible Fu	ındina	Sources:
-------------	--------	----------

Future Ballot

FY	Eligible Funding Sources	Amount
2024	Future Ballot	\$75,000
		\$75,000



6-10 Years

West Briarwood	Ward	Begin Design	Begin Construction
	4	2020	2020
Description: Alleviate structure flooding and street flooding.	Eligible for Percent for A	rts?	No
Address open channel issues and failing retaining	Current Funding Request:		\$250,000
wall. Include water quality improvements.	Total Appropriated:		\$0
	Total City Project Cost:		\$250,000
	Est. Project Balance: 10/	01/2014	\$0

Current Status:

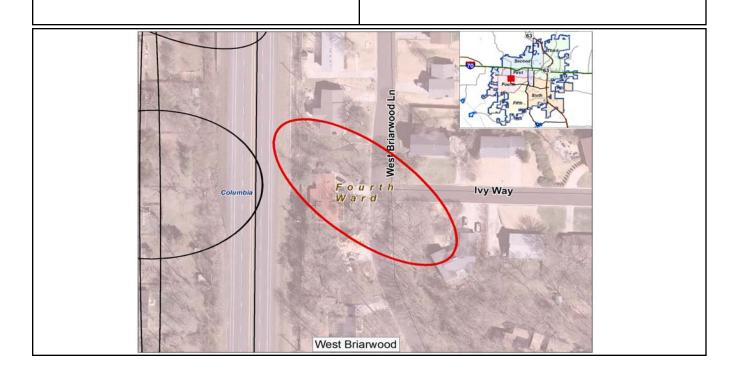
Conceptual

Factors Effecting Timing/Completion of Project:

Funding, easements, weather

Future Ballot

FY	Eligible Funding Sources	Amount
2020	Future Ballot	\$250,000
		\$250,000



Woodland-Northridge Drainage	Begin Ward Design		Begin Construction
	3	2024	2024
Description: Reconstruction of existing stormwater system, to reduce flooding issues	Eligible for Percent for Arts? Current Funding Request:		No \$400,000
	Total Appropriated:		\$0
	Total City Project Cost:		\$400,000
	Est. Project Balance: 10/01/2014		\$0

Future project

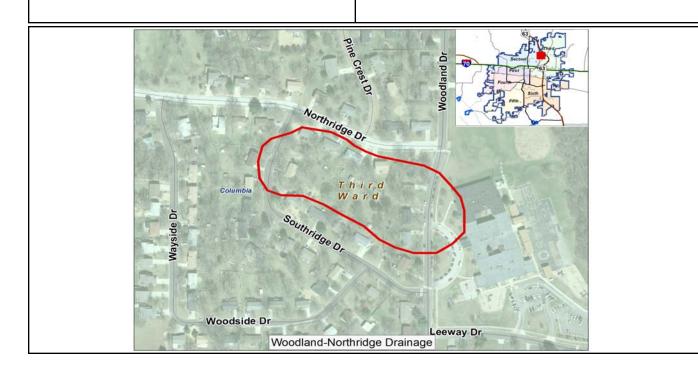
Factors Effecting Timing/Completion of Project:

Funding

Eligible Fu	ındina	Sources:
-------------	--------	----------

Future Ballot

FY	Eligible Funding Sources	Amount
2024	Future Ballot	\$400,000
		\$400,000



Worley Again East	Ward	Begin Design	Begin Construction
	1	2024	2024
Description: Replace undersized system and install detention and water quality improvements.	Eligible for Percent for Arts? Current Funding Request:		No \$1,400,000
	Total Appropriated:		\$0
	Total City Project Cost:		\$1,400,000
	Est. Project Balance: 10/0	1/2014	\$0

Conceptual

Factors Effecting Timing/Completion of Project:

Funding, easements, weather

Eligible Fu	ındina	Sources:
-------------	--------	----------

Future Ballot

FY	Eligible Funding Sources	Amount
2024	Future Ballot	\$1,400,000
		\$1,400,000



Storm Water 10+ Year Projects

	Project Name	Ward
1	2302 Business 70 East [ID: 1372]	3
2	Nifong & Bethel Drainage Project [ID: 1475]	5
3	Pear Tree Circle Storm Drainage [ID: 834]	5
4	Rangeline Street Smith Street [ID: 1478]	1
5	Salt Storage Site Improvements [ID: 1320]	2
6	Sappington Drainage [ID: 823]	4

⁶ Projects

Solid Waste Projects

Planning

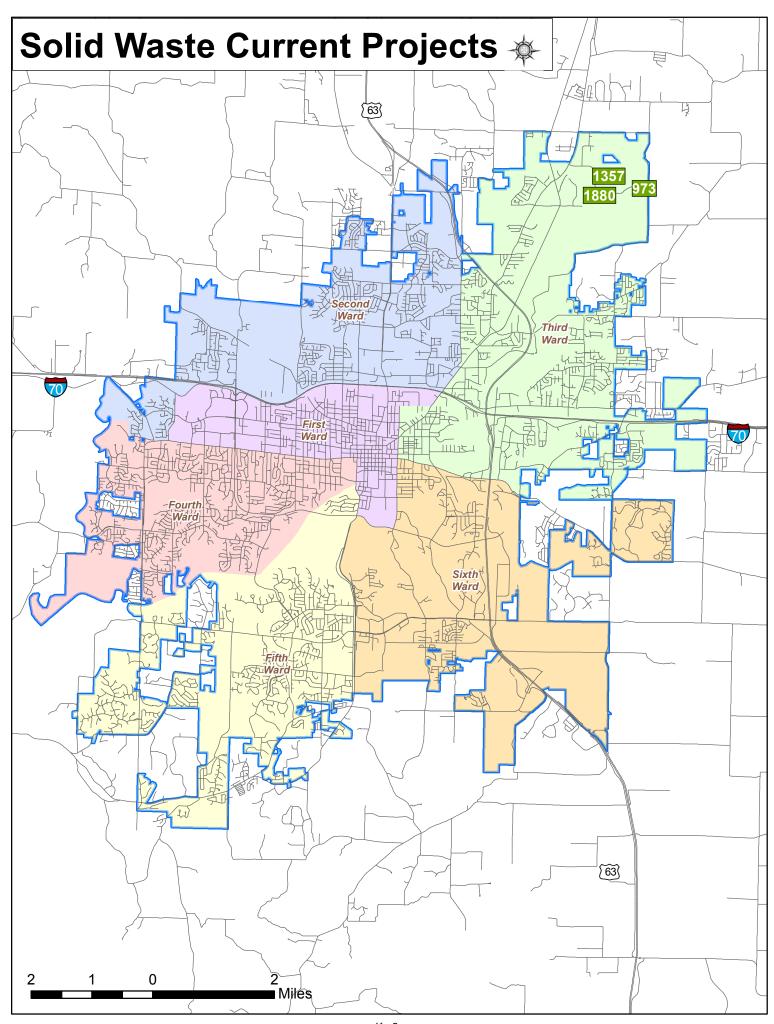
The multi-year Capital Improvement Plan (CIP) Budget is updated annually. Collections, Recovery and Disposal functions of the utility require facility expansions periodically to account for collections and administration needs, material handling and disposal space and initiatives required by regulatory requirements. Evaluation for CIP needs is influenced by the quantity of material collected and received for processing and disposal. As landfill space is consumed, plans must be implemented for the next disposal cell and, eventually, the regulatory permitting of additional disposal space.

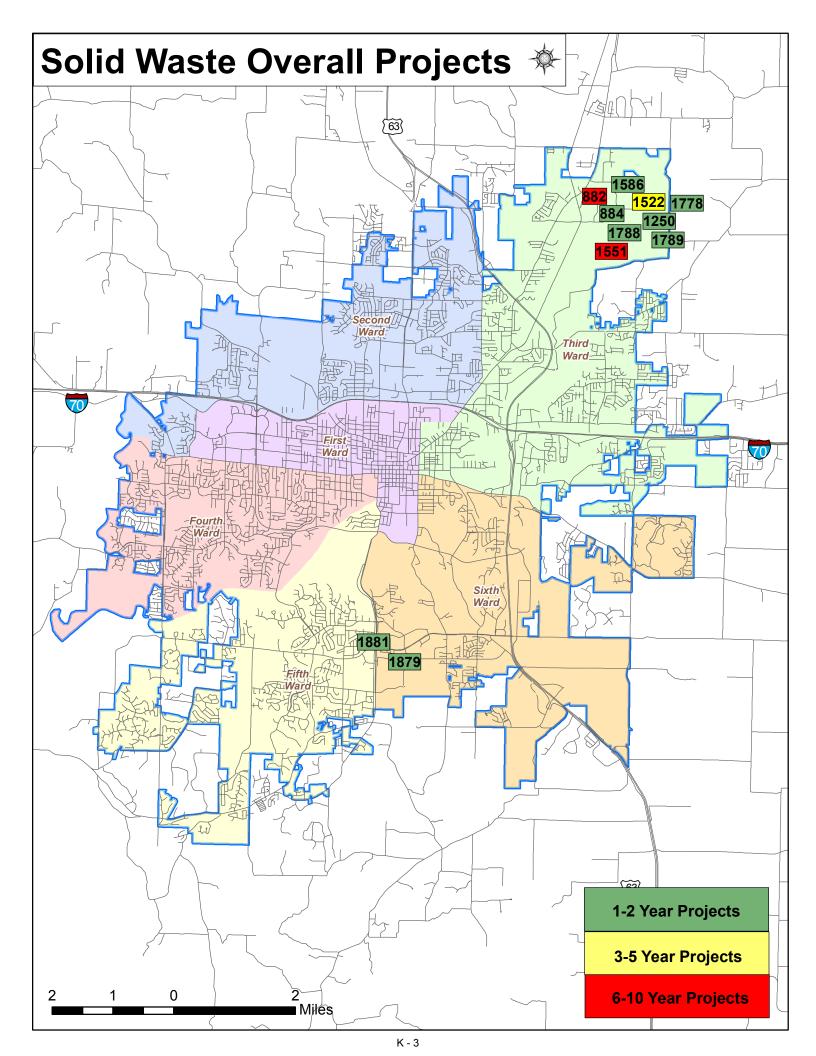
Recycling quantities and material market development over time justifies expansion of the Material Recovery Facility. As food waste collection grows and additional composting opportunities arise, expansion of the Compost Facility and/or remote mulch sites may be required. Other items may be required or deemed economically justifiable to provide additional capacity or improve efficiency of operations.

Funding

Funding is primarily derived from enterprise revenue. In addition, since the early 1990's the City has taken advantage of available grant funding to expand recovery efforts (recycling, composting, waste minimization).

The Solid Waste Management Master Visioning Plan was developed in summer 2008 to outline a direction for the future. The plan was updated in 2011. This visioning plan includes types of collection, equipment, landfill and material recovery programs. A cost-of-service study is being conducted in 2014 to determine rates required to sustain and expand the division as the City grows and industry standards and regulations evolve.





Solid Waste	CIP Pro	jects
-------------	---------	-------

	Project Name	Status	Ward	Begin Constru- tion	Total c- Appro- priated	Funding Still Needed	Unfunded/ Future Ballot Amount
	Annual						
1	Methane Gas Extraction Wells - C48031 [ID: 883]	On-going	3	2014	\$1,625,947	\$500,000	
	1 Projects				\$1,625,947	\$500,000	\$0
	Project Name	Status	Ward	Begin Constru- tion	Total c- Project Cost	Funding Still Needed	Unfunded/ Future Ballot Amount
	Current						
1 2 3	Landfill Cell #5 C48042 [ID: 973] Landfill Entry Road Reconstruction [ID: 1880] Stimulus Landfill Gas Plant EMC- C4801J [ID: 1357]	In Service Proposed In Service	3 3 3	2011 2014 2011	\$3,480,000 \$175,000 \$425,275		
	3 Projects				\$4,080,275	\$0	\$0
	1-2 Years						
1 2 3 4 5 6 7	Agriturf for Bioreactor Cell C48050 [ID: 1586] Collection and Admin Relocation-Landfill C48048 [ID: 1250] Landfill Wetlands [ID: 1788] Leachate Storage & Handling - C48051 [ID: 1778] LF Gas to Energy (LFGE) Heat Recovery Syst -C48054 [ID: 1788] Recycling Drop-off Site - S. Providence Rd [ID: 1881] State Farm Parkway off Nifong Connector drop off [ID: 1879]	Proposed Preliminary Design Proposed Proposed 9] Proposed Preliminary Design Preliminary Design	3 3 3 3 5 6	2016 2015 2016 2015 2015 2015 2015	\$255,000 \$4,670,000 \$225,000 \$755,000 \$325,000 \$75,000 \$20,000	\$255,000 \$225,000	
	7 Projects				\$6,325,000	\$480,000	\$0
	3-5 Years						
1 2 3	Disposal Cell #6 [ID: 1522] Landfill Expansion Permitting [ID: 1585] Material Recovery Facility Phase 1 - C48055 [ID: 884]	Proposed Proposed Proposed	3 3 3	2017 2019 2017	\$4,300,000 \$600,000 \$1,500,000	\$4,300,000 \$600,000 \$1,300,000	\$4,000,000 \$1,300,000
	3 Projects				\$6,400,000	\$6,200,000	\$5,300,000
	6-10 Years						
1 2	Household Hazardous Waste Building [ID: 882] Material Recovery Facility Expansion Phase 2 [ID: 1551]	Proposed Proposed	3 3	2024 2024	\$350,000 \$2,400,000	\$350,000 \$2,400,000	
	2 Projects				\$2,750,000	\$2,750,000	\$0
	16 Total Projects				\$21,181,222	\$9,930,000	\$5,300,000

Agriturf for Bioreactor Cell C48050

Description:

Install Agriturf to outer slope of bioreactor cell. Material performs as intermediate cover, provides erosion control by replacing vegetative cover (regulatory compliance) and acts as landfill gas collection device.

Ward	Begin Design	Begin Construction
3	2016	2016
Eligible for Percent for A	No	
Current Funding Reques	\$255,000	
Total Appropriated:	\$0	
Total City Project Cost:	\$255,000	
Est. Project Balance: 10	\$0	

Current Status:

9/15/14: Future project to enhance bioreactor gas collection system and maintain erosion control/vegetative compliance for MDNR solid waste management permit.

Factors Effecting Timing/Completion of Project:

Weather and funding

Eligible Funding Sources:

Enterprise Revenue

FY	Eligible Funding Sources	Amount
2016	Ent Rev	\$255,000
		\$255,000

Master Plan:

2011 Solid Waste Management Master Visioning Plan



Collection	and	Admin	Relocation-L	andfill
C48048				

Description:

Move solid waste collection and administration operation currently housed at the Grissum Building to new complex located at the landfill property.

Ward	Begin Design	Begin Construction
3	2013	2015
Eligible for Percent for A	No	
Current Funding Reques	\$0	
Total Appropriated:	\$4,670,000	
Total City Project Cost:	\$4,670,000	
Est. Project Balance: 10/	\$4,292,947	

Current Status:

10/21/14: Public Hearing held 10/20/14; Finalizing design to prepare bid documents to bring forth for Call for Bid for council agenda. Project on hold until Council approves building design and use of designated loan funds.

Factors Effecting Timing/Completion of Project:

Funding and weather

Eligible Funding Sources:

Ent Rev

FY	Eligible Funding Sources	Amount
2015	Designated Loan Fund	\$2,500,000
2015	Ent Rev	\$1,500,000
		\$4,000,000

Master Plan:

2011 Solid Waste Management Master Visioning Plan



Landfill Wetlands

Description:

Construct tertiary wetland at the landfill to receive stormwater discharge from three current NPDES outfalls. This will provide additional water quality improvement staging prior to any throughput to Hinkson Creek. Stormwater from these outfalls has had difficulty meeting regulatory requirement sampling parameter limits in recent years.

Ward	Begin Design	Begin Construction
3	2014	2016
Eligible for Percent for Arts?		No
Current Funding Request:		\$225,000
Total Appropriated:		\$0
Total City Project Cost:		\$225,000
Est. Project Balance: 10/01/2014		\$0

Current Status:

9/15/14: Design complete, ready to be constructed when resources are available.

Factors Effecting Timing/Completion of Project:

Weather, Funding

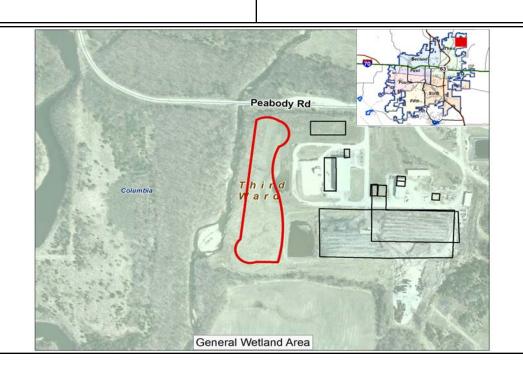
Eligible Funding Sources:

Enterprise Revenue

FY	Eligible Funding Sources	Amount
2016	Ent Rev	\$225,000
		\$225,000

Master Plan:

Yes, Solid Waste Master Plan, Updated 2011



Leachate Storage & Handling - C48051

Description:

Construct storage and treatment/handling/recirculation system for landfill leachate to address analysis limitations for wastewater treatment permit regulatory compliance.

Ward	Begin Design	Begin Construction
3	2014	2015
Eligible for Percent for Arts?		No
Current Funding Request:		\$0
Total Appropriated:		\$755,000
Total City Project Cost:		\$755,000
Est. Project Balance: 10/01/2014		\$755,000

Current Status:

9/15/14: Option evaluation completed by Burns & McDonnell Engineering. Discussions ongoing.

Factors Effecting Timing/Completion of Project:

Funding, weather, WWTP permit requirments

Eligible Funding Sources:

Enterprise Revenue

FY	Eligible Funding Sources	Amount
2015	Ent Rev	\$133,584
		\$133.584

Master Plan:

None

Columbia T h	
Peabody Rd	age/ Handling

LF Gas to Energy (LFGE) Heat Recovery Syst -C48054

Description:

Modify Bioenergy Plant heat recovery system to incorporate engine #3 (new fall 2013) for redundancy and use for Solid Waste Collection-Administration-Maintenance Facility and Truck Wash.

Ward	Begin Design	Begin Construction
3	2014	2015
Eligible for Percent for Arts?		No
Current Funding Request:		\$0
Total Appropriated:		\$325,000
Total City Project Cost:		\$325,000
Est. Project Balance: 10/01/2014		\$325,000

Current Status:

10/21/14: Public Hearing held 10/20/14; Preparing for Call for Bid in conjunction with the Solid Waste Admin/Collections facility project.

Factors Effecting Timing/Completion of Project:

Needs to be installed to provide backup heat to current system as well as capacity expansion for new facilities planned for FY2015

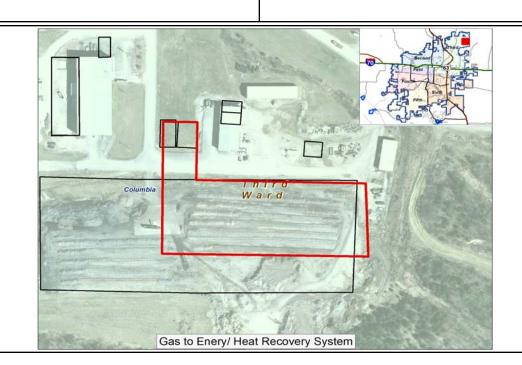
Eligible Funding Sources:

Enterprise Revenue

FY	Eligible Funding Sources	Amount
2015	Ent Rev	\$325,000
		\$325,000

Master Plan:

Solid Waste Master Plan, Updated 2011



Recycling Drop-off Site - S. Providence Rd

Description:

Construct new public drop-off Center for recycling. The southern area of the City, particularly the southwestern quadrant, has no drop-off south of Broadway or west of Providence. Constructing on City property provides the security against needing to move as development expands to "borrowed" sites.

Ward	Begin Design	Begin Construction
5	2014	2015
Eligible for Percent for A	rts?	No
Current Funding Request:		\$0
Total Appropriated:		\$75,000
Total City Project Cost:		\$75,000
Est. Project Balance: 10/01/2014		\$39,302

Current Status:

9/15/14: Evaluating design options and detailing costs.

Factors Effecting Timing/Completion of Project:

Weather

Eligible Funding Sources:

Enterprise revenue

Master Plan:

2012 Solid Waste

FΥ	Eligible Funding Sources	Amount
----	--------------------------	--------



Detail Project Pages

1-2 Years

State Farm Parkway off Nifong Connector drop off

Description:

Design and construct a landscaping and fencing plan to assist in keeping debris from leaving the site at Grindstone area recycling drop-off (State Farm Parkway).

Ward	Begin Design	Begin Construction
6	2014	2015
Eligible for Percent for A	No	
Current Funding Request:		\$0
Total Appropriated:		\$20,000
Total City Project Cost:		\$20,000
Est. Project Balance: 10/01/2014		\$0

Current Status:

9/15/14: Evaluating options.

Factors Effecting Timing/Completion of Project:

Weather

Eligible Funding Sources:

Prior year enterprise revenue

Master Plan:

none

FY	Eligible Funding Sources	Amount
----	--------------------------	--------



Est. Project Balance: 10/01/2014

\$0

Disposal Cell #6	Ward	Begin Design	Begin Construction
	3	2016	2017
Description: Current landfill disposal cell number 5 is projected to be filled to designed intermediate level in January	Eligible for Percent f		No \$4,300,000
2017. A new disposal cell must be ready at that time. It takes about a year to design and build a new	Total Appropriated:		\$0
disposal cell.	Total City Project Co	ost:	\$4,300,000

Current Status:

10/1/14: Future Project

Factors Effecting Timing/Completion of Project:

Weather

Eligible Funding Sources:

Enterprise Revenue

FY	Eligible Funding Sources	Amount
2016	Ent Rev	\$300,000
2017	Future Bond	\$4,000,000
		\$4.300.000

Master Plan:



Landfill Expansion Permitting	Ward	Begin Design	Begin Construction
	3	2017	2019
Description: Permitting of new disposal areas with the Missouri DNR takes 5 years or more on existing property. Our capacity projections on currently permitted space result in fill completion around 2022-2024	Eligible for Percent for Arts?		No
	Current Funding Request:		\$600,000
	Total Appropriated:		\$0
	Total City Project Co	st:	\$600,000
	Est. Project Balance:	10/01/2014	\$0
Current Status:			

10/1/14 - Future Project

Factors Effecting Timing/Completion of Project:

Pace of filling current space, funding

Eligible Funding Sources:	FY	Eligible Funding Sources	Amount
Enterprise Revenue	2017	Ent Rev	\$200,000
•	2018	Ent Rev	\$200,000
	2019	Ent Rev	\$200,000
Master Plan: 2011 Solid Waste Management Master Visioning Plan			\$600,000

Material Recovery Facility Phase 1 - C48055	Ward	Begin Design	Begin Construction
	3	2015	2017
Description: Expansion of the MRF Phase 1	Eligible for Percent for Ar	ts?	Yes
	Current Funding Request:		\$1,300,000
	Total Appropriated:		\$200,000
	Total City Project Cost:		\$1,500,000
	Est. Project Balance: 10/0	1/2014	\$200,000

Current Status:

9/15/14: Future Project. Keep current project balance. Volume is continuing to maintain or increase annually. Bale storage and material staging capacity are limited at current volumes. Admin/Restrooms/Breakroom are not sufficient to accommodate number of staff and employees. No room currently to expand processing to include additional material streams. Evaluate and Design FY15; Construction would be in FY16.

Factors Effecting Timing/Completion of Project:

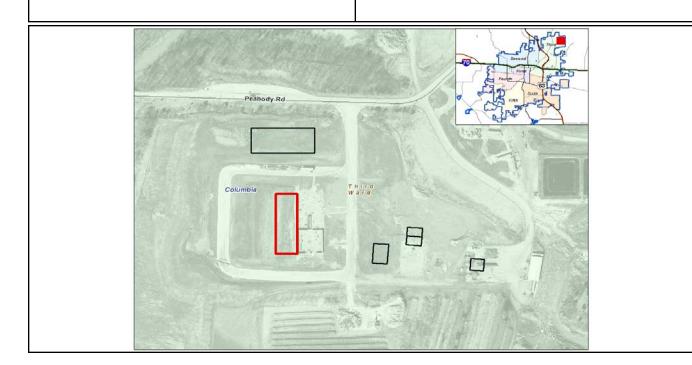
Funding and construction

Eligible Funding Sources:

Enterprise Revenue

FY	Eligible Funding Sources	Amount
2015	Ent Rev	\$200,000
2017	Future Bond	\$1,300,000
		\$1,500,000

Master Plan:



Household Hazardous Waste Building	Ward	Begin Design	Begin Construction
	3	2024	2024
Description: Move the HHW collection facility to a master planned	Eligible for Percent for Arts?		No
location near the MRF.	Current Funding Reques	\$350,000	
	Total Appropriated:		\$0
	Total City Project Cost:		\$350,000
	Est. Project Balance: 10/01/2014		\$0

Current Status:

10/8/14: Future project FY2024

Factors Effecting Timing/Completion of Project:

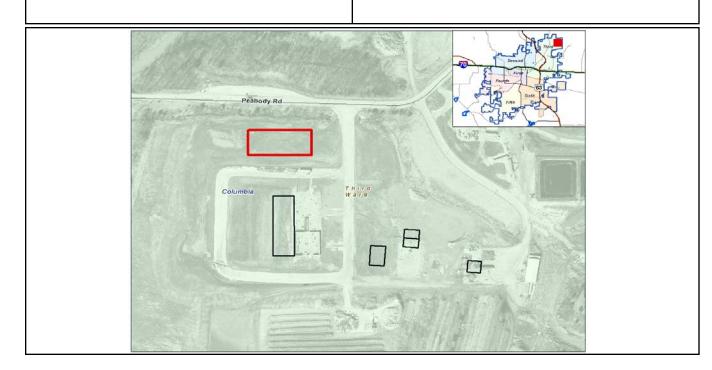
Funding and construction

Eligible Funding Sources:

Enterprise Revenue

FY Eligible Funding Sources		Amount
2024	Ent Rev	\$350,000
		\$350,000

Master Plan:



Detail Project Pages

Material	Recovery	Facility	Expansion
Phase 2			

Description:

Expand MRF for growth and potentially different processing depending on direction of automated collection, new technology, etc. Continue development of processing capabilities for facility expansion planned to initiate in 2014.

Ward	Begin Design	Begin Construction
3	2024	2024
Eligible for Percent for A	No	
Current Funding Request:		\$2,400,000
Total Appropriated:		\$0
Total City Project Cost:		\$2,400,000
Est. Project Balance: 10/01/2014		\$0

Current Status:

10/1/14: Future Project

Factors Effecting Timing/Completion of Project:

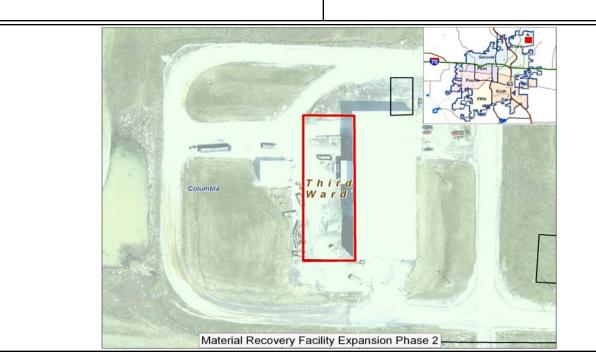
Weather and funding

Eligible Funding Sources:

Enterprise Revenue

FY	Eligible Funding Sources	Amount
2024	Ent Rev	\$2,400,000
		\$2,400,000

Master Plan:



Parking Utility Capital Projects

Planning

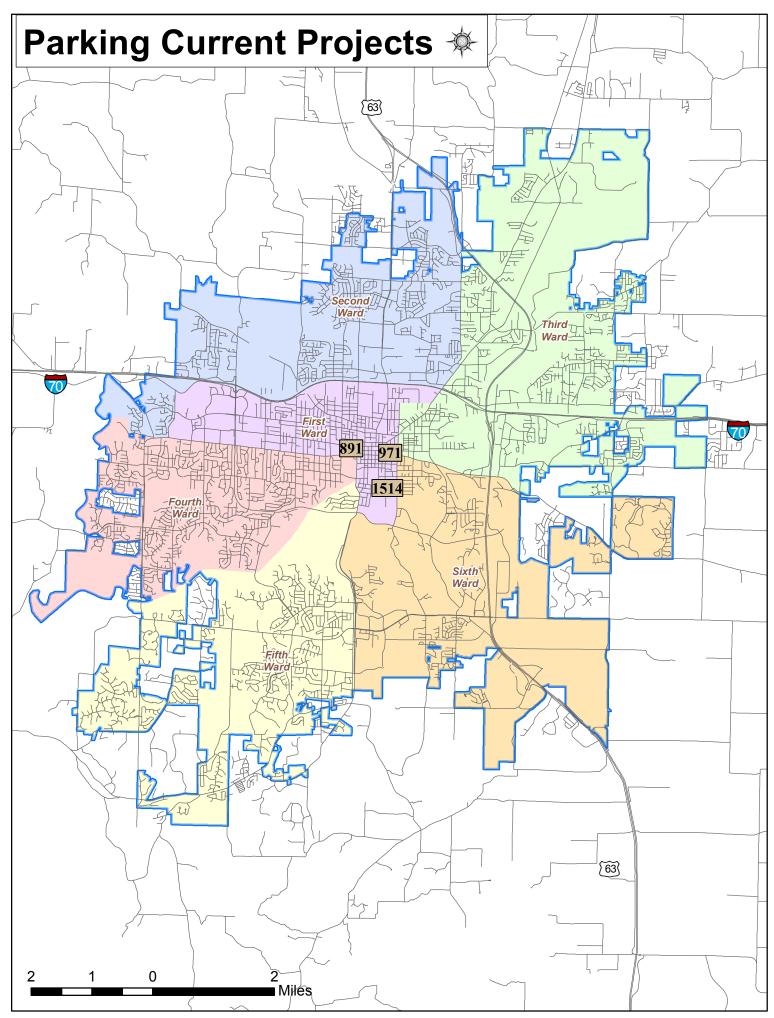
The Capital Improvements Plan (CIP) Budget is updated annually. The CIP is a multi-year plan for capital expansion and replacement/repair of aging facilities. As part of preparing the CIP, the parking inventory is evaluated for adequacy, and/or maintenance upgrade requirements. Parking utility staff develop recommendations for the CIP after consultation with City staff, other Public Works staff, and the Downtown Community Improvement District parking committee. Periodic use of professional consultation to perform a parking study is a major working tool for the Utility. These recommendations then go through a review process including the Director of Public Works, the City Manager, and finally the Columbia City Council.

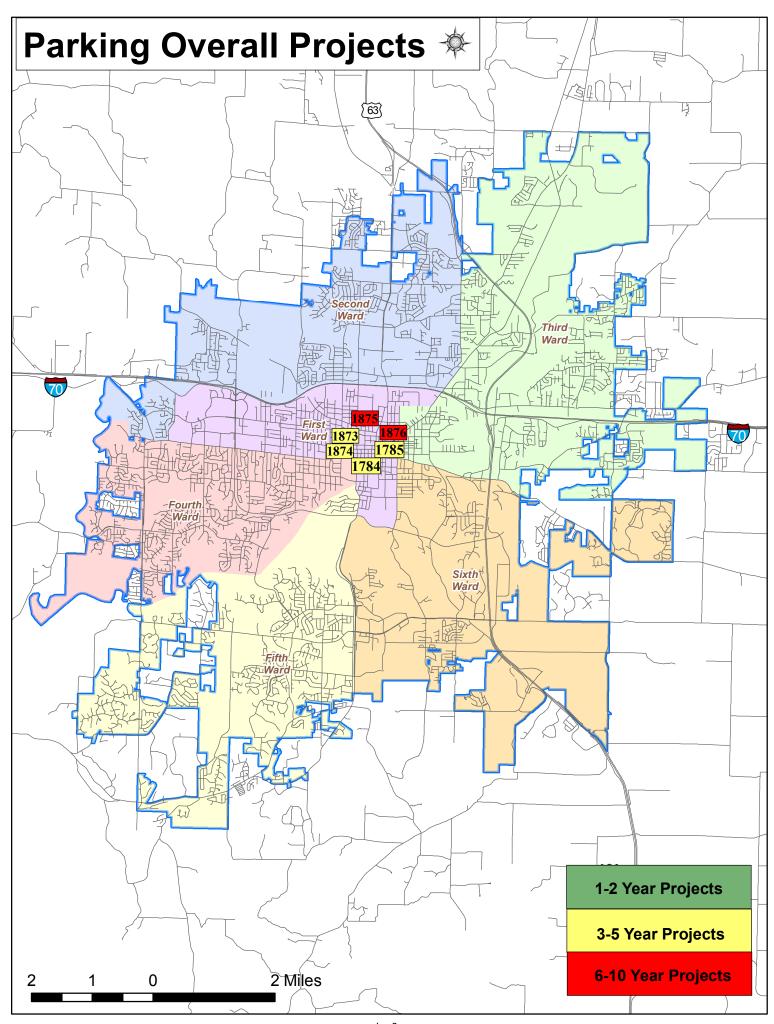
Several types of analysis are performed to prepare recommendations outlined in the annual CIP. This includes evaluation of parking availability, evaluation of parking growth patterns, and review of upgrade items to increase customer convenience. Safety issues are continually evaluated, and include pedestrian traffic, egress issues, lighting, vehicular traffic and security. Communication for customer safety remains a major issue for the Utility, including ADA compliance throughout all parking areas.

Funding

Funding for the CIP program Parking Utility is provided by enterprise revenue and special obligation bonds

A master plan should be developed for the Parking Utility to utilize the entire city and not be restricted to the downtown area. A master plan will provide direction for the future of the utility.





Parking CIP Projects

	Project Name	Status	Ward	Begin Constru tion	Total ic- Project Cost	Funding Still Needed	Unfunded/ Future Ballot Amount
	FIOJECT Name	Status	vvaru	tion	Cost	Needed	Amount
	Current						
1	5th & Walnut Parking Garage - C45050 [ID: 891]	In Service	1	2009	\$16,753,115		
2	Ramp Parking Surface Repair-C45054 [ID: 1514] Short St. Parking Garage - C45051 [ID: 971]	Proposed In Service	1	2014	\$180,000 \$12,428,688		
3		III Service	ı	2012	. , ,		
	3 Projects				\$29,361,803	\$0	\$0
	3-5 Years						
1	6th and Cherry Major Maintenance [ID: 1785]	Proposed	1	2017	\$300,000	\$300,000	
2	Automated payment for 10th & Cherry Garage [ID: 1874] Automated Payment for 6th & Cherry Garage [ID: 1873]	Proposed Proposed	1	2019 2018	\$200,000 \$200.000	\$200,000 \$200,000	
4	Automated Payment for Plaza Garage [ID: 1784]	Proposed	1	2017	\$250,000	\$250,000	
	4 Projects				\$950,000	\$950,000	\$0
	6-10 Years						
1	Automated Payment for 5th & Walnut Garage [ID: 1875]	Proposed	1	2020	\$200,000	\$200,000	
2	Automated Payment for 8th & Cherry garage [ID: 1876]	Proposed	1	2021	\$200,000	\$200,000	
3	Downtown Parking Garage [ID: 1830]	Proposed	1	2022	\$18,500,000	\$18,500,000	\$18,500,000
	3 Projects				\$18,900,000	\$18,900,000	\$18,500,000
	10 Total Projects				\$49,211,803	\$19,850,000	\$18,500,000

Detail Project Pages

4	7	0	
		×	~
		u	u

6th and Cherry Major Maintenance	Ward	Begin Design	Begin Construction	
	1	2016	2017	
Description: Implement major maintenance recommended in 2014	Eligible for Percent for Arts?		No	
structure review.	Current Funding Reques	\$300,000		
	Total Appropriated:		\$0	
	Total City Project Cost:		\$300,000	
	Est. Project Balance: 10/01/2014		\$0	

Current Status:

10/14/14: Consultant has reviewed. Report pending.

Factors Effecting Timing/Completion of Project:

Funding and Weather

Eligible Funding Sources:	FY	Eligible Funding Sources	Amount
Enterprise Revenue	2016	Ent Rev	\$30,000
•	2017	Ent Rev	\$270,000
			\$300,000
Master Plan:			



Automated	payment for	10th	&	Cherry
Garage				

Add automated access control and gate system to the 10th & Cherry Garage

Ward	Begin Design	Begin Construction
1	2018	2019
Eligible for Percent for A	No	
Current Funding Request:		\$200,000
Total Appropriated:		\$0
Total City Project Cost:		\$200,000
Est. Project Balance: 10/	/01/2014	\$0

Current Status:

Proposed

Factors Effecting Timing/Completion of Project:

Funding

Eligible Funding Sources:

Enterprise Revenue

FY	Eligible Funding Sources	Amount
2018	Ent Rev	\$20,000
2019	Ent Rev	\$180,000
		\$200,000

Master Plan:

none



Total City Project Cost:

Est. Project Balance: 10/01/2014

\$200,000

\$0

Automated Payment for 6th & Cherry Garage	Ward	Begin Design	Begin Construction
	1	2017	2018
Description: Add automated access control and gate system to	Eligible for Percent	for Arts?	No
the 6th & Cherry garage	Current Funding Red	\$200,000	
	Total Appropriated:		\$0

Current Status:

Proposed

Factors Effecting Timing/Completion of Project:

Funding

Eligible Funding Sources:

Enterprise revenue

FY	Eligible Funding Sources	Amount
2017	Ent Rev	\$20,000
2018	Ent Rev	\$180,000
		\$200,000

Master Plan: none



Automated Payment for Plaza Garage

Description:

Remove Payment Booth and replace it with automated access control and gate system. Logical expansion is to use equipment from Short Street Garage which can handle several other garages.

Ward	Begin Design	Begin Construction	
1	2016	2017	
Eligible for Percent for A	Eligible for Percent for Arts?		
Current Funding Reques	\$250,000		
Total Appropriated:	\$0		
Total City Project Cost:	\$250,000		
Est. Project Balance: 10	/01/2014	\$0	

Current Status:

10/14/14: Concept Development

Factors Effecting Timing/Completion of Project:

Funding and Weather

Eligible Funding Sources:

Enterprise Revenue

FY	Eligible Funding Sources	Amount
2016	Ent Rev	\$10,000
2017	Ent Rev	\$240,000
		\$250,000



Automated	Payment for	5th	&	Walnut
Garage				

Add automated access control and gate system to the 5th & Walnut garage

Ward	Begin Design	Begin Construction	
1	2019	2020	
Eligible for Percent for A	Eligible for Percent for Arts?		
Current Funding Reques	\$200,000		
Total Appropriated:	\$0		
Total City Project Cost:	\$200,000		
Est. Project Balance: 10	Est. Project Balance: 10/01/2014		

Current Status:

Proposed

Factors Effecting Timing/Completion of Project:

Funding

Eligible Funding Sources:

Enterprise Revenue

FY	Eligible Funding Sources	Amount
2019	Ent Rev	\$20,000
2020	Ent Rev	\$180,000
		\$200,000

Master Plan:

none



Detail Project Pages

Automated Payment for 8th & Cherry garage	Ward	Begin Design	Begin Construction
	1	2020	2021
Description: Add automated access control and gate system to	Eligible for Percent for	No	
the 8th & Cherry garage	Current Funding Requ	\$200,000	
	Total Appropriated:		\$0
	Total City Project Cost	::	\$200,000
	Est. Project Balance: 1	0/01/2014	\$0

Current Status:

Proposed

Factors Effecting Timing/Completion of Project:

Funding

Eligible Funding Sources:

Enterprise Revenue

FY	Eligible Funding Sources	Amount
2020	Ent Rev	\$20,000
2021	Ent Rev	\$180,000
		\$200,000

Master Plan:

none



Detail Project Pages

6-10 Years

1830

Downtown Parking Garage	Ward	Begin Design	Begin Construction
	1	2021	2022
Description:	Eligible for Percent for	or Arts?	No
Design and Build new parking garage in the southern portion of the downtown area	Current Funding Req		\$18,500,000
position of the definition along		acci.	
	Total Appropriated:		\$0
	Total City Project Cos		\$18,500,000
	Est. Project Balance:	10/01/2014	\$0
Current Status: 10/1/14: Proposed project			
Factors Effecting Timing/Completion of Project: Funding, weather, site location			
Eligible Funding Sources:	FY Eligible Fundi	ng Sources	Amount
Enterprise Revenue	2021 Unfunded		\$1,850,000
	2022 Unfunded		\$16,650,000 \$18,500,000
Master Plan:			, -,,

This Page Intentionally Left Blank

Transit Capital Projects

Planning

The Capital Improvements Plan (CIP) Budget is updated annually. The CIP is a multi-year plan for capital expansion and the replacement of aging facilities or equipment. As part of preparing the CIP, the transit system is evaluated for adequacy and replacement requirements. The Transportation Division transit staff develop recommendations for the CIP. These recommendations then go through a review process, including the Multi-Modal Manager, Director of Public Works, the City Manager, and finally the Columbia City Council.

Various evaluation tools are utilized to prepare recommendations outlined in the annual CIP. These include routine inspections performed by transit staff and fleet operations to evaluate existing infrastructure conditions, and evaluation of existing and projected operating practices.

In addition, an active preventive maintenance program is in place to identify problem areas that may require inclusion in the CIP. This program includes:

- 1) Monthly walk-through inspections of transit facilities.
- 2) Periodic maintenance and services of transit fleet performed by fleet operations.
- 3) Weekly fleet safety and serviceability inspection, performed by the Safety/Training Dispatcher.
- 4) Daily pre-trip inspections performed by drivers.

Funding

Funding for the transportation CIP program is provided by a combination of transportation sales tax, enterprise revenue, and federal operating assistance from the Federal Transit Administration. Grants are funded 80% from FTA and local shares are 20%.

During FY 2012-13, the Transit Division was one of many transit agencies throughout the country to receive federal funding under the State of Good Repair II program. This program provides funding for public transportation capital projects. The City of Columbia Transportation Division received \$2,047,644 from the Federal Transportation Administration (FTA) to purchase automatic vehicle locators, auto-enunciators, passenger counters and farebox upgrades for buses in the existing fleet. In addition, two replacement heavy-duty buses and six paratransit vans will also be purchased.

Beginning January 2014, all Transit vehicle purchases will be Compressed Natural Gas compatible.

	Transit CIP Projects						
	Project Name	Status	Ward	Begin Construc tion	Total - Appro- priated	Funding Still Needed	Unfunded/ Future Ballo Amount
	Annual						
1 2	Annual Bus replacement-C47053 [ID: 1560] Annual Transit Project C47050 [ID: 1549]	On-going On-going	1 1	2026	\$0 \$1,265,358	\$25,223,031	
	2 Projects				\$1,265,358	\$25,223,031	\$0
	Project Name	Status	Ward	Begin Construc tion	Total - Project Cost	Funding Still Needed	Unfunded/ Future Ballo Amount
	Current						
1 2 3 4 5 6	Automated Veh Locator (AVL) system-GPS C47036 [ID: 953] Benches and Shelters Grant MO-04-0133 - C47029 [ID: 906] CoMO Connect Bus Shelters - C47056 [ID: 1798] GFI Farebox Upg. Repl. Elctrnc Motherboards C47018 [ID: 907] Rpl. (2) Heavy Duty Buses - C47049 [ID: 1565] Rpl. (6) Paratransit Vans C47038 [ID: 911]	Construction Proposed Proposed Construction Final Design Final Design	Citywide Citywide Various Citywide Citywide Citywide	2014 2014 2014 2014 2012 2014	\$867,967 \$76,168 \$250,000 \$241,567 \$972,209 \$442,151	\$250,000	
	6 Projects				\$2,850,062	\$250,000	\$0
	1-2 Years						
1 2	Benches and Shelters Grant MO-0124 - C47048 [ID: 1810] Paratransit Vehicle Replmnt, Bus Shelters-C47055 [ID: 1797]	Preliminary Design Proposed	Citywide 1	2015 2015	\$27,622 \$250,000	\$200,000	
	2 Projects				\$277,622	\$200,000	\$0

Proposed

Citywide

2020

\$100,000

\$100,000

\$4,493,042 \$25,773,031

\$100,000

\$100,000

\$0

\$0

6-10 Years

11 Total Projects

1 Projects

1 Bus Priority-Traffic Signal System C47046 [ID: 1354]

Benches	and	Shelters	Grant	MO-0124	_
C47048					

Purchase and install shelters, benches, concrete pads. Grant #0124

Ward	Begin Design	Begin Construction	
Citywide	2014	2015	
Eligible for Percent for A	No		
Current Funding Reques	Current Funding Request:		
Total Appropriated:		\$27,622	
Total City Project Cost:	\$27,622		
Est. Project Balance: 10	\$20,970		

Current Status:

10/14/14: Technical designs have just been received and a RFP will be conducted October 2014.

Factors Effecting Timing/Completion of Project:

Weather and design from MU Sustainable Technologies class

Eligible Funding Sources:

FTA Grant, TST

FY	Eligible Funding Sources	Amount
2015 Transp S Tax		\$4,194
		\$4.104



Paratransit Vehicle	Replmnt,	Bus	Shelters-
C47055			

Annual State of Good repair funds are made available for capital purchased through FTA Section 5339 of Map-21. The federal grant will fund 80% of the project with a required 20% local match. Project will consist of purchase of two CNG Paratransit vehicles and design, build and placement of 2-5 shelters on bus routes for the new CoMO Connect Project.

Ward	Begin Design	Begin Construction
1	2015	2015
Eligible for Percent for Ar	No	
Current Funding Request:		\$200,000
Total Appropriated:		\$50,000
Total City Project Cost:	\$250,000	
Est. Project Balance: 10/0	\$50,000	

Current Status:

10/14/14: Pending Grant award

Factors Effecting Timing/Completion of Project:

ROW, design, material availability, grant award

Eligible Funding Sources:

State of good repair grant, Transportation Sales tax

FY	Eligible Funding Sources	Amount
2015	MoDot	\$200,000
2015	Transp S Tax	\$50,000
		\$250,000



Detail Project Pages

Bus Priority-Traffic Signal System C47046	Begin Ward Design				Begin Construction
	Citywide	2012	2020		
Description: Traffic Signal System to Test Three Critical	Eligible for Percent for Arts?		No		
Intersections.	Current Funding Request	\$100,000			
	Total Appropriated:		\$0		
	Total City Project Cost:		\$100,000		
	Est. Project Balance: 10/01/2014		\$0		

Current Status:

10/1/14: proposed project. Awaiting Federal funding.

Factors Effecting Timing/Completion of Project:

Federal funding

Eligible Funding Sources:

FTA and Transportation Sales Tax

FY	Eligible Funding Sources	Amount
2020	FTA Grant	\$80,000
2020	Transp S Tax	\$20,000
		\$100,000



This Page Intentionally Left Blank

Airport Capital Projects

Planning

The Capital Improvements Plan (CIP) Budget is updated annually. The CIP is a multi-year plan for capital expansion and the replacement of aging facilities. As part of preparing the CIP, airport runways, taxiways, aprons and all associated airfield infrastructure are evaluated for adequacy and replacement requirements. The airport staff and contract consulting engineers develop recommendations for the CIP based on existing infrastructure conditions and FAA or TSA requirements. These recommendations then go through a review process that includes the Director of Public Works, the City Manager, the Airport Advisory Board (a citizen advisory board), and finally the Columbia City Council.

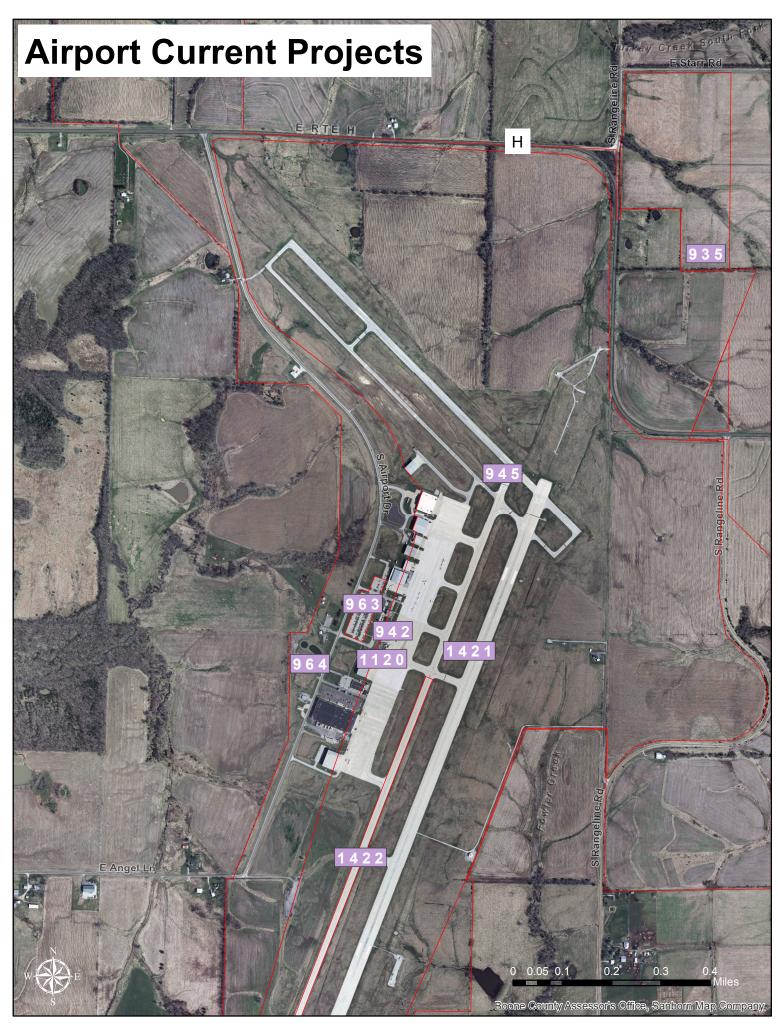
Various evaluation tools are utilized to prepare recommendations outlined in the annual CIP. These include routine inspections to evaluate the condition of existing infrastructure, review of maintenance records, evaluation and projection of future traffic quantities and types through master plan updates, and the evaluation of existing and projected operating practices.

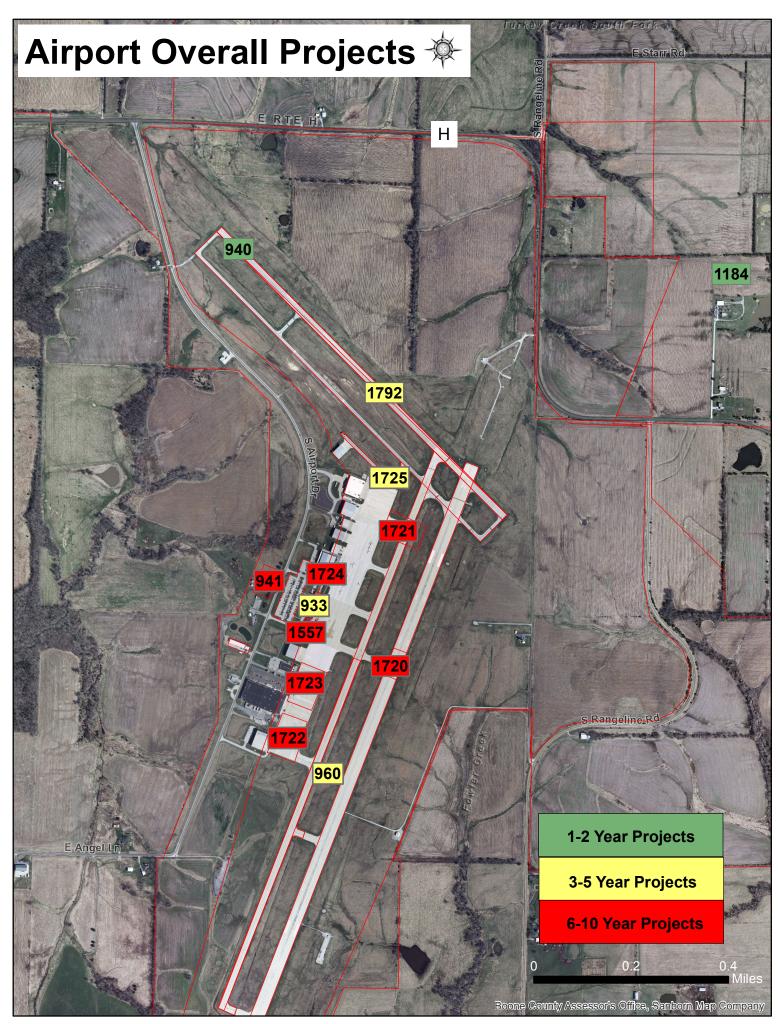
In addition, we have active safety, security and preventive maintenance programs in place to identify problem areas that may require inclusion in the CIP. These programs include:

- 1.) Five daily inspections of all airfield areas by Airport Safety Officers.
- 2.) FAA issued CertAlerts and Advisory Circulars
- 3.) Wildlife Hazard Management.
- 4.) TSA issued Airport Security Plan amendments
- 5.) Monthly and annual inspections by Airport Maintenance personnel in compliance with the FAA-approved pavement maintenance plan.
- 6.) Periodic crack filling and sealing of all airfield paved areas in accordance with the pavement maintenance plan.
- 7.) Annual certification inspection by FAA officials.

Funding

Funding for the airport CIP program is a combination of Federal Airport Improvement Program (AIP) grants and City of Columbia matching funds from various sources, including transportation sales tax revenues. Currently Columbia receives AIP entitlement authorization for \$1,000,000 annually, which can accrue for up to four years. This Federal funding covers 90% of qualifying project costs. For major runway projects, AIP discretionary funding may be available (also at 90%) for amounts greater than entitlement fund balances.





	Air	port CIP Proje	cts				
	Project Name	Status	Ward	Begin Construc- tion	Total Appro- priated	Funding Still Needed	Unfunded/ Future Ballot Amount
	Annual						
1	Annual General Improvements - C44008 [ID: 944]	On-going	Airport		\$212,695		
	1 Projects				\$212,695	\$0	\$0
	Project Name	Status	Ward	Begin Construc- tion	Total Project Cost	Funding Still Needed	Unfunded/ Future Ballot Amount
	Current						
1 2 3 4 5 6 7 8	Airport Landside Pavemnt Imprvmnts C44093 [ID: 963] Airport Maintenance Shop Expansion C44109 [ID: 964] Env Assessment - 95% FAA - C44070 [ID: 945] Land Acquisition-Phase I - 90% elig(FAA) C44105 [ID: 935] Passenger Terminal Upgrade C44066 [ID: 942] Replace Primary Airline Counter C44087 [ID: 1120] Taxi-way Alpha Reconstruction C44101 [ID: 1422] Wildlife Fence C44100 [ID: 1421]	Final Design Final Design In Service Proposed Construction In Service In Service	Airport Airport Airport Airport Airport Airport Airport Airport Airport		\$78,500 \$134,225 \$399,245 \$639,000 \$366,855 \$38,000 68,047,450 61,720,809		
	8 Projects			\$1	1,424,084	\$0	\$0
	1-2 Years						
1 2 3	Realign Route H/Rangeline for RW Expansion C44090 [ID: 1184] Terminal Master Plan C44112 [ID: 1749] Upgrd Crosswind Runway 13-31 Eastside intersection [ID: 940]	Preliminary Design Proposed Proposed	Airport Airport Airport	2015	\$5,035,516 \$600,000 \$4,374,907	\$4,665,007 \$535,000 \$3,535,852	
	3 Projects			\$1	0,010,423	\$8,735,859	\$0
	3-5 Years						
1 2 3 4 5	1,500 ARFF Truck [ID: 1719] ARFF Relocation/Expansion - 90% eligible (FAA) [ID: 933] Runway 2-20 Intrsctns Reconst 90%FAA C44107 [ID: 960] T/W B2 & C Design and Construction [ID: 1725] Upgrade Crosswind Runway 13-31, phases 2-4 [ID: 1792] 5 Projects	Proposed Proposed Proposed Proposed Proposed	Airport Airport Airport Airport Airport	2018 2017 \$1	\$682,500 \$960,903 \$6,402,807 \$966,638 8,157,844 27,170,692	\$682,500 \$960,903 \$6,402,807 \$966,638 \$18,157,844 \$27,170,692	\$0
	6-10 Years						
1 2 3 4	Apron Rehab: Area 2, South Apron & North area 1 [ID: 1723]	Proposed Proposed Proposed Preliminary Design	Airport Airport Airport	2023 \$ 2021 \$	51,189,699 53,061,206 52,781,023 21,000,000	\$1,189,699 \$3,061,206 \$2,781,023 \$20,055,801	

Proposed

Proposed

Proposed

Proposed

Airport

Airport

Airport

Airport

2021

2020

2020

2020

\$207,933

\$941,453

\$82,380,363 \$68,524,821

\$3,312,809

\$1,068,346

\$33,562,469

\$207,933

\$941,453

\$0

\$0

\$3,312,809

\$1,068,346

\$32,618,270

Parking Expansion [ID: 941]

25 Total Projects

8 Projects

T/W A5: New Connector [ID: 1721]

Runway 2-20 Isolated Pavement Remediations [ID: 1720] SRE Equiq:Runway Tow Broom & Tow De-icer C44099 [ID: 1256]

5

6

Realign	Route	H/Rar	geline	for	RW
Expansi	on C44	4090			

Design and construction of the Route H/Rangeline realignment necessary for runway extension project

Ward	Begin Design	Begin Construction
Airport	2015	2016
Eligible for Percent for A	No	
Current Funding Reques	\$4,665,007	
Total Appropriated:	\$370,509	
Total City Project Cost:	\$5,035,516	
Est. Project Balance: 10/01/2014		\$300,988

Current Status:

10/02/14: Land acquisition complete. Grant issued for design of Rangeline Road. Awaiting receipt of grant funds and appropriation of local match in 2016.

Factors Effecting Timing/Completion of Project:

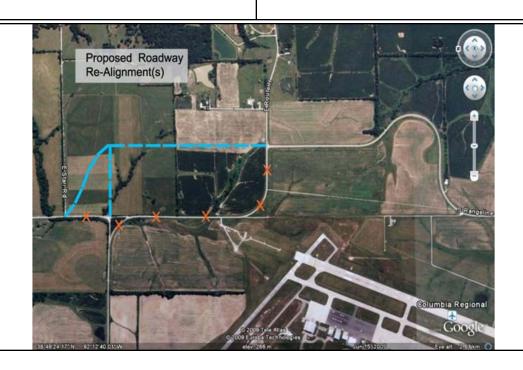
Funding and weather

Eligible Funding Sources:

FAA Grant and Transportation Sales tax

Maste	r Plan	1:

FY	Eligible Funding Sources	Amount
2015	FAA Grant	\$361,070
2016	FAA Grant	\$3,971,774
2016	Transp S Tax	\$332,163
		\$4,665,007



Terminal Master Plan C44112	Ward	Begin Design	Begin Construction
	Airport	2014	2015
Description: Master plan for Airport terminal construction	Eligible for Percent for A	rts?	No
viaster plan for Amport terminal construction	Current Funding Reques	t:	\$535,000
	Total Appropriated:		\$65,000
	Total City Project Cost:		\$600,000
	Est. Project Balance: 10/	01/2014	\$65,000
Current Status: 9/29/14: Independent Cost Analysis complete. Submi	tted to MoDOT Aviation. Awa	iting FAA fu	ınding.
Factors Effecting Timing/Completion of Project: Funding			
Eligible Funding Sources: FAA Grant and TST	FY Eligible Funding	Sources	Amount
Master Plan:			

Upgrd Crosswind	Runway	13-31	Eastside
intersection			

Reconstruct intersection, east side of crosswind runway 13-31. 90% FAA funded. Phase one of four phased project.

Ward	Begin Design	Begin Construction
Airport	2014	2015
Eligible for Percent for A	No	
Current Funding Request:		\$3,535,852
Total Appropriated:		\$839,055
Total City Project Cost:	\$4,374,907	
Est. Project Balance: 10/01/2014		\$404,824

Current Status:

10/02/14: FAA Grant received July 2014. Phase 1 design of runway intersections of 2-20 and 13-31 underway. Expect reconstruction of runway intersection in June 2015. Awaiting FAA funding.

Factors Effecting Timing/Completion of Project:

Funding availability, land acquisition, complexity of work as determined by the consulting engineers. Construction will be phased over multiple years.

Eligible Funding Sources:

FAA AIP Grant, Transportation Sales Tax

 FY
 Eligible Funding Sources
 Amount

 2015
 FAA Grant
 \$3,060,000

 2015
 Transp S Tax
 \$4,126

 \$3,064,126
 \$3,064,126

Master Plan: Airport Master Plan



1,500 ARFF Truck	Ward	Begin Design	Begin Construction
	Airport	2019	2019
Description: Purchase a 1,500 ARFF vehicle. The age of the existing equipment does not meet needed requirements.	Eligible for Percent for Ar Current Funding Request Total Appropriated:		No \$682,500 \$0
	Total City Project Cost:		\$682,500
	Est. Project Balance: 10/0	1/2014	\$0

Current Status:

10/1/14: Future Project

Factors Effecting Timing/Completion of Project:

Funding

Eligible Funding Sources:	FY	Eligible Funding Sources	Amount
FAA Grant, TST	2019	FAA Grant	\$614,250
,	2019	Transp S Tax	\$68,250
			\$682,500
Master Plan:			



ARFF	Relocation/Expansion	90%	eligible
(FAA)			

The ARFF relocation will be necessary when the airfield and terminal renovation/upgrade project takes place. The placement of the ARFF station is critical in maintaining FAA Part 139 Certification.

Ward	Begin Design	Begin Construction
Airport	2018	2018
Eligible for Percent for A	No	
Current Funding Request:		\$960,903
Total Appropriated:	\$0	
Total City Project Cost:	\$960,903	
Est. Project Balance: 10/	\$0	

Current Status:

10/1/14: Future project


Factors Effecting Timing/Completion of Project:

Timing of Terminal Renovation/Construction and federal AIP grant award and local funding

Eligible Funding Sources:

FAA AIP Grant, Transportation Sales Tax

FY	Eligible Funding Sources	Amount
2018	FAA Grant	\$864,813
2018	Transp S Tax	\$96,090
		\$960.903



Runway 2-20 Intrsctns Reconst 90%FAA C44107	Ward	Begin Design	Begin Construction
	Airport	2018	2019
Description: Runway 2-20 Intersections Reconstruction	Eligible for Percent for A	rts?	No
,	Current Funding Reques	t:	\$6,402,807
	Total Appropriated:		\$0
	Total City Project Cost:		\$6,402,807
	Est. Project Balance: 10/	01/2014	\$0

Current Status:

10/1/14:Project has been pushed to FY18 & FY19

Factors Effecting Timing/Completion of Project:

Federal grant award, appropriation of local match, land acquisition, completion of Runway 13-31 reconstruction/extension

Eligible Funding Sources:	FY	Eligible Funding Sources	Amount
FAA AIP grant, Transportation Sales Tax	2018	FAA Grant	\$367,821
•	2019	FAA Grant	\$5,394,706
	2018	Transp S Tax	\$40,869
Master Plan:	2019	Transp S Tax	\$599,411
Airport Master Plan			\$6,402,807



T/W B2 & C Design and Construction

Description:

Reconstruct Taxiway C with the critical aircraft pavement section. Taxiway B2 will be constructed with a pavement system needed to accommodate 30,000 SWG aircraft.

Ward	Begin Design	Begin Construction
Airport	2018	2018
Eligible for Percent for A	rts?	No
Current Funding Request:		\$966,638
Total Appropriated:		\$0
Total City Project Cost:		\$966,638
Est. Project Balance: 10/	01/2014	\$0

Current Status:

10/1/14: Future Project

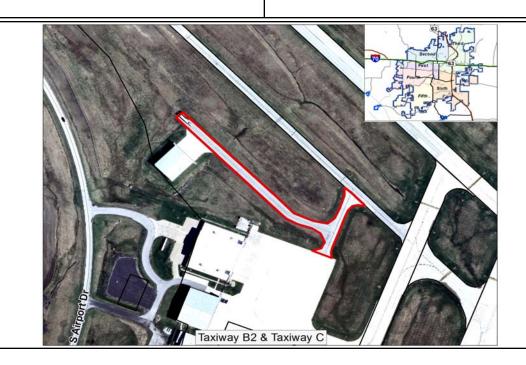
Factors Effecting Timing/Completion of Project:

Weather and Funding

Eligible Funding Sources:

FAA Grant & TST

FY	Eligible Funding Sources	Amount
2018	FAA Grant	\$869,974
2018	Transp S Tax	\$96,664
		\$966 638



Upgrade Crosswind	Runway	13-31,	phases
2-4			

Description:

Phase two: Reconstruct West side of runway 13-31, 4,000 feet.

Phase three: New extension of Runway 13-31, 1,500

feet.

Phase four: Taxiway B

90% FAA

Ward	Begin Design	Begin Construction
Airport	2016	2017
Eligible for Percent for A	No	
Current Funding Request:		\$18,157,844
Total Appropriated:		\$0
Total City Project Cost:	\$18,157,844	
Est. Project Balance: 10/01/2014		\$0

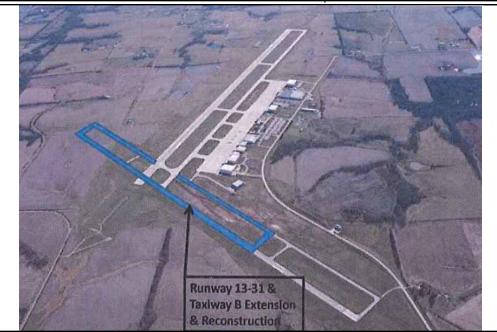
Current Status:

10/1/14: Future Project

Factors Effecting Timing/Completion of Project:

Weather, Funding

Eligible Funding Sources:	FY	Eligible Funding Sources	Amount
FAA Grant and Transportation Sales tax	2016	FAA Grant	\$952,060
·	2017	FAA Grant	\$8,190,000
	2018	FAA Grant	\$3,600,000
Master Plan:	2019	FAA Grant	\$3,600,000
Airport Master plan	2016	Transp S Tax	\$105,784
All port Waster plan	2017	Transp S Tax	\$910,000
	2018	Transp S Tax	\$400,000
	2019	Transp S Tax	\$400.000



\$18,157,844

Apron	Rehab:	Area	2,	South	Apron	&	North
area 1							

Description:

Remove the existing pavement and install a new section consistent with the Taxiway A project currently under construction

Ward	Begin Design	Begin Construction
Airport	2022	2022
Eligible for Percent for A	Arts?	No
Current Funding Request:		\$1,189,699
Total Appropriated:		\$0
Total City Project Cost:		\$1,189,699
Est. Project Balance: 10/01/2014		\$0

Current Status:

10/1/14: Future Project

Factors Effecting Timing/Completion of Project:

Weather and Funding

Eligible Funding Sources:

FAA Grant & TST

 FY
 Eligible Funding Sources
 Amount

 2022
 FAA Grant
 \$1,070,629

 2022
 Transp S Tax
 \$119,070

 \$1,189,699

Master Plan:

2009 Airport Master Plan



6-10 Years

Apron	Rehab:	Area	3,	Between	TW	A2	&
A3							

Description:

Remove the existing pavement and install a new section consistent with the Taxiway A project currently under construction.

Ward	Begin Design	Begin Construction
Airport	2023	2023
Eligible for Percent for A	arts?	No
Current Funding Request:		\$3,061,206
Total Appropriated:		\$0
Total City Project Cost:		\$3,061,206
Est. Project Balance: 10/	01/2014	\$0

Current Status:

10/1/14: Future Project

Factors Effecting Timing/Completion of Project:

Weather and Funding

Eligible Funding Sources:

FAA Grant & TST

 FY
 Eligible Funding Sources
 Amount

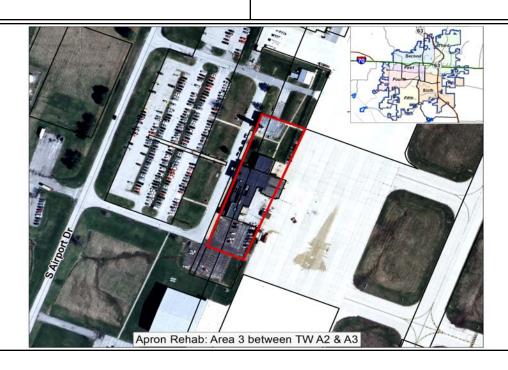
 2023
 FAA Grant
 \$2,755,085

 2023
 Transp S Tax
 \$306,121

 \$3,061,206
 \$3,061,206

Master Plan:

2009 Airport Master Plan



Apron Rehabilitation: Area 1, South Apron	Ward	Begin Design	Begin Construction
	Airport	2021	2021
Description: Remove the existing pavement and install a new section consistent with the Taxiway A project currently under construction.	ent and install a new axiway A project Eligible for Percent for Arts? Current Funding Request:		No \$2,781,023 \$0
	Total City Project Cost:		\$2,781,023
	Est. Project Balance: 10	0/01/2014	\$0

Current Status:

10/1/14: Future Project

Factors Effecting Timing/Completion of Project:

Weather and Funding

Eligible Funding Sources:

FAA Grant & TST

FY	Eligible Funding Sources	Amount
2021	FAA Grant	\$2,502,921
2021	Transp S Tax	\$278,102
		\$2 781 023

Master Plan:

2009 Airport Master Plan



New Airport Terminal C44111	Ward	Begin Design	Begin Construction	
	Airport	2020	2021	
Description: New Airport Terminal	Eligible for Percent for A	rts?	Yes	
·	Current Funding Request:		\$20,055,801	
	Total Appropriated:		\$944,199	
	Total City Project Cost:		\$21,000,000	
	Est. Project Balance: 10/	01/2014	\$944,199	

Current Status:

10/1/14: Future Project

Factors Effecting Timing/Completion of Project:

Funding and Weather

Eligible Funding Sources:	FY	Eligible Funding Sources	Amount
FAA Grant, TST	2020	FAA Grant	\$1,000,000
, ,	2021	FAA Grant	\$500,000
	2022	FAA Grant	\$500,000
Master Plan:	2020	Transp S Tax	\$55,801
master rian.	2021	Transp S Tax	\$9,000,000
	2022	Transp S Tax	\$9,000,000
			\$20,055,801



6-10 Years

941

Parking Expansion	Ward	Begin Design	Begin Construction
	Airport	2021	2021
Description: Expand terminal parking lot	Eligible for Percent for Arts? Current Funding Request: Total Appropriated:		No \$207,933 \$0
	Total City Project Cost: Est. Project Balance: 10/0	1/2014	\$207,933 \$0

Current Status:

10/1/14: Future project

Factors Effecting Timing/Completion of Project:

Funding and weather

Eligible	Funding	Sources:
----------	----------------	----------

Transportation Sales Tax

FY	Eligible Funding Sources	Amount
2021	Transp S Tax	\$207,933
		\$207.023



6-10 Years

Runway 2-20 Isolated Pavement Remediations	Ward	Begin Design	Begin Construction
Tromo didirente	Airport	2020	2020
Description: Repair runway 2-20 in three separate sections.	Eligible for Percent for Arts? Current Funding Request:		No \$3,312,809
	Total Appropriated:		\$0
	Total City Project Cost:		\$3,312,809
	Est. Project Balance: 10/0	1/2014	\$0

Current Status:

10/1/14: Future Project

Factors Effecting Timing/Completion of Project:

Funding

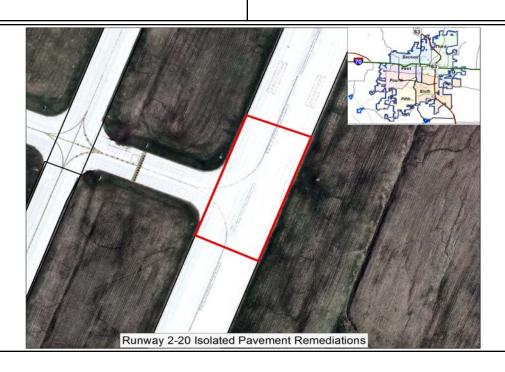
Eligible Funding Sources:

FAA Grant & TST

Eligible Funding Sources 2020 FAA Grant 2020 Transp S Tax

FΥ

Amount \$2,981,528 \$331,281 \$3,312,809



SRE Equiq:Runway	Tow	Broom	&	Tow I	De-
icer C44099					

Description:

Additional snow removal equipment for airfield

Ward	Begin Design	Begin Construction
Airport	2020	2020
Eligible for Percent for A	No	
Current Funding Request:		\$941,453
Total Appropriated:		\$0
Total City Project Cost:		\$941,453
Est. Project Balance: 10	/01/2014	\$0

Current Status:

10/1/14: Future Project

Factors Effecting Timing/Completion of Project:

Grant will be needed before acquisition approved

Eligible Funding Sources:

FAA Grant (90%), Transportation Sales Tax Funds (10%)

FY	Eligible Funding Sources	Amount	
2020	FAA Grant	\$847,307	
2020	Transp S Tax	\$94,146	
		\$941,453	



T/W A5: New Connector	Ward	Begin Design	Begin Construction
	Airport	2020	2020
Description: Build a new taxiway between Runway 2-20 and Taxiway A. The taxiway will be used to allow aircraft to depart the runway in lieu of taxiing to the end of the	Eligible for Percent for A Current Funding Reques		No \$1,068,346
runway 2-20 extension.	Total Appropriated:		\$0
	Total City Project Cost:		\$1,068,346
	Est. Project Balance: 10/	01/2014	\$0

Current Status:

10/1/14: Future Project

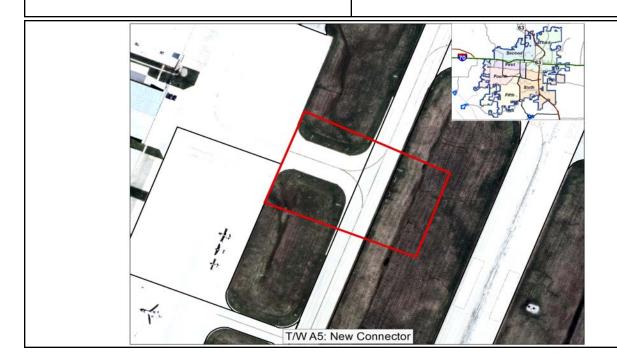
Factors Effecting Timing/Completion of Project:

Funding and weather

FAA Grant & TST

FY	Eligible Funding Sources	Amount
2020	FAA Grant	\$961,512
2020	Transp S Tax	\$106,834
		\$1,068,346

Master Plan: 2009 Master Plan



	Airport 10+ Year Projects		
	Project Name	Ward	
1	Columbia Regional Airport Pump Station [ID: 1558]	Airport	

¹ Projects

This Page Intentionally Left Blank