Parks & Recreation Commission Meeting January 15, 2009





Agenda – January 15, 2009

Approval of Agenda Action 1. 2. Approval of Minutes from November Action 3. Approval of November and December Action Monthly Report MPRA Conference: March 10-13, 2009 4. 5. Regional Park Planning 6. Skate Park Lighting 7. Council Items 8. Capital Project Update **Commission Comments** Q 10. Staff Comments **11. Public Comments**

4. 2009 MPRA Conference

- March 10-13, 2009
- Kansas City



Southeast Regional Park Master Plan Process Commission Update

Phase I: Information Gathering

- Multiple Public and Focus Group Meetings
 - November 8, 2007 Public Meeting, ARC
 - November 12, 2007 Public Meeting, Rock Bridge High School
 - December 11, 2007 Focus Group Meetings, ARC
 - 5:45-6:15pm Open Meeting
 - 6:15-7:00pm Friends of Rock Bridge State Park
 - 7:00-7:30pm Environmental Interest Groups
 - January 14, 2008 Focus Group Meetings, ARC
 - 6:00-7:00pm Open Meeting
 - 7:00-7:30pm Columbia Youth Football League
 - 7:30-8:00pm Open Meeting
 - Web Survey: Nov 2007-Jan 2008
 - Site Analysis
 - P&R staff conducts multiple site visits
 - DNR conducts Natural Resources Inventory



Top 10 Requests

- 1. Trails
- 2. Athletic Fields
- 3. Aquatic Facilities
- 4. Playgrounds
- 5. Picnic Shelters
- 6. Lake Activities
- 7. Ice Rink
- 8. Education Center
- 9. Natural-Karst Topoprotect stream buffer
- 10. Campground

Summary of All Surveys						
	Web Survey	11/8/07 Public Meeting	11/12/07 Public Meeting	Staff Input	Total	
Trails	97	14	23	30	164	
Athletic Fields	99	9	7	13	128	
Aquatic Facility	66	2		32	100	
Playground(s)	49	5	1	5	60	
Picnic Shelters	47	3	3	5	58	
Lake Activities	16	4	12	25	57	
Ice Rink	13		5	20	38	
Education Center/Facility	8	5	13	10	36	
Natural-Karst Topo (Protect/Stream Buffers)	4	10	12	10	36	
Campground	16	2	2	15	35	
Indoor Recreation Facility	6	1		20	27	
Horseback Facilities/Equipment	2	3	14	6	25	
Basketball Courts	7			17	24	
Satellite Maintenance Center				23	23	
Archery Range	3		1	18	22	
Dog Park	15		4	3	22	
Climbing Facility	11			9	20	
Enclosed Shelter/Retreat Center	8	1	4	5	18	
Golf	4		1	13	18	
Open Space	14			4	18	
Nature Preserve	1	1	13	2	17	
Tennis Courts	12			1	13	
Bocce Ball Courts	2			10	12	
Amphitheatre	9			1	10	
Disk Golf	8		3		9	
Natural Prarie/Restoration	2		3	4	9	
Sledding Hill(s)	2		5	2	9	
Racquetbal/Handball Courts	2			6	8	
Community Garden or Orchard	2		4	1	7	
Skate Park	6				6	
BMX Park	1			4	5	
Petting Zoo and/or Outdoor Exploration Center	3			2	5	
Washer Courts	4			1	7 6 5 5 5	
Edible Landscaping			1	3	4	
Horseshoe Pits	4				4	
Nature Observation Tower(s)/Treehouse(s)	3			1	4	
Campfire Arena	3				3	
Native Grasses and Wildflowers	3	1			3	
Restrooms	3				3	

Crane Property Biological Inventory Route

MO DNR Natural Resources Inventory

Cliff/Talus Communities Shelter Cave (Vultures)

Bottomland Forest

Limestone Glade

Dry Limestone/Colomite Woodland Limestone Cliff Talus

Great Blue Heron Rookery

Crane Property Biological Survey Route

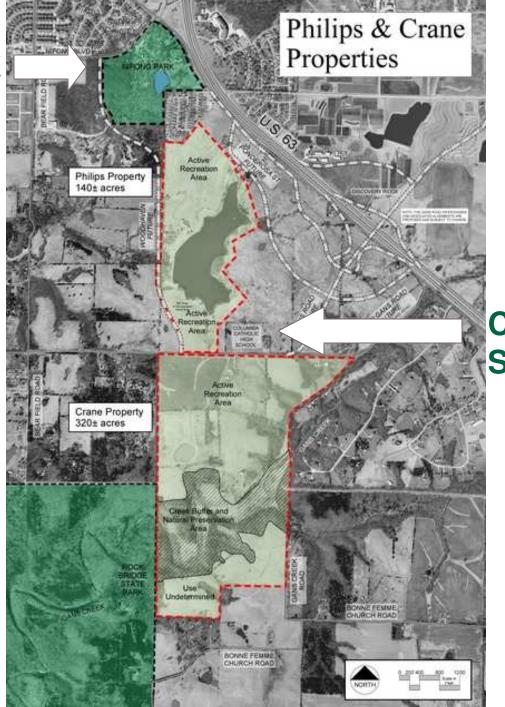
Rock Bridge Border

Natural Feature

Overview: Park Planning Process

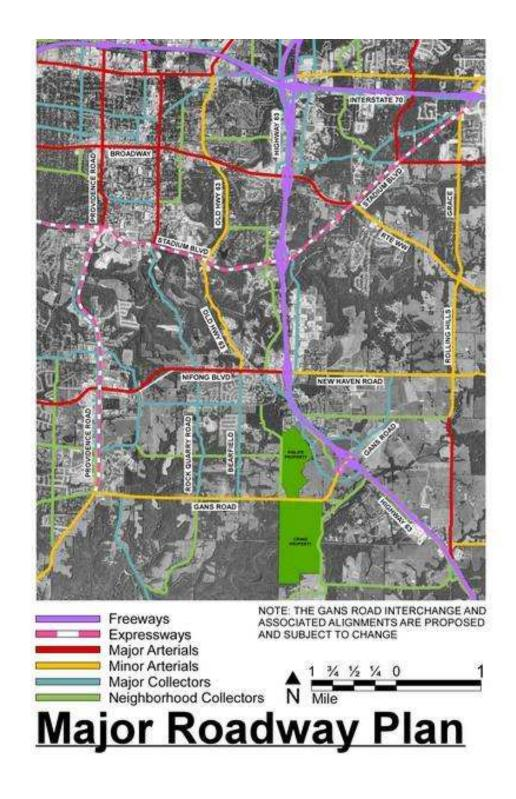
<u>Phase I</u> Information Collection	<u>Phase II</u> Concept Development	<u>Phase III</u> Draft Plan(s) Finalized	<u>Phase IV</u> Master Plan Approval
 Needs Site Analysis Public Input Focus Groups MDC Grant 	 Develop 2-4 Concept Plans Solicit Public Comment Develop Draft Plan(s) 	 Develop Draft Plan(s) Develop cost estimates Solicit Public Comment Finalize Draft Master Plan 	 Solicit Public Comment P&R Commission Review & Approval City Council Review & Approval

Nifong Park



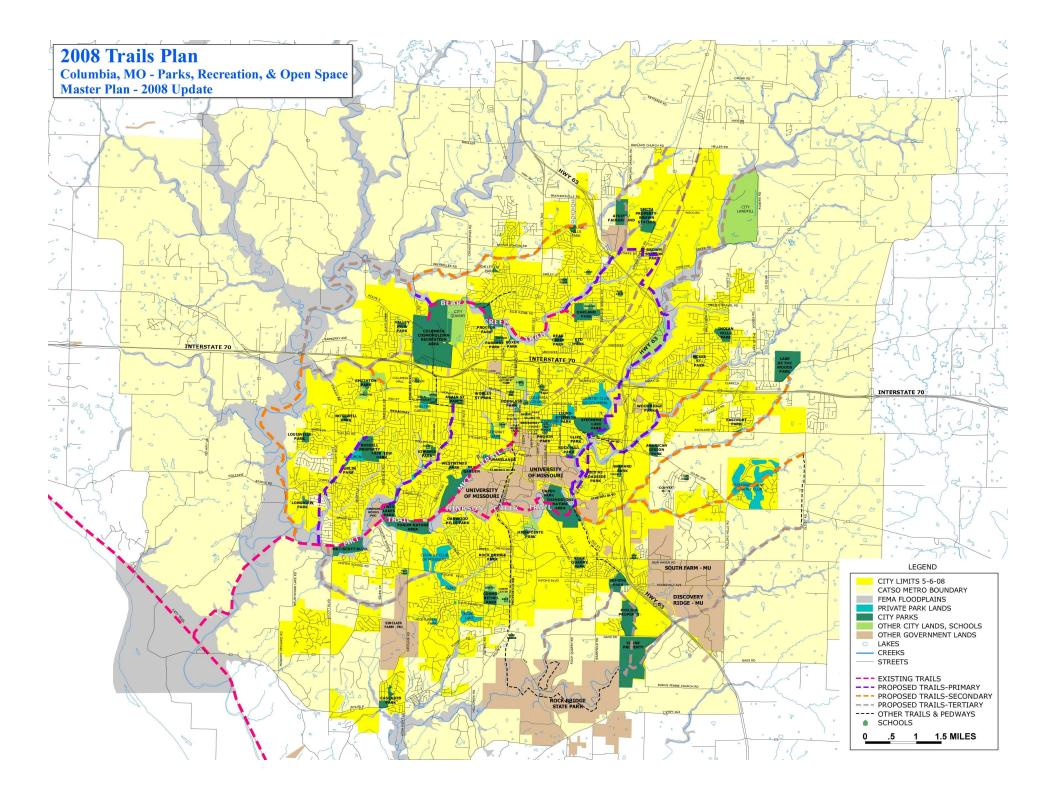
Catholic High School Site

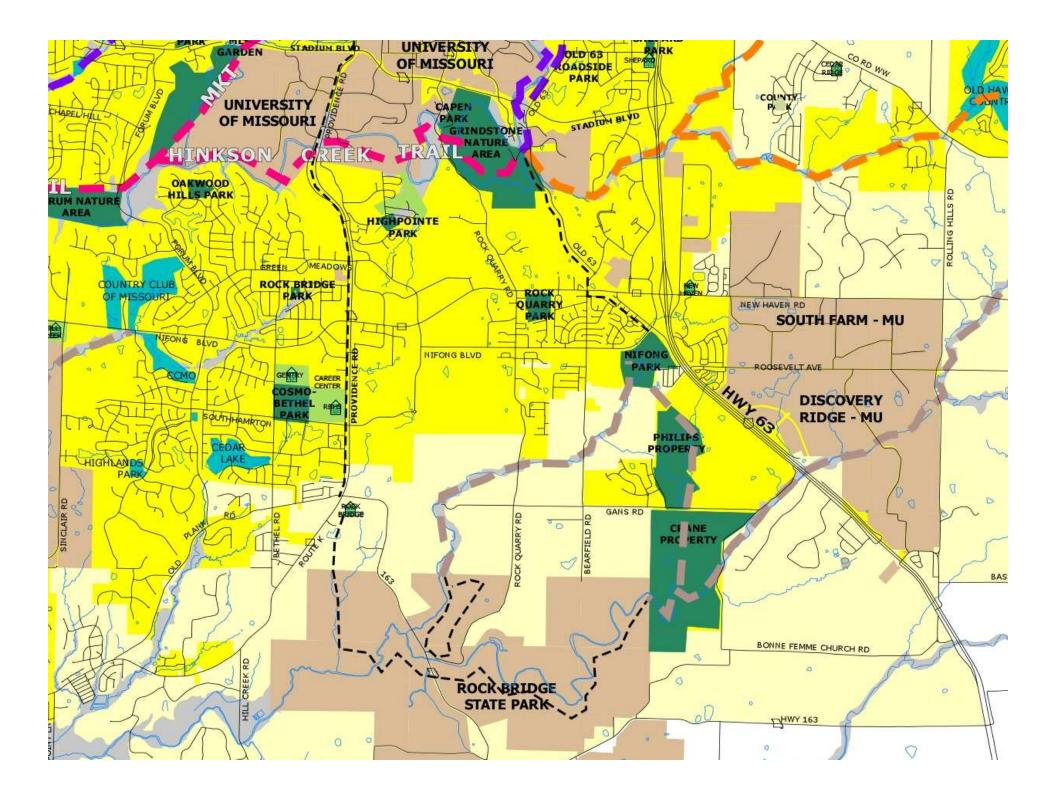
Rock Bridge State Park



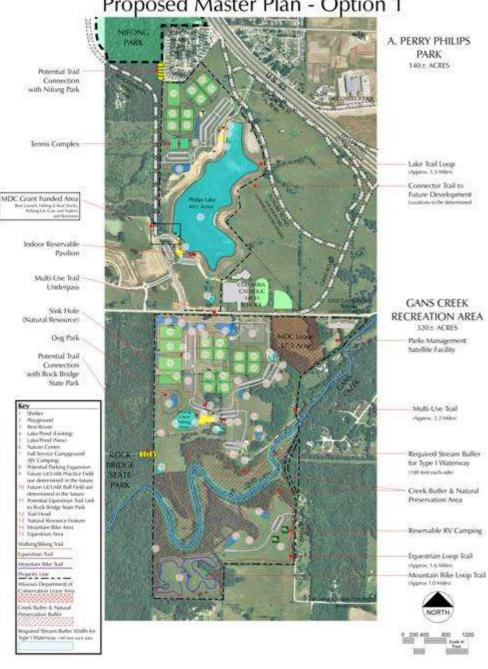
Proposed development near the site





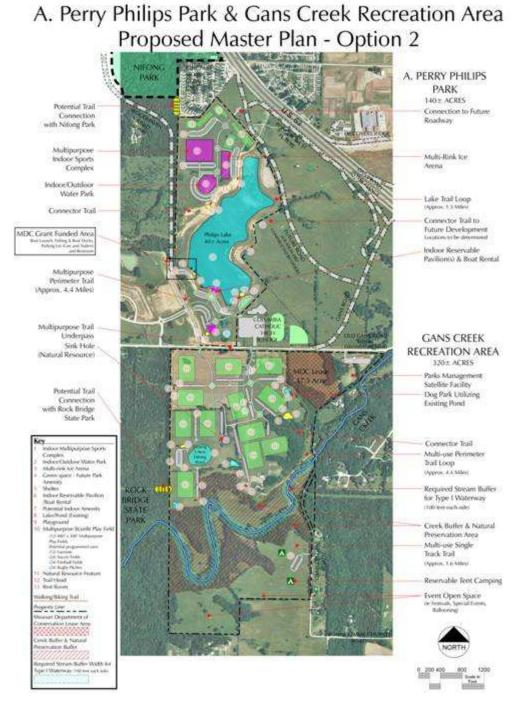


Option 1

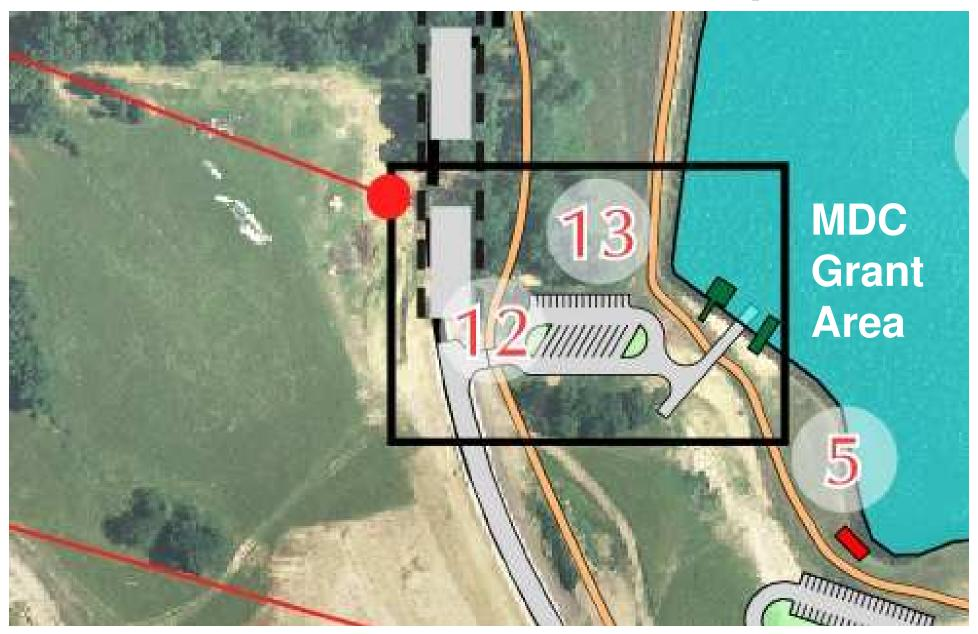


A. Perry Philips Park & Gans Creek Recreation Area Proposed Master Plan - Option 1

Option 2



Amenities Common to Both Options

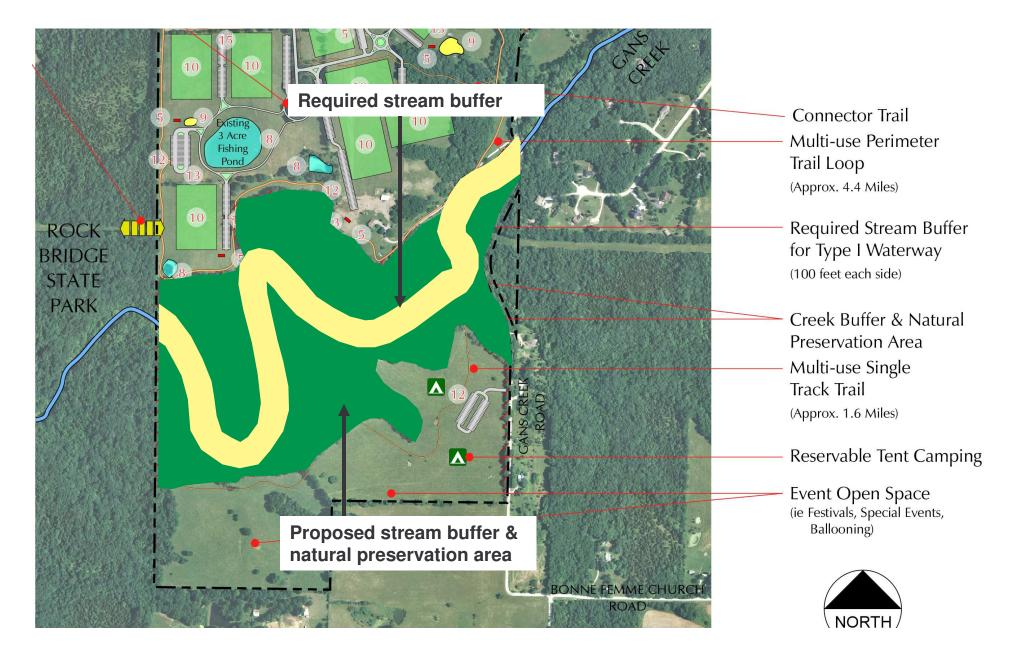


MDC Grant Amenities



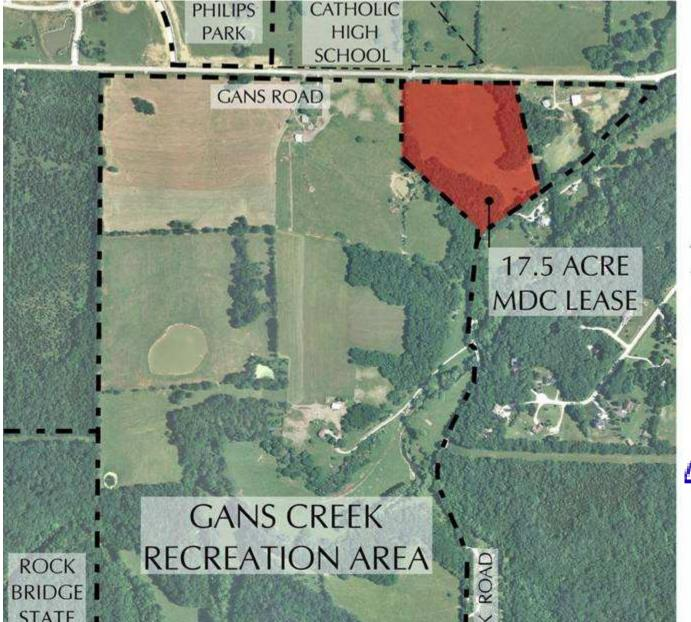


Protected Areas





MDC Leased Land

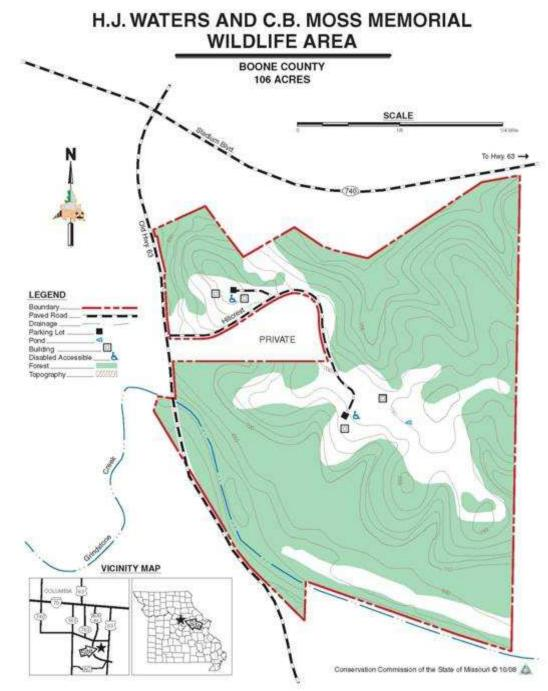


Gans Creek Recreation Area with MDC Lease Area



MDC Land Exchange

- City leases approx 17.5 acres at Gans Creek Rec Area
- City receives lease of the 106 acres Waters-Moss Wildlife Area.
- Possible uses include trails, shelters, playgrounds and a management center to service parks on south side of Columbia.



Amenities Common to Both Options May Vary in Location and Scale



Park Amenities






Outdoor Sports









Amenities Unique to One Option

Ice Rink

Indoor/Outdoor Aquatics







Open Space for Practice Fields, Special Events or Festivals.



Campgrounds (Full-Service)

Campgrounds (Primitive)

Completing the Master Plan

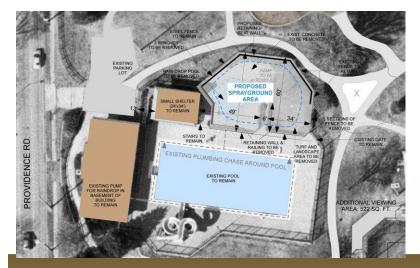
- Deadline for public comments ends January 31, 2009.
- Park staff will compile all comments and create a draft master plan(s).
- Master plan will be submitted to Council who may direct it to the P&R Commission for their comment.
 - Commission may schedule a public hearing for additional comments.
 - Commission will recommend a master plan to City Council.
- Council will schedule a public hearing after commission recommendation.

6. Skate Park Lighting

7. City Council Action Items

- 1. March-Heibel Building
- 2. Douglass Sprayground/Baseball Public Hearing
- 3. Fitness Station Renovation







8. Capital Project Update



Stephens Lake Park Waterfalls

Waterfall Box Installation







Small Waterfall Construction



Auburn Hills Park Half-Court Basketball Court And Walkway





PMC Improvements



Secure Storage and Workspace for Forestry and Turf Crews



Nifong Park Lake Dam Renovation





November

January

LAN Clubhouse Soffit Repair





LAN Golf Clubhouse Restroom Flooring and Knox Box



Garth Nature Area Parking Lot Paving



Atkins Park Foul Ball Pole Extensions



ARC Solar Lighting





Albert-Oakland Park Tree Installation in Islands





CCRA Dexheimer Restroom Retaining Wall





CCRA Harris Shelter Parking Lot Landscape Beds





9. Commission Comments

10. Staff Comments

11. Public Comments

Adjourned

Creating Community through People, Parks and Programs