



Approval of Agenda Action

2. Approval of Minutes from September Action

3. Approval of September Monthly Report Action

4. 2009 Trails Master Plan

5. Bonnie View Park Planning Update

6. Council Items

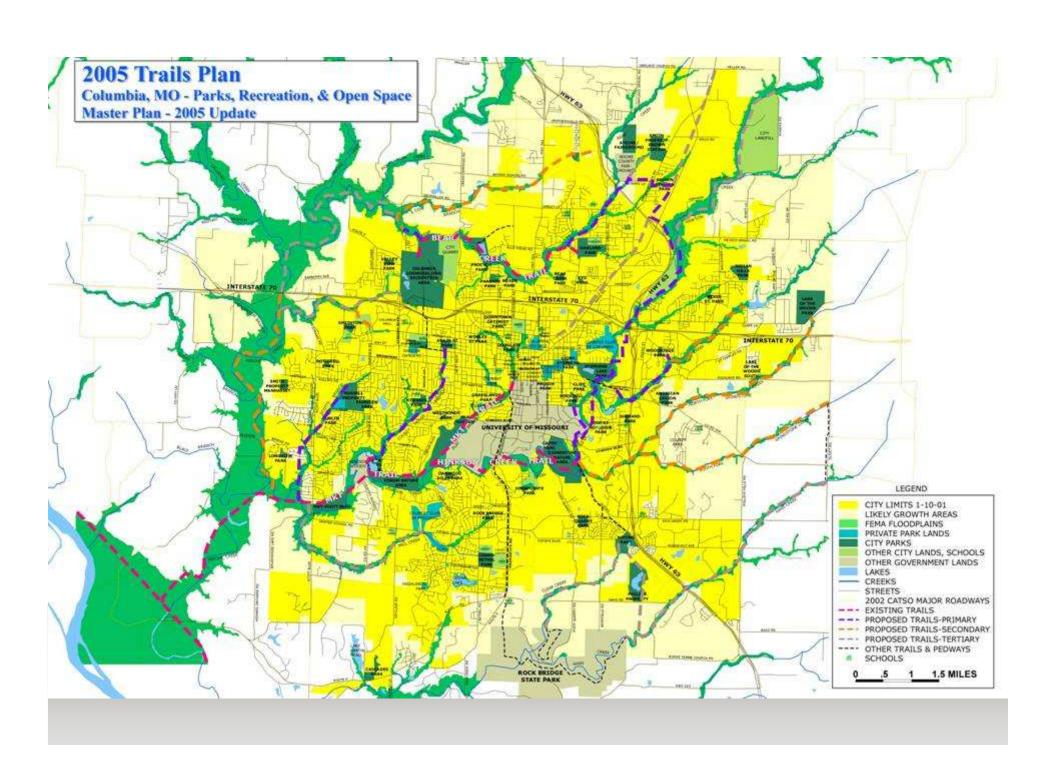
7. Capital Project Update

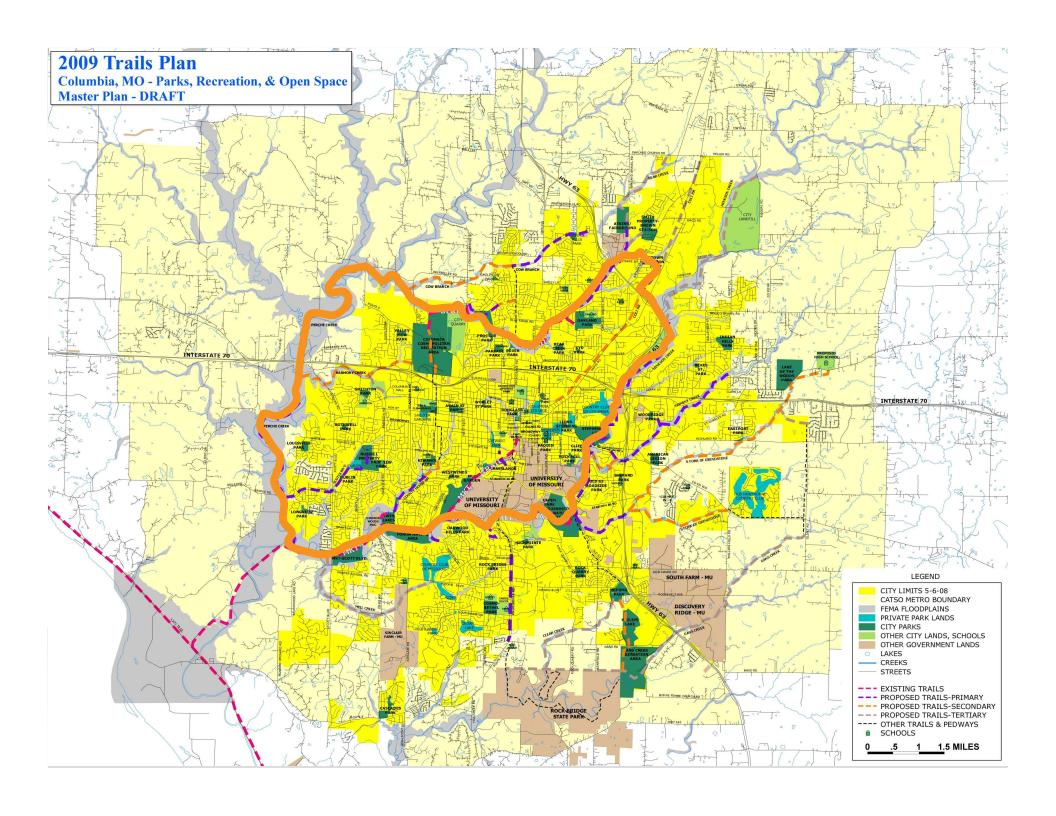
8. Recreation Services Update

9. Commission Comments

10. Staff Comments

11. Public Comments





Additions To The Plan Funding Priority

MKT Grasslands to Garth 0.5 miles

Primary

Funded

Grasslands Park & Garth Ave to MKT

Hinkson Trail Greenbriar Connector 0.5 miles Primary

Funded

Greenbriar Rd to Hinkson Creek Trail/Green Tennis Cntr.

Bear Creek Trail Connector 0.5 mile

Primary

Funded

Garth Nature Area to Blue Ridge Rd.

Bear Creek Trail Python Connector 0.5 miles Primary

Funded

Python Ct. to Creasy Springs Rd.

MKT Forum Connectors 0.5 miles

Primary

Not funded

Katv Ln to MKT & MAC to MKT

CCRA Trail 1 mile

Secondary

Not funded

Skate Park to 1-70

Moon Valley Connector 1.0 miles

Secondary

Not funded

Buck's Run Rd. to Moon Valley Rd to Hominy Crk. Trail

Bear Creek Trail Connector 0.5 mile Secondary

Not funded

Blue Ridge Rd. to Providence Rd.

Gans Creek 2.0 miles

Tertiary

Not funded

Gans Creek Recreation Area to Rock Bridge Elementary

Bear Creek Trail 2.5 miles

Tertiary

Not funded

Atkins Park to Oakland Church Rd.

Seven Oaks Connector 0.3 miles

Tertiary

Not funded

Changes in Priority Classification 2005 Priority 2009 Priority

Hominy Branch 2.0 miles Secondary Primary

Woodridge Park to Thessalia Subdivision

Providence Rd. Trail 2.0 miles Other Pedway Primary

Rock Bridge Elementary to Green Meadows Rd.

Perche Creek 5.0 miles Secondary Primary

Interstate 70 to MKT

Grindstone Trail 1.2 miles Secondary Primary

Grindstone Nature Area to Confluence of N. & S. Forks

Cow Branch/Bear Creek 2.0 miles Secondary Primary

Providence Rd. to Auburn Hills Neighborhood

County House Branch 1.7 miles Primary Secondary &

Stadium Blvd. to Again Street Park Tertiary

Harmony Creek 3.0 miles Tertiary Secondary

CCRA to Perche Creek

Philips Lake Connection 2.0 miles Tertiary Secondary

Gans Creek (near Rock Bridge State Park) to Nifong Park

COLT 3.0 miles Tertiary Secondary

Southern Portion, Highway 63 to Columbia College

Harmony Creek Connector 0.5 mile Secondary Tertiary

Worley St. to Harmony Creek

Hinkson Creek Trail 1.0 mile Primary Tertiary

Rockhill Park Connector

Projects with Adjustments in Scope of Trail

Proposed Change

Bear Creek Trail 1.6 mile

Smiley Lane/Lange Middle School to Atkins Park

Tract

Portion of trail with primary priority extended to Atkins

North Fork of Grindstone Creek 6.5 miles

Extend trail from LOW Golf Confluence of

N. & S. Grindstone Forks to the new high school property Course to site of new high school

South Fork of Grindstone Creek 4.0 miles

Portion of trail from Old Confluence of North

and South Forks of Grindstone

Hawthorne to Olivet Road

Creek to Olivet Road

shown as a pedway along Hwy

WW

Scott's Branch Trail 1.4 miles

Eliminated as trail route will now MKT to Gillespie

Bridge Rd. Follov

Follow Chapel Hill Pedway to

Perche Trail

Project with no changes from 05 Plan **Funding Priority** Hinkson Creek Trail 3.5 miles Primary **Funded** Grindstone Nature Area to Stephens Lake Park **Primary** Not funded Hinkson Creek Trail 5.0 miles Stephens Lake Park to Boone County Fairgrounds Hominy Branch 2.0 miles Primary **Funded** Broadway Pedway to Woodridge Scotts Branch 1.6 miles **Primary** Funded Gillespie Bridge Road to Russell Property County House Branch 1.3 miles **Primary Funded** Twin Lakes Park to Stadium Blvd Bear Creek Trail 1.2 miles Not funded Primary Blue Ridge Road to Smiley Lane/Lange Middle School Bear Creek Trail 0.5 mile Primary Not funded CCRA to Blackfoot Road Cow Branch/Bear Creek 2.8 miles Secondary Not funded Blackfoot Rd. to Providence Rd. Hinkson Creek Trail 4.5 miles **Tertiary** Not funded Mexico Gravel Road to north side of City Landfill **Tertiary** Not funded Perche Creek 5.0 miles Bear Creek Trail to Interstate 70 Mill Creek 3.6 miles **Tertiary** Not funded MKT to Nifong Road-CCMO Area Clear Creek 2.8 miles **Tertiary** Not funded Nifong Park to Rock Bridge State Park Tertiary Northern Portion, Brown Station Park to Heller Road Bear Creek Trail 0.5 mile **Tertiary** Not funded Boone County Fairgrounds to Smith Property-Brown

Commission Action Needed: Recommendation to Council

Options

- 1. Recommend adoption of plan as proposed.
- 2. Recommend adoption of plan with modifications as suggested by the Commission.
- 3. Delay action pending request for additional information.
- 4. Recommend disapproval of plan. If this option is selected, should provide Council with reasons for the recommendation.



5. Bonnie View Park Planning Update



6. Council Items

1. MKT Bridge Replacement






























7. Capital Project Update





Philips Park Lake Perimeter Trail





Philips Park Perimeter Trail





Philips Lake Parking and Boat Ramp





Parking Lot Preparation

Boat Ramp Preparation



American Legion Park Entry Drive Asphalt Overlay





Valleyview Park Basketball Court New Asphalt





Stephens Lake Park Amphitheater Footings










Rock Hill Park Rollins Entrance





Cascades Park Connecting Walkways













Smiley Park Shelter





Smiley Park Full Court Basketball











Grasslands Park Dedication 10/10/09





Auburn Hills Park Dedication 10/10/09



8. Recreation Services Update

Heritage Festival: Sept 19-20, 2009









Family Fun Fest: Creative Kids

- Collaboration with Office of Cultural Affairs
- ·Last Family Fun Fest will be Oct 21 (Percussion is Phun): 6-8 pm





Older American Klub / 50+

- •2 new Osher Lifelong Learning classes for the fall session.
- •Very well attended day trips/50+ Explorer outings.
- Bands were all active with performances.





Classes

- Armory Science Klub has 9 participants (below).
- Martial arts, guitar, and dance classes have nearly full enrollment this fall.





Pooch Plunge

- ·Held at Albert-Oakland Family Aquatic Center on Sept 8.
- · About 80 dogs participated.








Halloween Events

- •BYOBW (Bring Your Own Big Wheel) Ghosts and Goblins: Oct 31 from 9-11 am at the ARC. Kids (ages 3-6) will ride the ARC Track in costume. Price is \$5 per child.
- •Tiger Night of Fun: Oct 31 from 5-7 pm at Hearnes Center. Free!







- 9. Commission Comments
- 10. Staff Comments
- 11. Public Comments

