Introduced by		-
First Reading	Second Reading	
Ordinance No	Council Bill No.	B 364-13

AN ORDINANCE

determining it is in the public interest to construct a bicycle boulevard from the Wabash Station to the Hominy Trail; approving and adopting plans and specifications; determining that the work shall be done by contract; calling for bids through the Purchasing Division; providing for payment for the improvement; authorizing the City Manager to obtain, execute and record all documents necessary for the improvement; providing for compliance with the prevailing wage law and state-mandated construction safety training; and fixing the time when this ordinance shall become effective.

WHEREAS, the City Council adopted a resolution declaring the necessity of constructing a bicycle boulevard from the Wabash Station to the Hominy Trail; and

WHEREAS, the notice of a public hearing on this project was published in a daily newspaper of general circulation in the city; and

WHEREAS, the City Council has held a public hearing on construction of the improvement.

NOW, THEREFORE, BE IT ORDAINED BY THE COUNCIL OF THE CITY OF COLUMBIA, MISSOURI, AS FOLLOWS:

SECTION 1. The Council finds that the construction of a bicycle boulevard from the Wabash Station to the Hominy Trail, in accordance with City of Columbia Street and Storm Sewer Specifications and Standards, in the City of Columbia, Missouri, more specifically described as the Bike Boulevard – Wabash to Hominy Trail Project, is necessary for the welfare and improvement of the city and that it is in the public interest that such improvements be made. This project includes:

- Widening the existing sidewalk north of the Wabash Station;
- Reconstructing the intersection of Orr Street and Ash Street to install raised crosswalks to slow traffic and increase bicycle and pedestrian visibility;

- Construction of a concrete median at the intersection of College Avenue and Ash Street and removal of existing plastic delineators;
- Lane striping consistent with the bicycle boulevard designation; and
- Installation of wayfinding signage along the entire bicycle boulevard.

SECTION 2. The plans and specifications for this improvement, as prepared by the Director of Public Works, are hereby approved and made a part of this ordinance by reference.

SECTION 3. The construction of the improvement shall be done by contract in accordance with the plans and specifications, the laws of the State of Missouri, and the Charter and Ordinances of the City of Columbia, Missouri.

SECTION 4. The Purchasing Agent is hereby authorized to call for bids and execute a contract for the improvement.

SECTION 5. Payment for this improvement shall be made from Non-Motorized Transportation Funds and such other funds as may be lawfully appropriated.

SECTION 6. The City Manager is authorized to obtain, execute and have recorded all licenses, easements, deeds and any other conveyances or instruments necessary for the City to complete this improvement.

SECTION 7. The contract for the improvement shall provide that not less than the prevailing hourly rate of wages, as found by the Department of Labor and Industrial Relations of Missouri, shall be paid to all workers performing work under the contract. The contractor's bond shall guarantee the faithful performance of the prevailing hourly wage clause in the contract. The City shall also cause to be inserted into the contract a stipulation that all laborers and mechanics employed by the contractor or subcontractors in the performance of work under the contract shall be paid wages at rates not less than those prevailing on similar construction in the locality as determined by the Secretary of Labor in accordance with the Davis-Bacon Act.

SECTION 8. The bid specifications and contract for the improvement shall provide that the contractor and any subcontractor shall provide a ten-hour Occupational Safety and Health Administration construction safety program (or a similar program approved by the Missouri Department of Labor and Industrial Relations) for all employees working on-site. All employees working on the site of the improvement are required to complete the safety program within 60 days of beginning work on the improvement project.

SECTION 9. This ordinance shall be in full force and effect from and after its passage.

PASSED this da	ay of, 2013.
ATTEST:	
City Clerk	Mayor and Presiding Officer
APPROVED AS TO FORM:	
City Counselor	



Source: Public Works

John

Agenda Item No:

To: City Council

From: City Manager and Staff ///

Council Meeting Date: Dec 2, 2013

Re: Bike Boulevard-Wabash to Hominy Trail Bid Call and Acquisition of Easements

EXECUTIVE SUMMARY:

Staff has prepared for Council consideration legislation authorizing the acquisition of easements necessary to construct the Bike Boulevard-Wabash to Hominy Trail project, and authorizing a bid call though the Purchasing division. The public hearing for this project was held on September 3, 2013.

DISCUSSION:

The Bike Boulevard from the Wabash Station to Hominy Trail project is part of the Non-Motorized Transportation (GetAbout) program. It is a planned upgrade to the Windsor - Ash Bike Boulevard that was implemented as a pilot project. Due to the positive results of the pilot implementation, this upgrade will construct permanent improvements. It will also extend the Bike Boulevard to the Hominy Trail using way-finding signage and striping.

The project includes widening the existing sidewalk north of the Wabash Station, to accommodate bicycles in both directions, and safety improvements at the intersections of Orr Street and Ash Street, and College Boulevard and Ash Street. The improvements at Orr and Ash streets include complete reconstruction of the intersection, and raised crosswalks, to slow traffic and increase bike and pedestrian visibility. The improvements at College and Ash include a raised concrete median and removal of the plastic delineators.

Per Council direction, the intersection of Orr and Ash streets will become an all-way stop for vehicles. This results in the saving of two parking spaces on Orr Street. In addition, two parking spaces will be removed to improve safety at the intersection, and three new parking spaces added on Orr street, for a net increase of one parking space in the area.

Lane striping will be added consistent with the bike boulevard designation, and way-finding signage will be installed along the entire bike boulevard route to assist users with navigation. Current plans are attached. Staff anticipates construction to begin once Ameren Missouri completes their remedial actions at the former gas plant site located at 210 Orr Street.

FISCAL IMPACT:

The current project cost estimate is \$369,000, and funding is from the Non-Motorized Transportation (GetAbout) grant.

VISION IMPACT:

http://www.gocolumbiamo.com/Council/Meetings/visionimpact.php

A network of safe roadways in and around the City will provide sustainable, efficient mobility to vehicular travel and other modes in a complimentary manner.

SUGGESTED COUNCIL ACTIONS:

Approve the legislation authorizing the acquisition of easements necessary to construct the Bike Boulevard-Wabash to Hominy Trail, and authorizing a bid call though the Purchasing division.

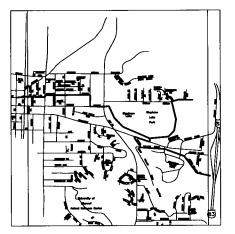
FISCAL and VISION NOTES:								
City Fiscal Impact Enter all that apply		Program Imp	act	Mandates				
City's current net FY cost	\$0.00	New Program/ Agency? No Federal or State mandated?			No			
Amount of funds already appropriated	\$250,000.00	Duplicates/Expands an existing program?	No	Vision Implementation impac				
Amount of budget \$119,000.00 needed		Fiscal Impact on any local political No subdivision?		Enter all that apply: Refer to Web site				
Estimated 2 year	ar net costs:	Resources Rec	ıvired	Vision Impact?	Yes			
One Time \$0.00		Requires add'I FTE Personnel?	No	Primary Vision, Strategy and/or Goal Item #	13			
Operating/ Ongoing	Natura		No	Secondary Vision, Strategy and/or Goal Item #	13.3			
C		Requires add'l capital equipment?	No	Fiscal year implementation Task #				

City of Columbia, Missouri Department of Public Works



BIKE BLVD UPGRADE

Wabash to Hominy Trail
MoDOT Project No. CPP-9999(519)
City Project No. C00546
Preliminary Plans



LOCATION MAP

GENERAL NOTES

- All construction to be in accordance with "City of Columbia Street and Storm Sees Specifications and Standards" (Current edition).
- 2. Known underground utilities are shown in their approximate locations. Other utilities
- 3. All removes of driveway povements should be verified by field engineer.
- 4. All exception to be in occordance with Sections 319.010–319.050, Revised Statutes of the Statu of Manuscri. Such compliance shall not, however, socials any promor modeling only exception form delay so in a careful and proteint momer, nor shall it excuse such person from Bobbly for any domage or injury to underground utilities resulting from the exception.
- 5. All disturbed earth areas shall be restored as per TS-14 Seeding and TS-9 Erosia
- Removale shall be in accordance with TS-4. The field inspector shall verify remove of all driveray povernent.
- Removal of trees and bushes shall be verified by field inspectors. Exercise couldon shan working near the construction limits to minimize disturbance to adjacent trees and shrubs that are not believe moved by construction activities.
- No open transhes will be allowed overnight outside of the "road closed" one.
 Apphalitic "cold mix" shall be used as a temporary patch overnight. Temporary patching shall be considered incidental to the work.

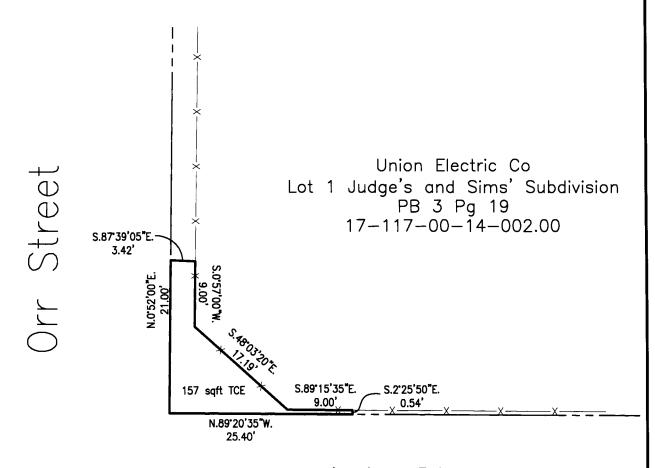


Description	Sheet No	
Cover Sheet	1	
Plan Sheet - Wabash Sidewalk	2	
Plan Sheet — Wabash Sidewalk	3	
Cross sections - Orr / Ash Intersection	4	
Right of Way Plans	5	
Traffic Control - Orr / Ash Intersection	6	
College Blvd Crossover	7	
Ergeion Control	8	
Details Sheet	9	
Traffic Control - College Crossover	10	
Stricing and Washington	11-13	

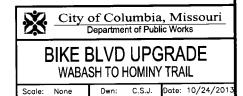
LEGEND OF S	SYMBOLS
POWER POLE TELEPHONE POLE TELEPHONE STREET LIGHT POLE WORD MUTER ON MUTER ON MUTER WORD MUTER WORD MUTER WORD MUTER WORD MUTER WORD MUTER WORD MUTER SWEETER MOMERLE SWEETER MOMERLE FOR THE M	B B B B B B B B B B B B B B B B B B B
BUSH TREE REMOVAL	x x
TREE SILT PENDE/TREE PROTECT FIRSTING PUBLIC SWITZNY SERER	_0 0 0 0
EXISTING SANTHAY SEREN LATERAL EXISTING SANTHAY SEREN TO BE ABANDONED FRACE	5AY X X X
CALLE YELEMSON TELEPHONE ELECTRIC	
TELEPHONE OR ELECTRIC MODERLE WATER MICH	T * C
FRER OFTIC GROOM LIMIT	F0 F0 F0
TEMPORARY CONSTRUCTION EXSENDIT SECURIX & PRACMENT REMOVAL	

8	3 -	Ci			nbia, M t of Publ					
No.	Date									
Flie	No. XX	x-xx	Dea.	C.S.J./T.R.W.	Sheet					
Scot		lone	Den.	T.R.W.	1 ~13					
Date	9/30,	/13	Chk	SAB	1 10					
	В	IKE	. E	BLVD	UPGR	RADE				
•	Wabash to Hominy Trail									
	Approved By									
75	rector of	Publi	c Works			Date				



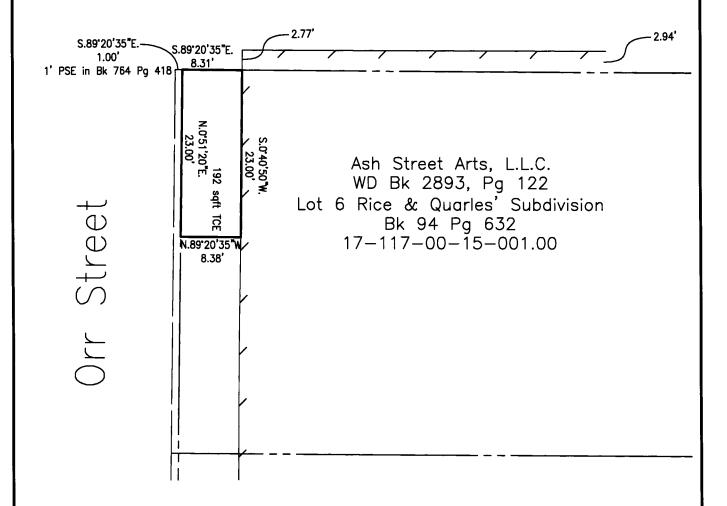


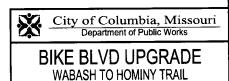
Ash Street





Ash Street





Scale: None Dwn: C.S.J. Date: 10/24/201

CITY OF COLUMBIA, MO PUBLIC WORKS - ENGINEERING DIVISION			NOTIFIED OF 2/23/13 I.P. MEETING	I.P.	NOTIFIED OF 9/3/13 P. H. BY CERT. MAIL	NOTIFIED OF OF DEC '13 ORDNANCE	SPOKE WITH ON PHONE OR LEFT MESSAGE	MET IN OFFICE or ON SITE	NOTES
PROPERTY OWNER CONTACT LOG Project: Bike Boulevard - Wabash to Hominy By: Tyler Wallace									
	PARCEL NO./ADDRESS OWNER NAME OWNER ADDR		MEETING	MEETING	CENT. WAIL	TO ACQUIRE	LEI I MESSAGE	ONSITE	
1711700000040001 / 310 E Walnut St.	Union Electric Company	PO Box 149 St. Louis, MO 63166	x		x	x	Spoke with on the phone and left message	Met on site	8/12-13 - No answer; 8/16 Met with Mike Holman, local Site Manager. He indicated that adjacent sidewalks will likely be damaged during planned future demolition work at the AmerenUE site and suggested the two projects be coordinated to minimize the impact to the surrounding area. 11/21/13 - Left message informing Mike about ordnance to acquire
1711700150010001 / 1100 Orr St.	Ash Street Arts, LLC	1101 East Walnut Columbia, MO 65201	x		х	х	Spoke with on the phone		7/31 - Mr. Timberlake had several concerns about the project. His biggest concern was the permanent loss of parking stalls in the area. His other concerns included how the plans addressed working around the canopy columns in front of his building and how long the intersection would be closed. 8/12 - Asked if a stop sign could be used for the northbound Orr Street traffice to improve safety instead of removing parking on the west side of Orr St. 11/21/13 - Informed Mark Timberlake of Ordnance to Acquire going to Council. Described changes to save parking in the area and sent info via e-mail.