701 East Broadway, Columbia, Missouri 65201



Agenda Item Number: R 123-15 Department Source: Public Works To: City Council From: City Manager & Staff Council Meeting Date: 8/3/2015 Re: Public Hearing - Clark Lane West Sidewalk and Hinkson Creek Trail Connection

#### **Documents Included With This Agenda Item**

Council memo, Resolution/Ordinance

**Supporting documentation includes:** Map, Contact Log, Sign-in Sheets, Correspondence from Public

### Executive Summary

Setting a public hearing for Tuesday, September 8, 2015, for the Clark Lane West Sidewalk and Hinkson Creek Trail connection project. This project includes the construction of a new sidewalk on Clark Lane from Paris Road (Rte. B) to the U.S. Hwy 63 Connector, and a trail under I-70 connecting Clark Lane to Mehl Road, as shown on the attached location map. The proposed sidewalk will be six (6) ft wide from the back of curb, and five (5) inches thick. The Hinkson Creek trail connection will be ten (10) ft wide, with a one (1) ft buffer on each side, and will be six (6) inches thick with reinforcement. An Interested Parties (IP) meeting was held on February 11, 2015. The total estimated cost for this project is \$1,307,500.

#### Discussion

The Clark Lane West Sidewalk and Hinkson Creek Trail connection project is part of the Non-Motorized Transportation (GetAbout) program. The project includes a new six (6) ft wide sidewalk with curb along the north side of Clark Lane between Paris Road (Rte B) and the east side of the U.S. Hwy 63 connector in front of Quiktrip. The project also includes a ten (10) ft wide trail that will connect the new sidewalk on Clark Lane underneath the I-70 bridges to Mehl Road, on the south side of I-70. Right of way acquisition will be required for several properties along the project corridor.

An IP meeting was held on February 11, 2015. Twenty (20) people signed in at the meeting and eight (8) official comments (attached) were received at the meeting, by electronic mail, or by telephone. The comments generally were in favor of the sidewalk and trail additions to the area. Several comments suggested the use of buffer zones (curb, greenspace) between the pedestrians/bikes and the vehicles.

The total estimated cost for this project is \$1,307,500 and will be paid for using GetAbout grant funds. Staff anticipates construction to begin in the Fall of 2016.



### **Fiscal Impact**

Short-Term Impact: The total project is estimated to cost \$1,307,500 and will be funded by the GetAbout grant. This cost includes engineering, right of way acquisition, and construction.

Long-Term Impact: Routine maintenance as needed.

#### Vision, Strategic & Comprehensive Plan Impact

<u>Vision Impact:</u> Development, Transportation <u>Strategic Plan Impact:</u> Health, Safety and Wellbeing, Infrastructure <u>Comprehensive Plan Impact:</u> Infrastructure

### **Suggested Council Action**

Adopt the resolution setting a public hearing for the Clark Lane West Sidewalk and Hinkson Creek Trail connection project.

#### Legislative History

02/11/15 - IP Meeting

09/02/14 - (R 166-14) Professional Engineering Services Agreement with CDG Engineers, Inc.

09/03/13 - (REP 134-13) Non-Motorized Transportation (Get About) Project Prioritization

10/25/12 - Parks & Recreation Commission presentation

10/23/12 - Environment & Energy Commission presentation

10/17/12 - Bicycle & Pedestrian Commission presentation

10/11/12 - Disabilities Commission presentation

10/01/12 - (REP 152-12) Additional Federal Grant Funding for Nonmotorized Transportation Projects

Øepartment Approved

City Manager Approved

#### A RESOLUTION

declaring the necessity for construction of a sidewalk along the north side of Clark Lane between Paris Road (Route B) and east of the U.S. Highway 63 Connector, construction of a trail connection on the west side of the Clark Lane bridge continuing south under Clark Lane and Interstate 70 and connecting to the east side of Mehl Road, and reconstruction of driveways to meet ADA requirements, more specifically described as the Clark Lane West Sidewalk and Hinkson Creek Trail Connection project; stating the nature of and the estimate of the cost of the improvement; providing for payment for the improvement; providing for compliance with the prevailing wage law; and setting a public hearing.

BE IT RESOLVED BY THE COUNCIL OF THE CITY OF COLUMBIA, MISSOURI, AS FOLLOWS:

SECTION 1. The City Council deems the construction of a six-foot wide sidewalk along the north side of Clark Lane between Paris Road (Route B) and east of the U.S. Highway 63 Connector, construction of a 10-foot wide trail on the west side of the Clark Lane bridge continuing south under Clark Lane and Interstate 70 and connecting to the east side of Mehl Road, reconstruction of driveways to meet ADA requirements and other miscellaneous work, all in accordance with City of Columbia Street and Storm Sewer Specifications and Standards, more specifically described as the Clark Lane West Sidewalk and Hinkson Creek Trail Connection project, necessary to the welfare and improvement of the City.

SECTION 2. The nature and scope of the improvement shall consist of furnishing all labor, materials, transportation, insurance and all other items, accessories and incidentals thereto necessary for the complete construction of the improvements.

SECTION 3. The estimated cost of this improvement is \$1,307,500.00.

SECTION 4. Payment for this improvement shall be made from Non-Motorized Transportation Pilot Program Funds and such other funds as may be lawfully appropriated.

SECTION 5. Any work done in connection with the construction of the improvement specified above shall be in compliance with the provisions of the prevailing wage laws of the State of Missouri. The City shall also cause to be inserted into the contract a stipulation that all laborers and mechanics employed by the contractor or subcontractors in the performance of work under the contract shall be paid wages at rates not less than

those prevailing on similar construction in the locality as determined by the Secretary of Labor in accordance with the Davis-Bacon Act.

SECTION 6. A public hearing in respect to this improvement will be held in the Council Chamber of the City Hall Building, 701 E. Broadway, Columbia, Missouri, at 7:00 p.m. on September 8, 2015. The City Clerk shall cause notice of this hearing to be published in a newspaper published in the City.

ADOPTED this \_\_\_\_\_ day of \_\_\_\_\_, 2015.

ATTEST:

City Clerk

Mayor and Presiding Officer

APPROVED AS TO FORM:

City Counselor

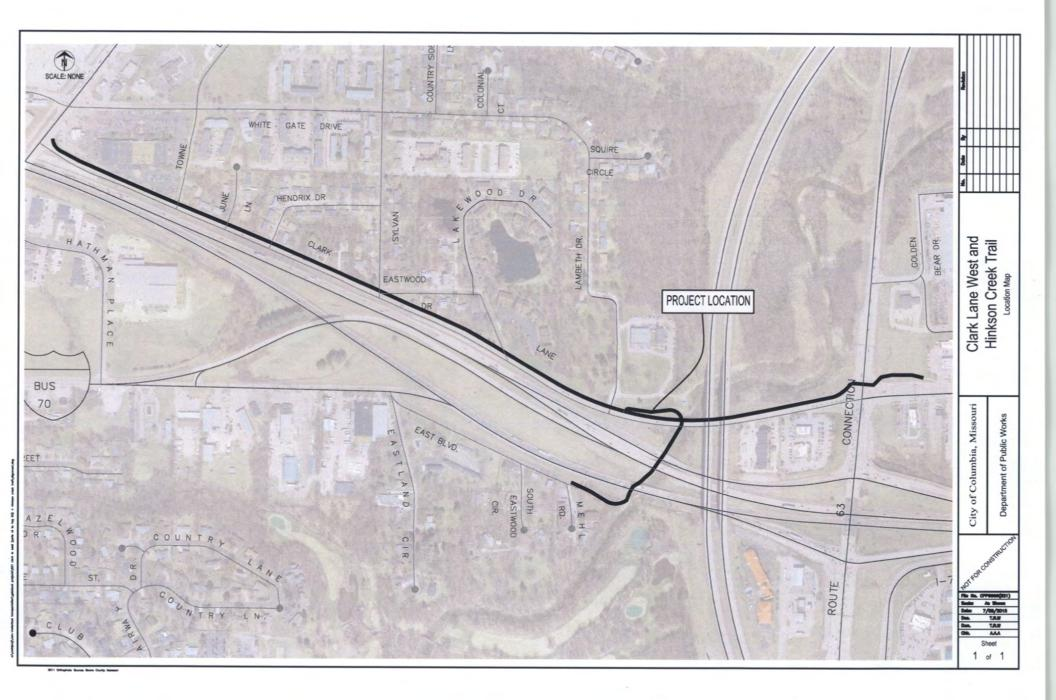
# City of Columbia

701 East Broadway, Columbia, Missouri 65201



# SUPPORTING DOCUMENTS INCLUDED WITH THIS AGENDA ITEM ARE AS FOLLOWS:

Map, Contact Log, Sign-in Sheets, Correspondence from Public



CITY OF COLUMBIA, MO PUBLIC WORKS - ENGINEERING DIVISION							
PROPERTY OWNER CONTACT LOG			OF 2/28/15 I.P.	2/20/15 I.P.	NOTIFIED OF 7/8/15 P. H. BY	SPOKE WITH ON PHONE OR LEFT MESSAGE	NOTES
Project: Clark Lane West and Hinkson Creek Trail By: Tyler Wallace							
PARCEL NO./ADDRESS	OWNER NAME	OWNER ADDRESS	MEETING		CERT. MAIL		
1711000040050001 / 2016 Paris Rd	SPIRIT MASTER FUNDING VI	16767 N PERIMETER DR #210, Scottsdale AZ 85260				x	
1711000040060001 / 2102 Whitegate Dr	Columbia Insurance Group	PO BOX 618, Columbia, Mo, 65202				x	
1711000050150001 / 2203 Clark Ln	MWJ Properties, LLC	4115 State Rd J, Fulton, Mo 65251					No phone number
1711000050140001 / 2207 Clark Ln	Snell, Harry William and Jo	2207 Clark Ln, Columbia, Mo 65202					No phone number
1711000050130001 / 2209 Clark Ln	Theberge, Kimberly jean	8701 Highway 63 S, Columbia, Mo 65201					No phone number
1711000050080001 / 1500-1502 June Ln	Binney, Susan F & David	122200 Old Hwy 63 N, Hallsville, Mo 65255				x	
17110 <b>0</b> 0050070001 / 2301 Hendrix Dr	Richards, J <b>a</b> mey	2301 Hendrix Dr, Columbia, Mo 65202					No phone number
1711000050180001 / 2300 Hendrix Dr Apt A+B	Anderson, Adam L	2300 Hendrix Dr Apt B, Columbia, Mo 65202					numbers don't connect
171100 <b>0</b> 070010001 / 2315 Clark Ln	Brookins, Steve & Christy	3210 Kohler Circle, Columbia, Mo 65203					No phone number
1711000070020001 / 2401 Clark Ln	Brookins, Steve & Christy	3210 Kohler Circle, Columbia, Mo 65203					No phone number
1711100070090001 / 2403 Clark Ln	Schepers, Jacquelene S	407 Leeds Ave, Eldon, Mo 65026					No phone number
1711100070080001 / 2407 Clark Ln	PO Properties LLC	1620.5 West Wallen Apt 2S, Chicago, IL 60626					No phone number

•



See where it takes you.

# Clark Lan West and Hinkson Creek Trail IP Meeting City Hall Wednesday, February 11, 2015

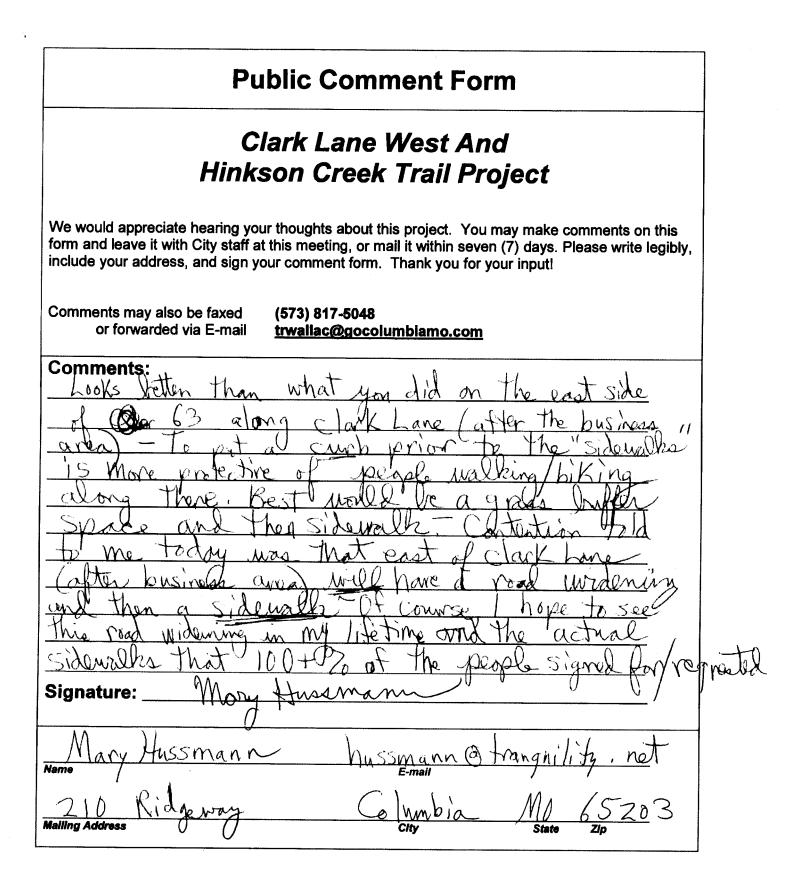
Name	Mailing address	E-mail address	Do you want to be updated about future sidewalk, ped and trail projects? Check of	
			Yes	No
annette Triplett	PO Box 7127 65205	annette @ fed Net.org		
Allyssa Golden	SLOCI ADEVICIÓN Dr	goidena@heaith.missouri.edu		X
Gab. Ailes	5206 Aberiorn Dr	gra Tw6 (2) mail missouri ed J		$\mathcal{A}$
Jush Scott	5E GREEN MEADOWS RD	JLSWC8@mail.missouri.edu		X
Elle Band	2004 N. Parklam (t	Etter EBoyde 3kw-inc.co	m VI	
Mary Hussmann	210 Ridgeway AV. 652	"hussmanna tranquility."		
Muchael Eduards	910 Scalia AGA GSZCZ	educidsmade Olicema licem		
onner Handel	3383 old 63 5 65201	Comme Connel mission and a	<i></i>	
ANTHONY E. STANTCH	315 LaSalle Place	StanTORI-ONTHON Chotmal.com		
KENT HUTTE	3600 LANSING AVE.	happon Kent @ Sika. 1. com		



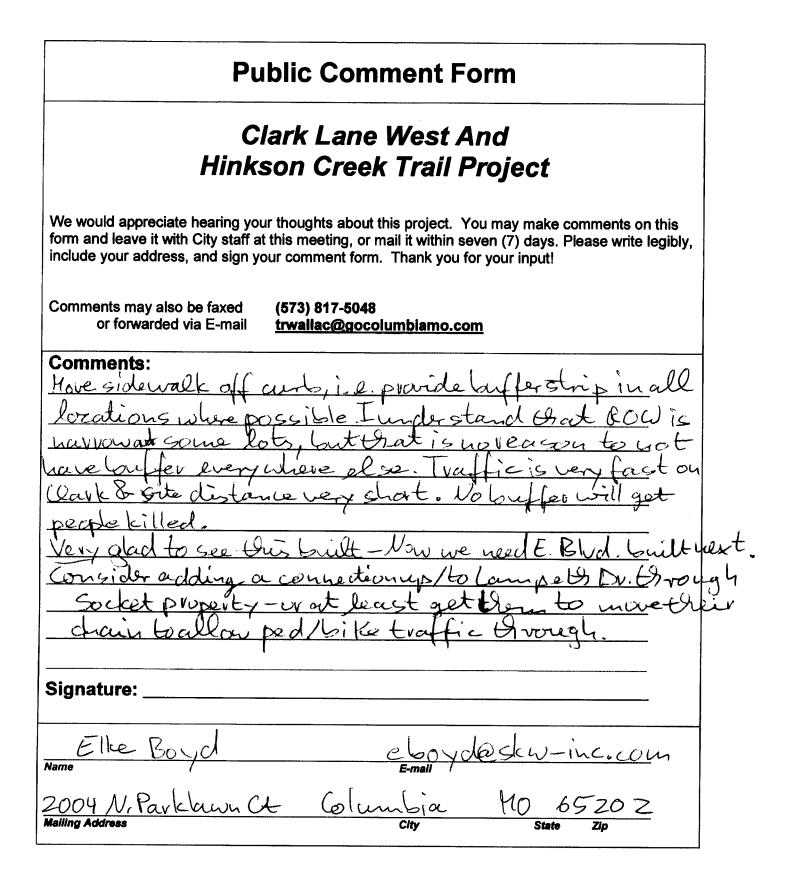
See where it takes you.

# Clark Lan West and Hinkson Creek Trail IP Meeting City Hall Wednesday, February 11, 2015

Name	Mailing address	E-mail address	Do you want to be updated about future sidewalk, pedway and trail projects? Check one.		
Layne Bush	2508 Eastword Dr.	Columbia Mo 65202	Yes V	No	
Greg Ahrens	1504 Sylvan Ln	tet No 63			
Kathleen Weinsche	The 1504 Sylvan Lr	$\gamma$	/	· · · · · · · · · · · · · · · · · · ·	
Becky ROWSON	5008 Geetha Dr.	browsong tranquility. net			
Claudic Simkins	457N. Sequeria St				
Kindra Schmidt	3010 E. Stadium Blud				
ENNILY KOHF	14/10/ROSS Street	lekzoze nau missouriedu		:	
Lindsey Richey	1412 Anthony St Apt B	Lnmf 20 mail missourid.		:	
Meranie Karbowski		MMKTAT@Mall.Missouri U	an V		
claire ombaus	100 Bingnam Rd	cduquu (mail missoun.	. coly		
Lewrence	2706 Hillshire	Ksimonson Q a mail. (04			
Simonson					



Public Comment Form					
Clark Lane West And Hinkson Creek Trail Project					
We would appreciate hearing your thoughts about this project. You may make comments on this form and leave it with City staff at this meeting, or mail it within seven (7) days. Please write legibly, include your address, and sign your comment form. Thank you for your input!					
Comments may also be faxed or forwarded via E-mail(573) 817-5048 trwallac@gocolumbiamo.com					
PUERSE PROCEED, I STROKICKY GUPPODET					
DEVELOPMENT OF SOFFE NON- MOTORIZED					
TRANSOPORATION ONTONIS					
Signature:					
KET HOPPER Kent @ gmail.com Name E-mail					
Jack LANSING KLE, COLLINBID IND 65201 Mailing Address City State Zip					



Public Comment Form Clark Lane West And					
We would appreciate hearing your thoughts about this project. You may make comments on this form and leave it with City staff at this meeting, or mail it within seven (7) days. Please write legibly include your address, and sign your comment form. Thank you for your input!					
Comments may also be faxed or forwarded via E-mail	(573) 817-5048 <u>trwaliac@gocolumbiamo.com</u>				
As services whe	Usig finitarys to sit alound town bits				
	Plassie This Should extendin verte open				
	Ear me to USilize, Cumpting I so avtoF				
	S are bruis I don't bileise it is sofe				
I work use this					
Signature:	222				
mithed Edwards	educiósmede estrosil.com E-mail				
710 Senda Xve	Columbia no 650p2				
	City State Zip				

Public Comment Form					
Clark Lane West And Hinkson Creek Trail Project					
form and leave it	with City staff at this m		may make comments on this en (7) days. Please write legibly your input!		
Comments may or forward	•	) 817-5048 llac@gocolumbiamo.com			
Comments: Ied Net pedway it easter transpert transpert transpert transpert transpert transpert transpert	ation We sect would Crivic Trail ane would	such as the <u>e to use ne</u> <u>especially like</u> <u>provide to</u> <u>The sidewe</u> <u>also be ver</u> <u>currently dif</u> <u>as a pedes</u> ict	<u>the connections</u> <u>the connections</u> <u>the future</u> <u>ilk along</u>		
Signature: _	Annette	Triplett			
<u>(RMM)He</u> Namo	TripleH	E-mail	He@PedNlet.org		
Reling Address	7124	Columbia	MD 65205 State Zip		

	Public Comment Form				
Clark Lane West And Hinkson Creek Trail Project					
form and leave it w	ate hearing your thoughts about this project. You may make comments on this vith City staff at this meeting, or mail it within seven (7) days. Please write legibly ess, and sign your comment form. Thank you for your input!				
Comments may als	so be faxed <b>(573) 817-5048</b>				
or forwarde	ed via E-mail <u>trwallac@gocolumbiamo.com</u>				
Comments:	E think this is a tantastic project!				
Ihe 3 <sup>co</sup> a	Data seems like it is some times				
forzo 4 <sup>len</sup>	about up bike fred infrastructure				
and this a	ill be a great value to the area.				
Signature: A	Crican				
lawrence	- Simonson Icsimonson@gmail.com				
Vame	E-mail				
2706 Hillshil	redumbia no 65203				
Malling Address	City State Zip				



### **Clark Ln-Hinkson Creek trail IP meeting**

4 messages

**Boyd, Elke** <Elke.Boyd@skw-inc.com> To: "trwallac@gocolumbiamo.com" <trwallac@gocolumbiamo.com>

Tyler,

Tue, Feb 3, 2015 at 10:09 AM

Tyler Wallace <trwallac@gocolumbiamo.com>

I am very much interested in the Clark Lane – Hinkson Creek Trail project, since I would use this route regularly. However, I will not be able to attend the IP meeting. Do you think you could email the displays to me so I can review the design concept and give my comments?

Much appreciated,

Elke



Elke Boyd, P.E., BCEE Project Manager Direct: 573.234.2648 Cell: 573.303.1880 Elke.Boyd@skw-inc.com

3200 Penn Terrace, Suite 100, Columbia, MO 65202 Office: 573.442.4537 | Fax: 573.442.4543

Survey, Data, Design, Instrumentation, Controls. Our new Energy Services video highlights these & more!

### Shafer, Kline & Warren, Inc. | Forming Partnerships. Delivering Results. | www.skw-inc.com

This e-mail and any attachments are intended only for use by the addressee(s) named herein and may contain confidential or proprietary information. If you are not a named addressee, you are hereby notified that any use, dissemination, distribution or copying of this e-mail and any attachments is strictly prohibited. If you have received this e-mail in error, please notify the sender by replying to this e-mail and permanently delete the original and any copy of this e-mail and any attachment and destroy any printout thereof.

#### **Tyler Wallace** <trwallac@gocolumbiamo.com> To: "Boyd, Elke" <Elke.Boyd@skw-inc.com>

Tue, Feb 3, 2015 at 10:56 AM

Elke,

As soon as the boards come in from the consultant and are approved, I will send all the information to you. Feel free to contact me with any other questions you have.

[Quoted text hidden]

### Tyler Wallace

Work - 573.441.5556

**Boyd, Elke** <Elke.Boyd@skw-inc.com> To: Tyler Wallace <trwallac@gocolumbiamo.com>

Thanks!

From: Tyler Wallace [mailto:trwallac@gocolumbiamo.com] Sent: Tuesday, February 03, 2015 10:56 AM To: Boyd, Elke Subject: Re: Clark Ln-Hinkson Creek trail IP meeting

[Quoted text hidden]

Tue, Feb 3, 2015 at 11:05 AM

[Quoted text hidden]

#### Tyler Wallace

Work - 573.441.5556

#### Boyd, Elke <Elke.Boyd@skw-inc.com> To: Tyler Wallace <trwallac@gocolumbiamo.com>

Tyler,

Thu, Feb 12, 2015 at 9:14 AM

I was able to make to the meeting after all, so there is no need to send the displays. However, I would like to add a couple of comments that I forgot to make yesterday. I am hoping you can add these to your file.

Uty of Columpia, MO Mail - Clark Ln-Hinkson Creek trail IP meeting

Comment 1: The preliminary plans show no bike trail. My first choice would be to have bike lanes on each side of Clark, but I understand that ROW is limited. If it comes between bike lanes and adding a buffer strip to the sidewalk, I would rather see the buffer strip for the sidewalk. Clark Lane is really the only east-west connection for bike/ped traffic in that area, unless you count Lambeth/White Gate Drive. Using this route means crossing Socket's property. Socket has the connection chained off, which makes this an even harder hill to climb. Taking Clark to Sylvan to White Gate would require bike lanes on Clark between Sylvan and Hinkson Creek, which would require crossing Clark, if traveling east. Most people may not choose this route due to large distance.

How about turning the sidewalk into a wider pedway – with buffer strip to the road, per CoMo design standards, wherever ROW width allows. In front of those lots, where width is limited the buffer could be narrowed and widened directly thereafter. Without bike lanes this route is an accident waiting to happen: high volume, low sight distance and high speeds and bikes in the travelling lanes. As a realistic choice, a true pedway is what I would like to see most.

Comment 2: I am very glad to see the crossing underneath the interstate. The current route is west of Hinkson to connect to East Boulevard. It will also connect the Home Depot area (and neighborhoods beyond) to East Blvd. It appears the route was chosen based on the assumption that one day the Conley Rd TIF will have supplied enough money to connect East Blvd to Conley, including the bridge over Hinkson. I don't expect this to happen any time soon. In the meantime, people are walking on the shoulder of the I-70 on/off ramp to get to/from Walmart from the Business Loop 70 area. People from the Home Depot area will continue to have to cross I-70 on the 63 Connector to get to Conley Rd and then walk in the very narrow grass strip next to Conley under Hwy 63. In addition, the current route requires lots of retaining walls very close to the creek. I am afraid the City will be stuck with a very high maintenance bill in the long run.

#### City of Columpia, IVIO IVIAII - Clark Ln-Hinkson Creek trail IP meeting

I would like to see the I-70 crossing moved east of Hinkson Creek. There is more room there to avoid the I-70 bridge supports, fewer retaining walls would be required, the trail would be further from the creek and thus require less maintenance. This route would connect the Home Depot area to Conley Road. It would almost be a wash for the Socket area residents. A bridge should be added to connect to East Boulevard plus a smaller bridge to cross the road ditch south of I-70. There would be some savings from fewer retaining walls and future maintenance. Perhaps the City can work with the State to apply whatever TIF funds have been collected to date to make the final connection between the Hinkson bridge and Conley – or at least pay for the bridge. Any remainder could be reallocated to improve bike/ped/bus facilities along Conley.

Thank you for the opportunity to comment.

Elke

From: Boyd, Elke Sent: Tuesday, February 03, 2015 11:09 AM To: 'Tyler Wallace' Subject: RE: Clark Ln-Hinkson Creek trail IP meeting

Thanks!

From: Tyler Wallace [mailto:trwallac@gocolumbiamo.com]
Sent: Tuesday, February 03, 2015 10:56 AM
To: Boyd, Elke
Subject: Re: Clark Ln-Hinkson Creek trail IP meeting

Elke,

As soon as the boards come in from the consultant and are approved, I will send all the information to you. Feel free to contact me with any other

4/5

questions you have.

On Tue, Feb 3, 2015 at 10:09 AM, Boyd, Elke <Elke.Boyd@skw-inc.com> wrote:

#### Tyler,

I am very much interested in the Clark Lane – Hinkson Creek Trail project, since I would use this route regularly. However, I will not be able to attend the IP meeting. Do you think you could email the displays to me so I can review the design concept and give my comments?

Much appreciated,

#### Elke

\_

#### Tyler Wallace

Work - 573.441.5556



#### **Clark Lane West**

1 message

**Mike Rowson** <tigerfans72@tranquility.net> To: trwallac@gocolumbiamo.com Tyler Wallace <trwallac@gocolumbiamo.com>

Thu, Feb 12, 2015 at 8:34 PM

# Public Comment Form

# *Clark Lane West And Hinkson Creek Trail Project*

We would appreciate hearing your thoughts about this project. You may make comments on this form and leave it with City staff at this meeting, or mail it within seven (7) days. Please write legibly, include your address, and sign your comment form. Thank you for your input!

Comments may also be faxed or forwarded via E-mail (573) 817-5048 <u>trwallac@gocolumbiamo.com</u>

Comments:	•••••••	r 11	1 2 1		an	
Very	exci.	ted	that	NE	Colu	mbia
will	be co	nnec	ted 1	y tre	ülst.	9
down	How (	Colum	- t-ca 10	1840	hens	Lola

https://mail.google.com/mail/ca/u/0/2ui=2&ik=fdf972737f&view=nt&search=inhox&th=14h80ch7ah1c76f8&siml=14h80ch7ah1c76f8

Iunder 0 DaSS Las Ĉ CID  $\sim$  $O_t$ <CLAR Signature: M uson Cì. Name E-mai NC MO 51 lc  $\alpha$ Mailing Address State City Zip