Introduced by		-
First Reading	Second Reading	
Ordinance No.	Council Bill No.	B 308-13

AN ORDINANCE

vacating a utility easement on Lot 17 and Lot 18 within Arbor Falls Plat No. 3, located on the south side of Euliss Drive and approximately 600 feet south of Pergola Drive; directing the City Clerk to have a copy of this ordinance recorded; and fixing the time when this ordinance shall become effective.

BE IT ORDAINED BY THE COUNCIL OF THE CITY OF COLUMBIA, MISSOURI, AS FOLLOWS:

SECTION 1. The City Council finds and determines that a certain utility easement on Lot 17 and Lot 18 within Arbor Falls Plat No. 3, located on the south side of Euliss Drive and approximately 600 feet south of Pergola Drive, more particularly described as follows:

A STRIP OF LAND LOCATED IN THE NORTHEAST QUARTER OF SECTION 22, TOWNSHIP 48 NORTH, RANGE 12 WEST, COLUMBIA, BOONE COUNTY, MISSOURI AND BEING PART OF LOTS 17 & 18 OF ARBOR FALLS, PLAT 3 RECORDED IN PLAT BOOK 47, PAGE 33 AND DESCRIBED BY THE QUIT CLAIM DEED RECORDED IN BOOK 4175, PAGE 103 AND BEING MORE PARTICULARLY DESCRIBED AS FOLLOWS:


COMMENCING AT THE NORTHWEST CORNER OF LOT 17 OF SAID ARBOR FALLS, PLAT 3 AND WITH THE NORTH LINE THEREOF, N 89°57'10"E, 48.10 FEET TO THE POINT OF BEGINNING:

THENCE FROM THE POINT OF BEGINNING, SAID STRIP BEING 16.00 FEET WIDE AND LYING 8.00 FEET ON BOTH SIDES OF THE FOLLOWING DESCRIBED CENTERLINE, THENCE LEAVING SAID NORTH LINE OF LOT 17, S 40°53'20"W, 90.96 FEET; THENCE S 87°05'25"W, 48.86 FEET TO THE WEST LINE OF SAID LOT 18 AND THE END OF THIS DESCRIBED CENTERLINE.

is in excess and surplus to the needs of the City and is hereby vacated.

SECTION 2. The City Clerk is hereby authorized and directed to cause a copy of this ordinance to be recorded in the office of the Recorder of Deeds of Boone County, Missouri.

SECTION passage.	ON 3. This ordin	ance shall be	in full force and ef	fect from and after its
PASSE	D this	_ day of		, 2013.
ATTEST:				
City Clerk			Mayor and Presid	ing Officer
APPROVED A	AS TO FORM:			
City Counselo	r			



Source: Community Development - Planning

Agenda Item No:

To: City Council

From: City Manager and Staff

Council Meeting Date: Oct 21, 2013

Re:

Arbor Falls, Plat No. 3 - easement vacation request (Case #13-190)

EXECUTIVE SUMMARY:

A request by GPD Arbor Falls, LLC to vacate a utility easement on Lots 17 & 18 of Arbor Falls Plat No. 3. The subject site is located on the south side of Euliss Drive, approximately 600 feet south of Pergola Drive. (Case # 13-190)

DISCUSSION:

The request is to vacate a utility easement that is not in use and is not needed.

A letter from the applicant's surveyor is attached, along with locator maps and a description of the easement to be vacated.

FISCAL IMPACT:

None.

VISION IMPACT:

http://www.gocolumbiamo.com/Council/Meetings/visionimpact.php

None.

SUGGESTED COUNCIL ACTIONS:

Approval of the requested easement vacation

FISCAL and VISION NOTES:								
City Fiscal Impact Enter all that apply		Program Impact		Mandates				
City's current net FY cost	\$0.00	New Program/ Agency?	No	Federal or State mandated?	No			
Amount of funds already appropriated	\$0.00	Duplicates/Epands an existing program?	No	Vision Implementation impact				
Amount of budget amendment needed	\$0.00	Fiscal Impact on any local political subdivision?	No	Enter all that apply: Refer to Web site				
Estimated 2 year net costs:		Resources Required		Vision Impact?	No			
One Time	\$0.00	Requires add'I FTE Personnel?	No	Primary Vision, Strategy and/or Goal Item #	N/A			
Operating/ Ongoing	\$0.00	Requires add'l facilities?	No	Secondary Vision, Strategy and/or Goal Item #	N/A			
		Requires add'l capital equipment?	No	Fiscal year implementation Task #	N/A			



2608 North Stadium Boulevard Columbia, Missouri 65202 (573) 447-0292

September 11, 2013

Tim Teddy, Director Development Services City of Columbia PO Box 6015 Columbia, MO 65205

Mr. Teddy,

I am writing you on behalf of our client GPD Arbor Falls, LLC., that you and your staff will process and review the attached request to vacate an easement crossing lots 17 and 18 of Arbor Falls, Plat No. 3, recorded in plat book 47, page 33. The parcel numbers are 17-504-00-03-086.00 & 17-504-00-03-085.00. There isn't any infrastructure built in this easement. This easement is no longer needed and will not be needed to accommodate utilities to these lots.

Thank you for your attention in this matter. If you have any questions or need anything further, please feel free to let me know. Hope all is well.

Sincerely,

Crockett Engineering Consultants, LLC

) Jul to

David T. Butcher, PLS





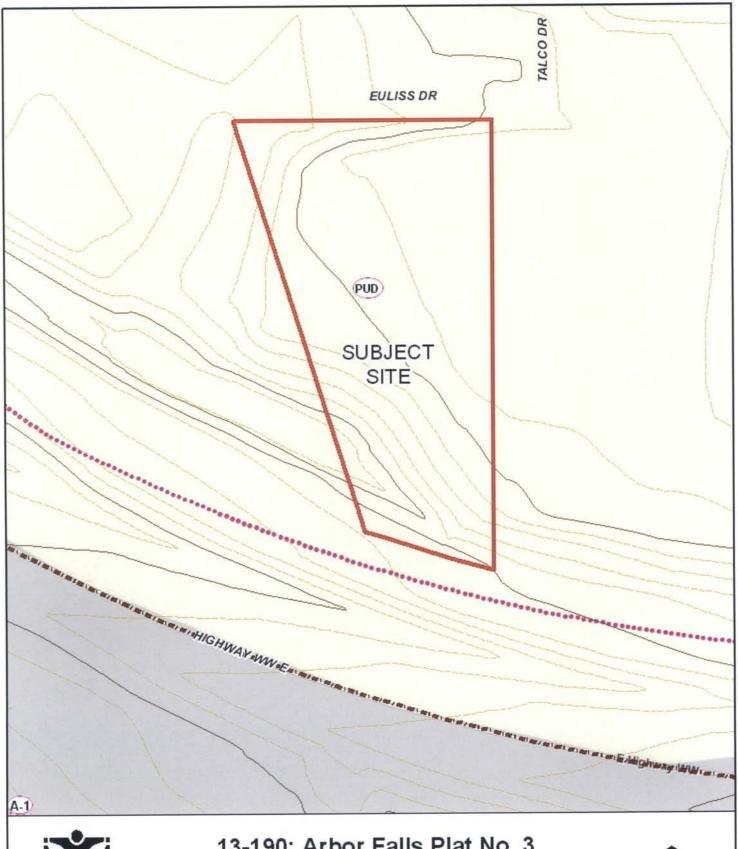
13-190: Arbor Falls Plat No. 3 Lots 17&18 Easement Vacation








Produced By the City of Columbia - Community Development Department





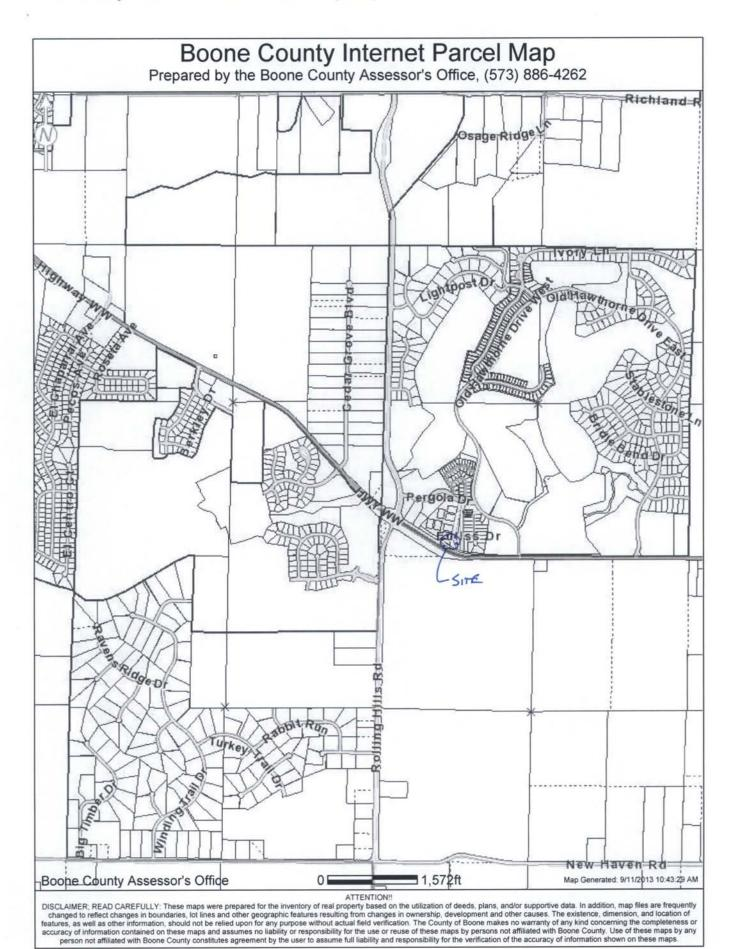
13-190: Arbor Falls Plat No. 3 Lots 17&18 Easement Vacation

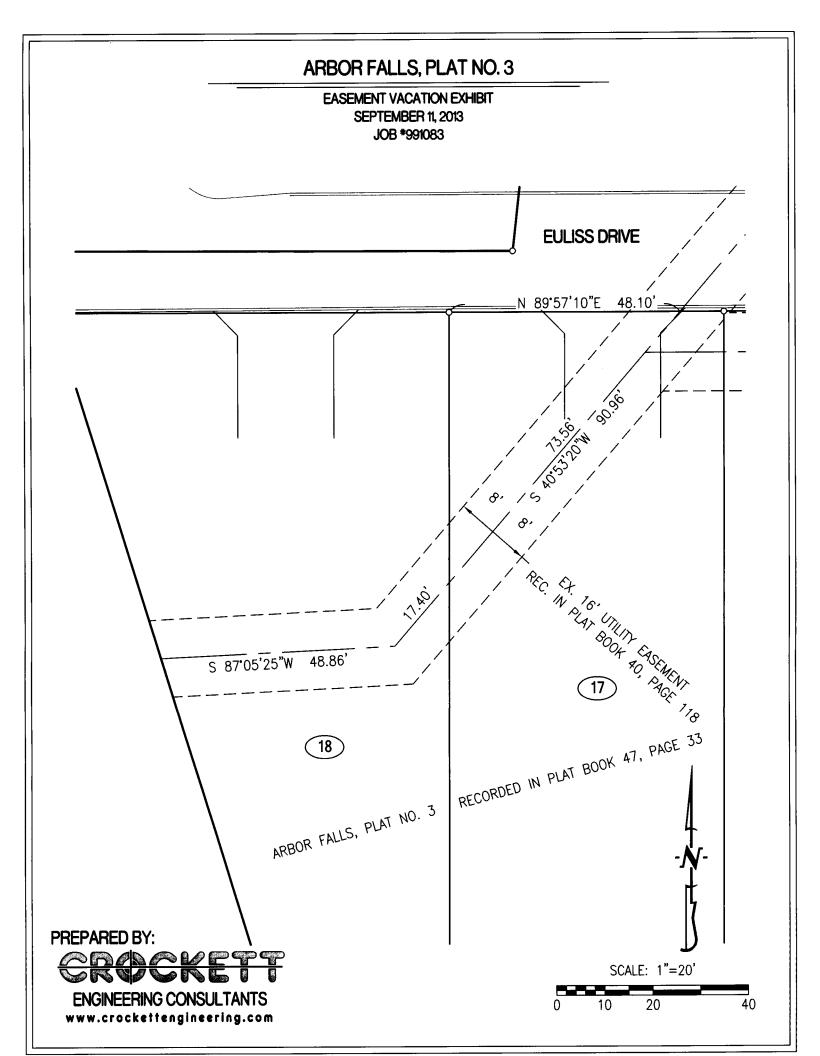
Parcel Data Source: Boone County Assessor





Produced By the City of Columbia - Community Development Department





DESCRIPTION FOR UTILITY EASEMENT VACATION, ARBOR FALLS, PLAT NO. 3 PETE GRATHWOHL JOB #991083

SEPTEMBER 9, 2013

A STRIP OF LAND LOCATED IN THE NORTHEAST QUARTER OF SECTION 22, TOWNSHIP 48 NORTH, RANGE 12 WEST, COLUMBIA, BOONE COUNTY, MISSOURI AND BEING PART OF LOTS 17 & 18 OF ARBOR FALLS, PLAT 3 RECORDED IN PLAT BOOK 47, PAGE 33 AND DESCRIBED BY THE QUIT CLAIM DEED RECORDED IN BOOK 4175, PAGE 103 AND BEING MORE PARTICULARLY DESCRIBED AS FOLLOWS:

COMMENCING AT THE NORTHWEST CORNER OF LOT 17 OF SAID ARBOR FALLS, PLAT 3 AND WITH THE NORTH LINE THEREOF, N 89°57'10"E, 48.10 FEET TO THE POINT OF BEGINNING:

THENCE FROM THE POINT OF BEGINNING, SAID STRIP BEING 16.00 FEET WIDE AND LYING 8.00 FEET ON BOTH SIDES OF THE FOLLOWING DESCRIBED CENTERLINE, THENCE LEAVING SAID NORTH LINE OF LOT 17, S 40°53'20"W, 90.96 FEET; THENCE S 87°05'25"W, 48.86 FEET TO THE WEST LINE OF SAID LOT 18 AND THE END OF THIS DESCRIBED CENTERLINE.

BUTCHEA

DAVID T. BUTCHER, PLS-2002014095

DATE