

#17-99: The Highlands Plat 8-C Right-of-Way & Easement Vacation

Ν

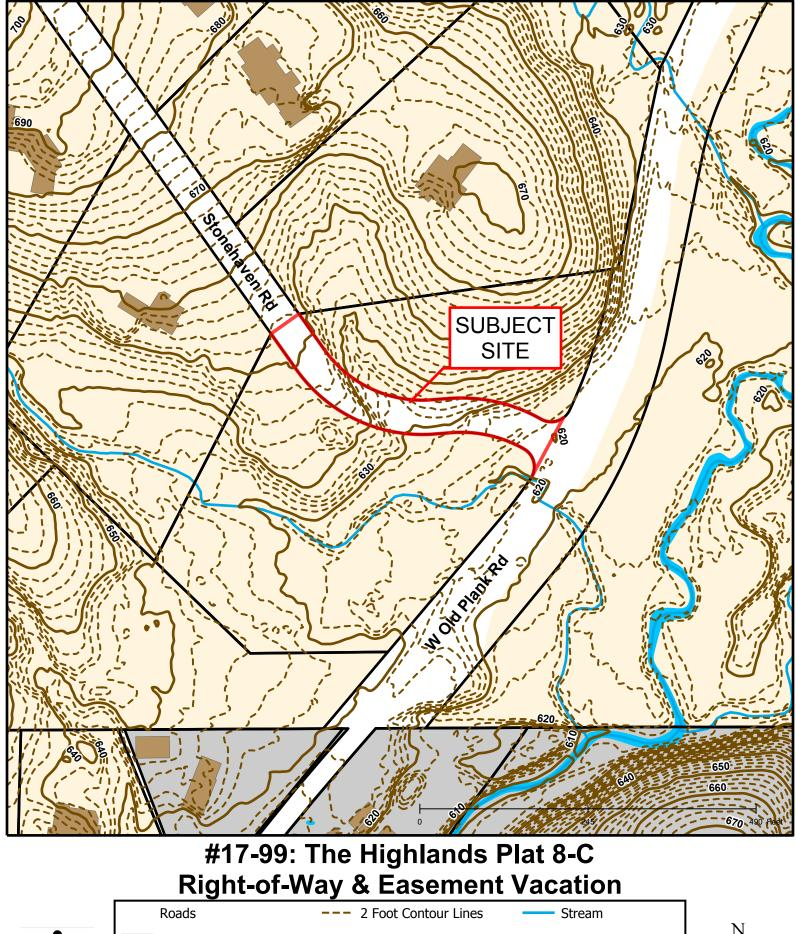
Scenic Route

100-Year Floodplain

Roads

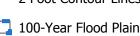
U-C Benton Stephens Urban Conservation District

Parcel Data Source: Boone County Assessor Created by The City of Columbia - Community Development Department Hillshade Data: Boone County GIS Office 2015 Imagery: Boone County Assessor's Office







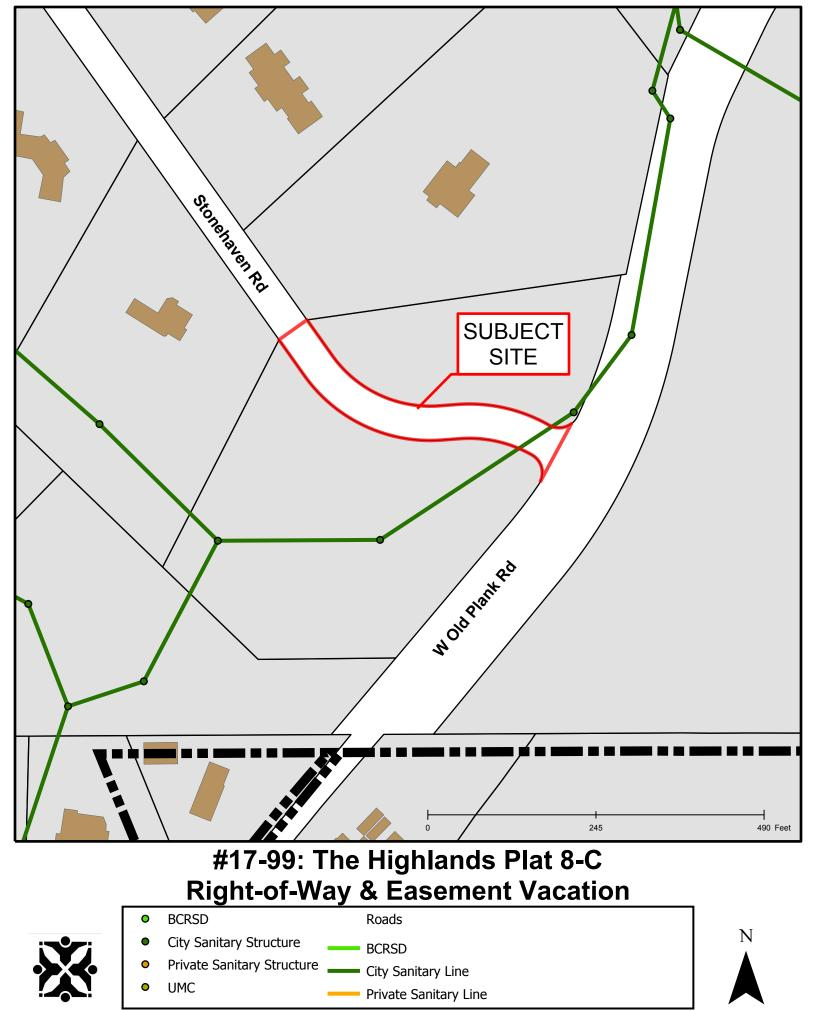


Parcels

Streams Bodies of Water



Parcel Data Source: Boone County Assessor Created by The City of Columbia - Community Development Department Hillshade Data: Boone County GIS Office 2015 Imagery: Boone County Assessor's Office



Parcel Data Source: Boone County Assessor Created by The City of Columbia - Community Development Department Hillshade Data: Boone County GIS Office 2015 Imagery: Boone County Assessor's Office